

This is a digital copy of a book that was preserved for generations on library shelves before it was carefully scanned by Google as part of a project to make the world's books discoverable online.

It has survived long enough for the copyright to expire and the book to enter the public domain. A public domain book is one that was never subject to copyright or whose legal copyright term has expired. Whether a book is in the public domain may vary country to country. Public domain books are our gateways to the past, representing a wealth of history, culture and knowledge that's often difficult to discover.

Marks, notations and other marginalia present in the original volume will appear in this file - a reminder of this book's long journey from the publisher to a library and finally to you.

Usage guidelines


Google is proud to partner with libraries to digitize public domain materials and make them widely accessible. Public domain books belong to the public and we are merely their custodians. Nevertheless, this work is expensive, so in order to keep providing this resource, we have taken steps to prevent abuse by commercial parties, including placing technical restrictions on automated querying.

We also ask that you:

- + *Make non-commercial use of the files* We designed Google Book Search for use by individuals, and we request that you use these files for personal, non-commercial purposes.
- + Refrain from automated querying Do not send automated queries of any sort to Google's system: If you are conducting research on machine translation, optical character recognition or other areas where access to a large amount of text is helpful, please contact us. We encourage the use of public domain materials for these purposes and may be able to help.
- + *Maintain attribution* The Google "watermark" you see on each file is essential for informing people about this project and helping them find additional materials through Google Book Search. Please do not remove it.
- + *Keep it legal* Whatever your use, remember that you are responsible for ensuring that what you are doing is legal. Do not assume that just because we believe a book is in the public domain for users in the United States, that the work is also in the public domain for users in other countries. Whether a book is still in copyright varies from country to country, and we can't offer guidance on whether any specific use of any specific book is allowed. Please do not assume that a book's appearance in Google Book Search means it can be used in any manner anywhere in the world. Copyright infringement liability can be quite severe.

About Google Book Search

Google's mission is to organize the world's information and to make it universally accessible and useful. Google Book Search helps readers discover the world's books while helping authors and publishers reach new audiences. You can search through the full text of this book on the web at http://books.google.com/



HARVARD UNIVERSITY



FRANCES LOEB LIBRARY
GRADUATE SCHOOL OF DESIGN



			i

MAPS

OF THE

DISTRICT OF COLUMBIA

AND

CITY OF WASHINGTON,

AND

PLATS

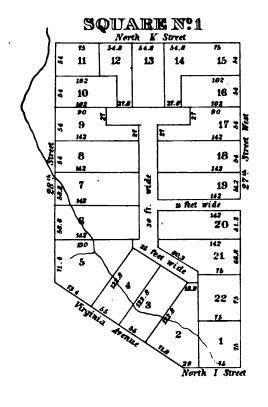
OF THE

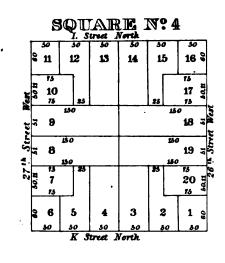
SQUARES AND LOTS OF THE CITY OF WASHINGTON.

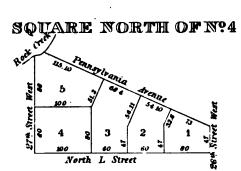
Printed by order of the House of Representatives of the United States.

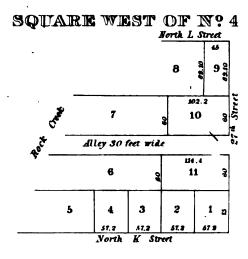
Ä® WASHINGTON: PRINTED BY A. BOYD HAMILTON. 1852. 8140

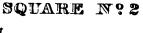
#NAC 2,82 luash 1850

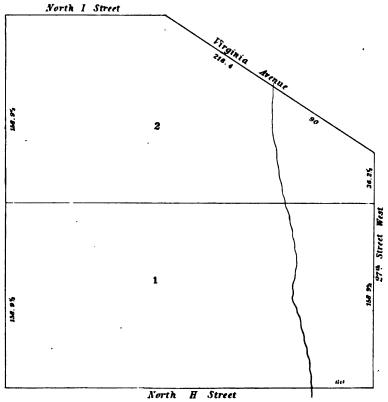




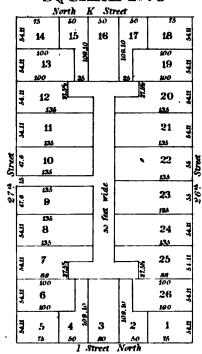


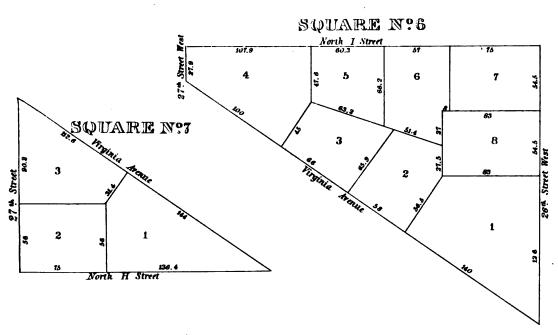


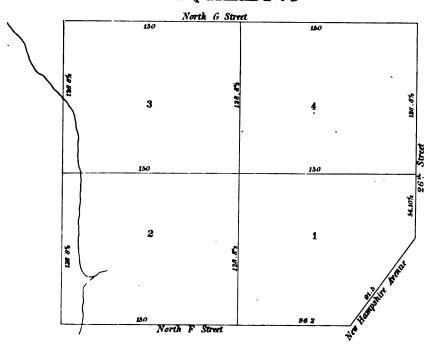






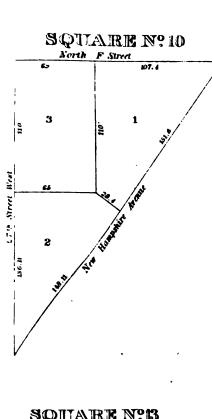


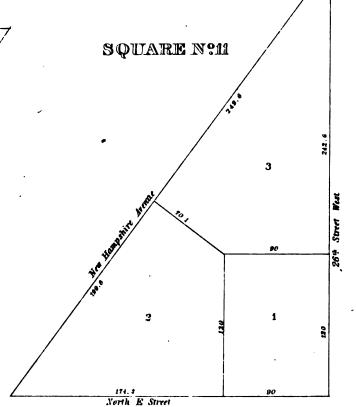


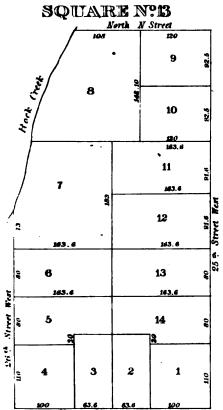


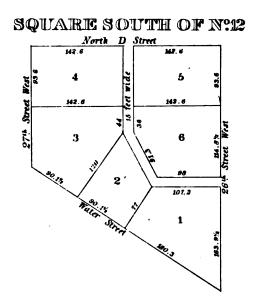
						•		
•								
		•						•
							•	
				•				
				,		,		
÷								
	•							
					•			
				_				
				•				
								•
			•					
	,							•
			•					
		·						
								•
			•					
								•
								•
								į
					•		•	
								•
			•					

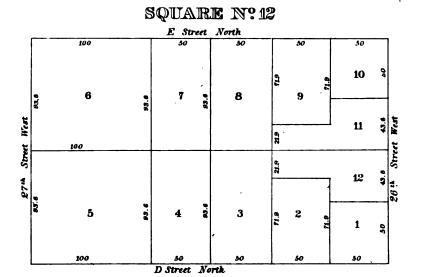




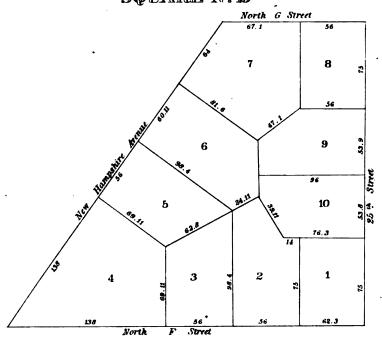


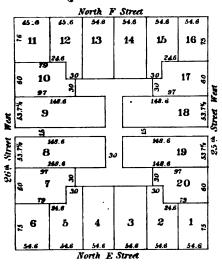


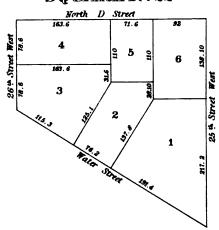




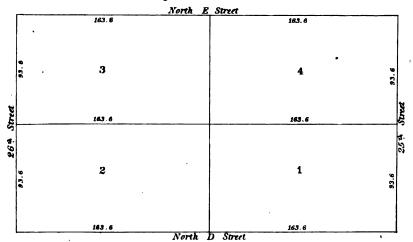
.





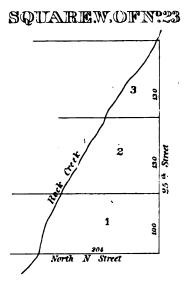


SQUARE Nº21

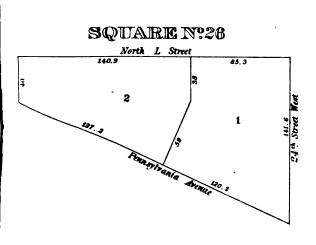


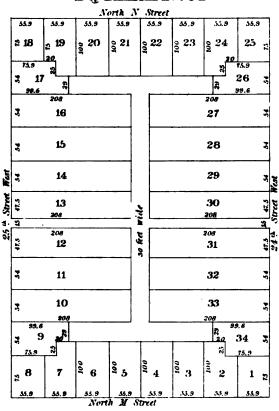
				•			
					•		
		•	•			•	
		•					
			,	•			
			-				
			-	•			
•							
						•	
				•			
						-	
•							
•							
		•	·				
			·				
						,	
	•						
		•	•				
				•			
			1				
				•			
			•				
			-				•
				•			

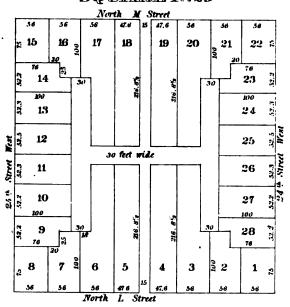
8 9 10 9 11 9 12 12 9 14 3 2 1 14 3 2 1 15 12 9 16 3 30 North H Street



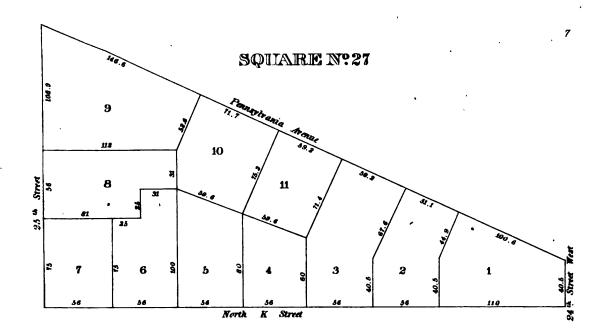
SQUARE Nº24

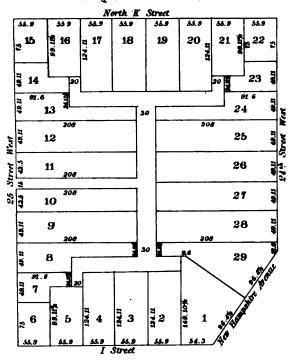




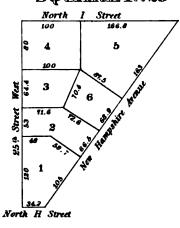




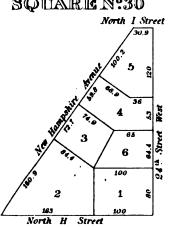




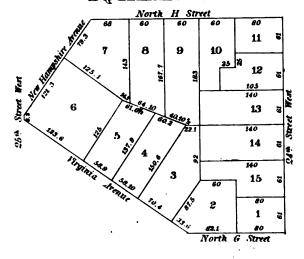
SQUARE Nº29



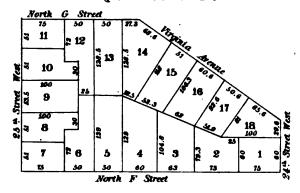




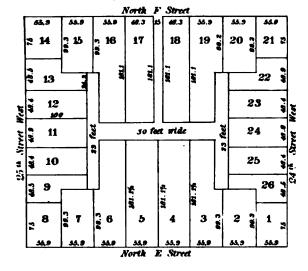
SQUARE N.31





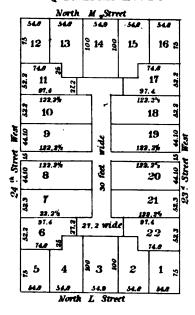


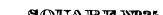
SQUARE N:33

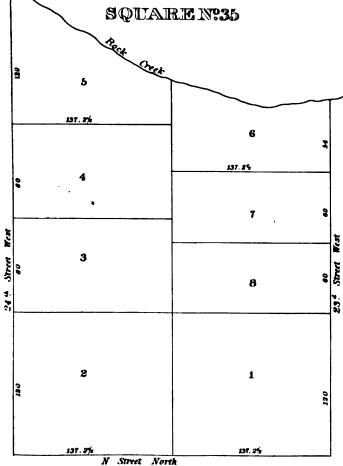


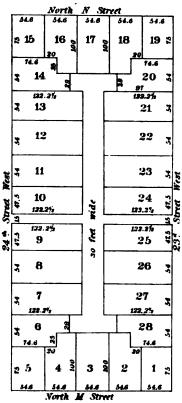
SQUARE Nº37

8









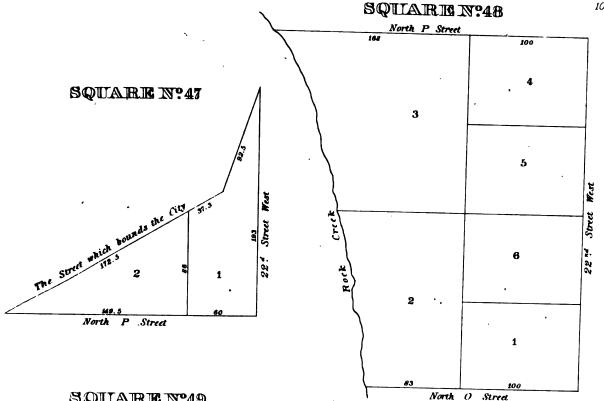


SQUARE Nº39 SQUARE Nº38 5 93.2 24 th Street West 24 th Street West 3 Pennsylvania SQUARE Nº40 SQUARE Nº41 7 10 109.6 ¥ 7 7 Street West Stir Street 25 Street North H Street SQUARE Nº42 SQUAREN:43 10 11 12 13 8 North F Street 7 1.1 3 SQUARE Nº44 mide 11.11 Street Dy ce Street 10 6 15 13 West 50 th 5 16 122.24 122.25 122.25 123.25 124 134 134 134 134 , 5 fed 2 1 North G Street

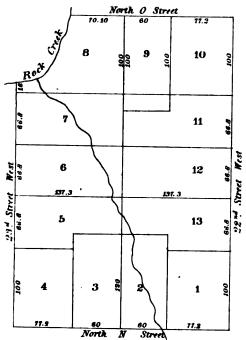
North E Street

		·		
	· .			
			•	
•				•
-				
		·		
,				`

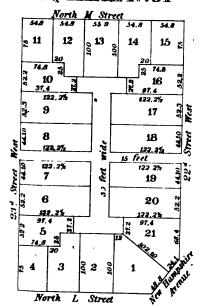




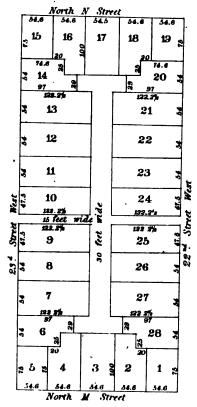
SQUARKN:49

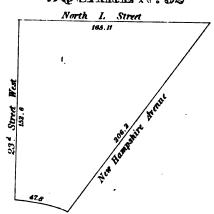


SQUARE Nº51

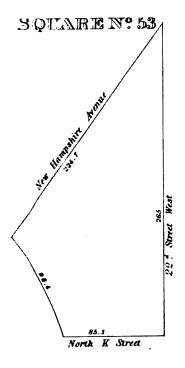


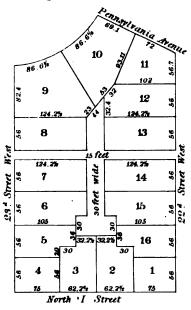
SQUAREN:50



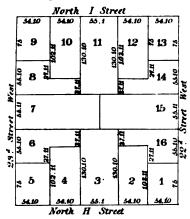


	•			
	•		•	
	•			
	•			
•				
				•
		•		
		•		
	•			
	·			
		-		
			•	
	,			
				•
			·	
			•	

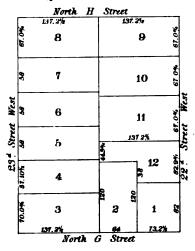




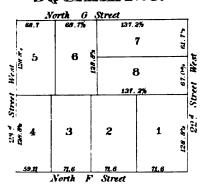
SQUARE Nº55



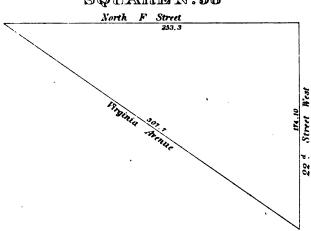
SQUARE Nº56



SQUARE Nº57

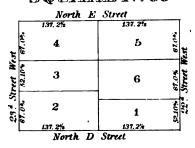




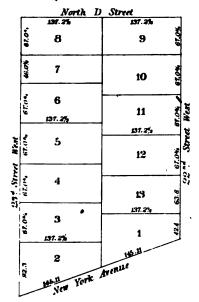




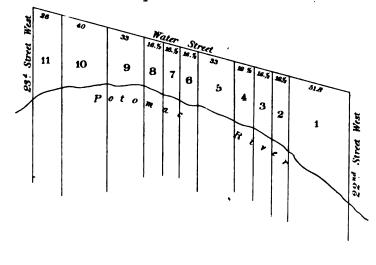




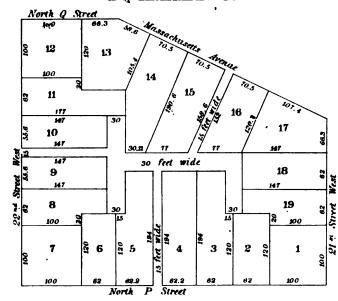
	l		•		
			•	٠.	
				,	
		·		•	
		,			
•					
,					
	•	-			
		,			
	•				
•					
					,
		,			
•			-	•	
	•				
	1				
	•	•			•
				,	



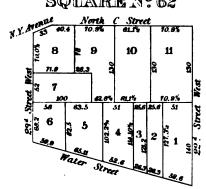
SQUARE Nº63

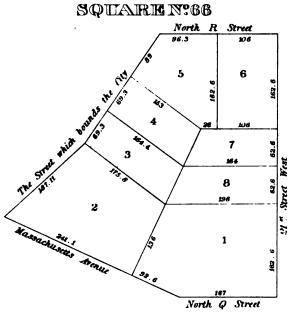


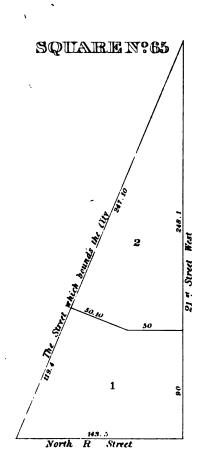
SQUARE Nº67



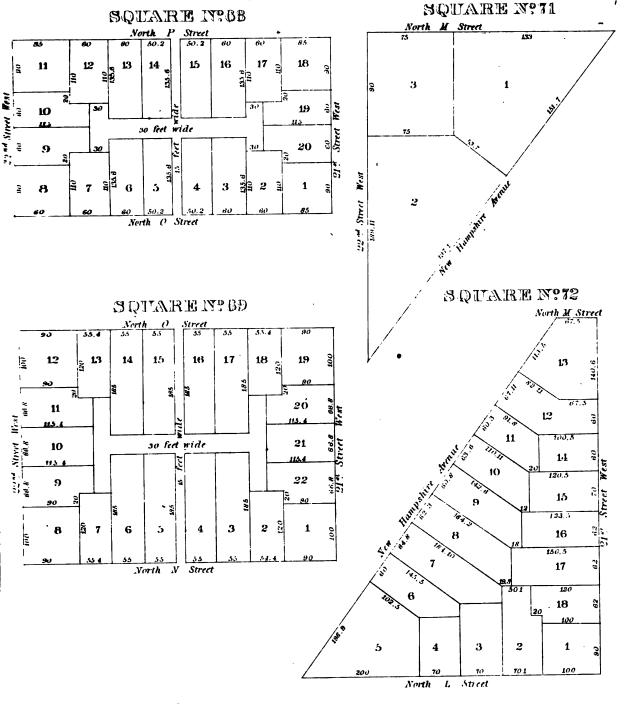
SQUARE 79:62

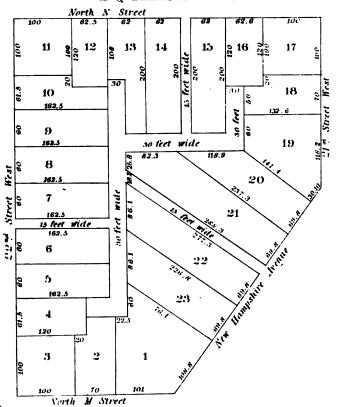




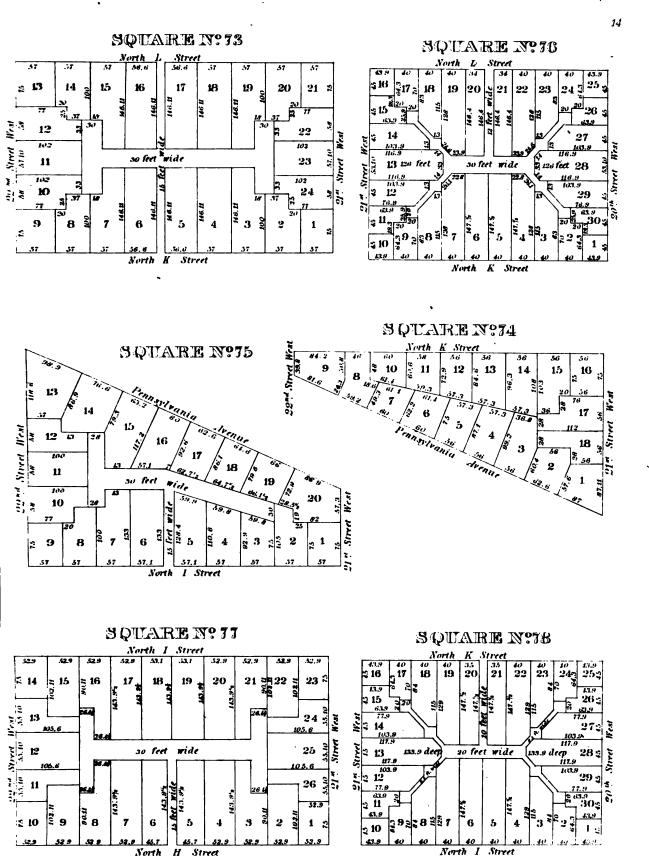


		(
		•		
	•			
•				
	,			
•				
,				
,				
•				
•				
,				
		•		
			•	
•				
•				

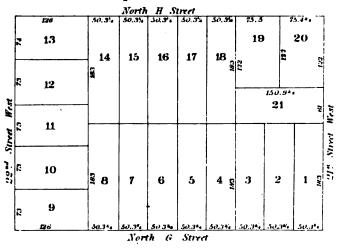





			-	
	•	·		
•				
•				
			,	
				,
		,		

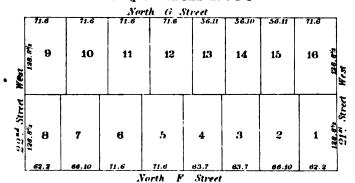




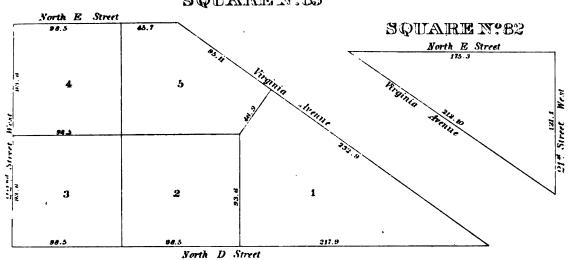




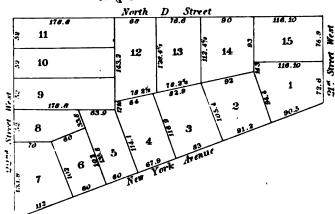
SQUARE N'80



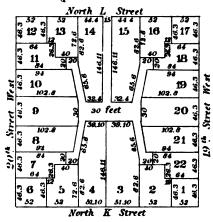
SQUARE Nº83



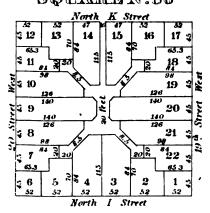
SQUARE Nº84

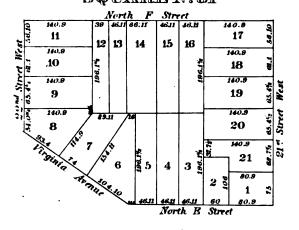


SQUARENº85

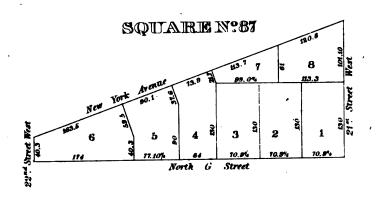


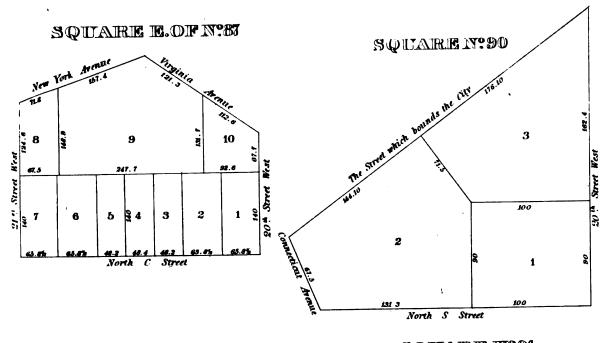
SQUARE Nº88

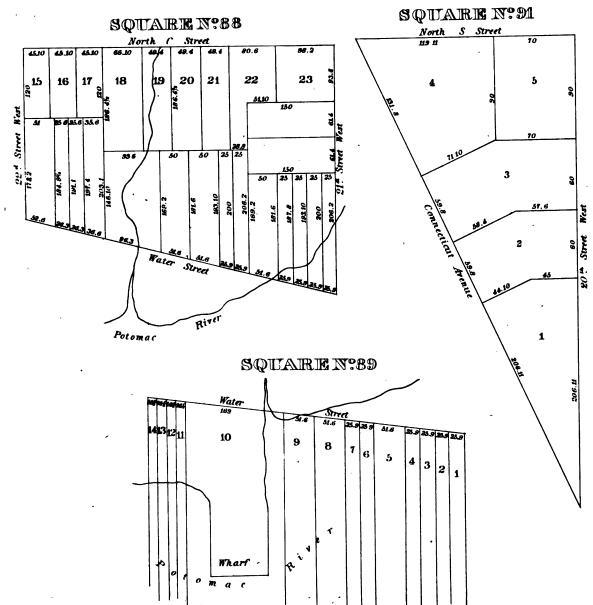




· · • • .

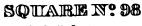


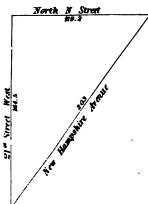




•



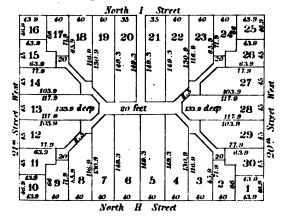


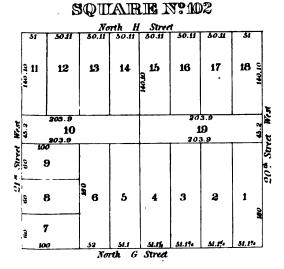


SQUARK N.OF N.99



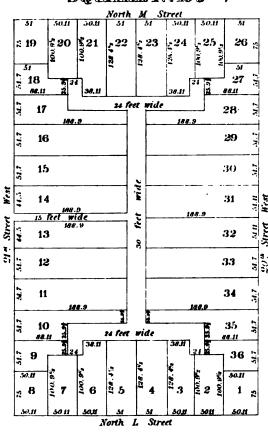
SQUARE Nº101





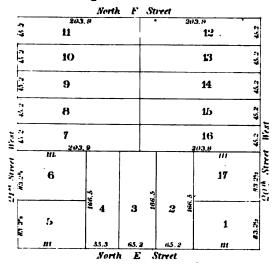
8 9 11 Street West

SQUARE Nº100

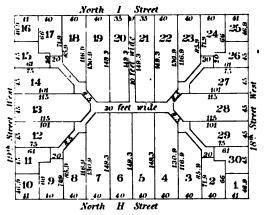


ĺ	80.9		60.9	11.6	71.6	71.6	71.6	
11636		7	. 8	9	ş 10	11	12	128.8%
	138 82	6	5	4	\$ 3	2	1	128.8%
	71	.6	71.6	60.9	60.9	71.6	TLB	

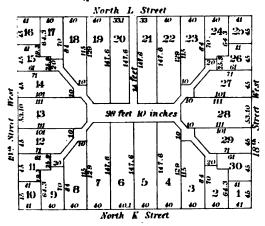




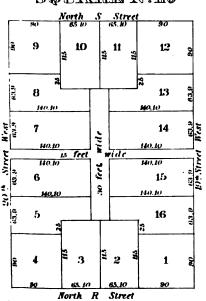
SQUARE Nº105



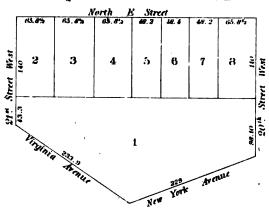
SQUARE Nº107

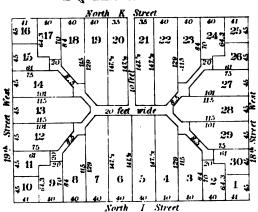


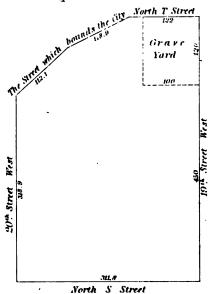
SQUARE Nº110

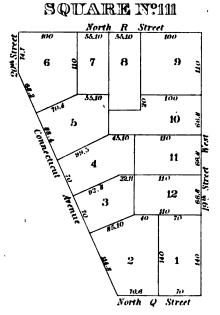


SQUARE S.OF Nº104

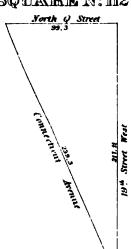




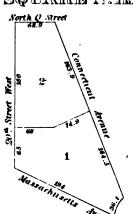




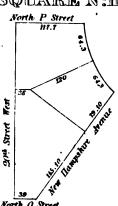
	,				
	•	•			
		,			
•					
	`	,		•	
	•	,			
,					
				•	
•					
	•				•
		•		•	
				,	
·					
				•	
				•	
•			•		
			٠		
				•	
					•
·					
			•		
				`	



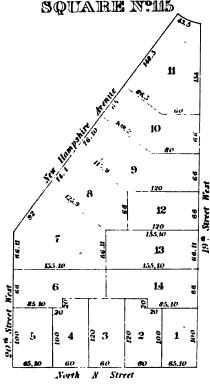
SQUARE 199113



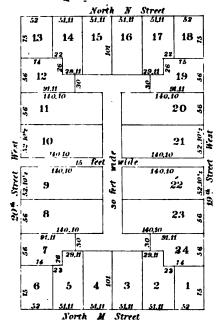
SQUARE Nº114



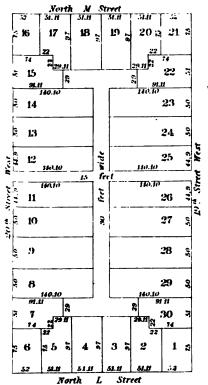
SQUARE Nº115

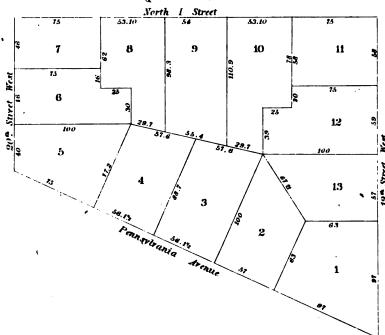


SQUARE Nº116

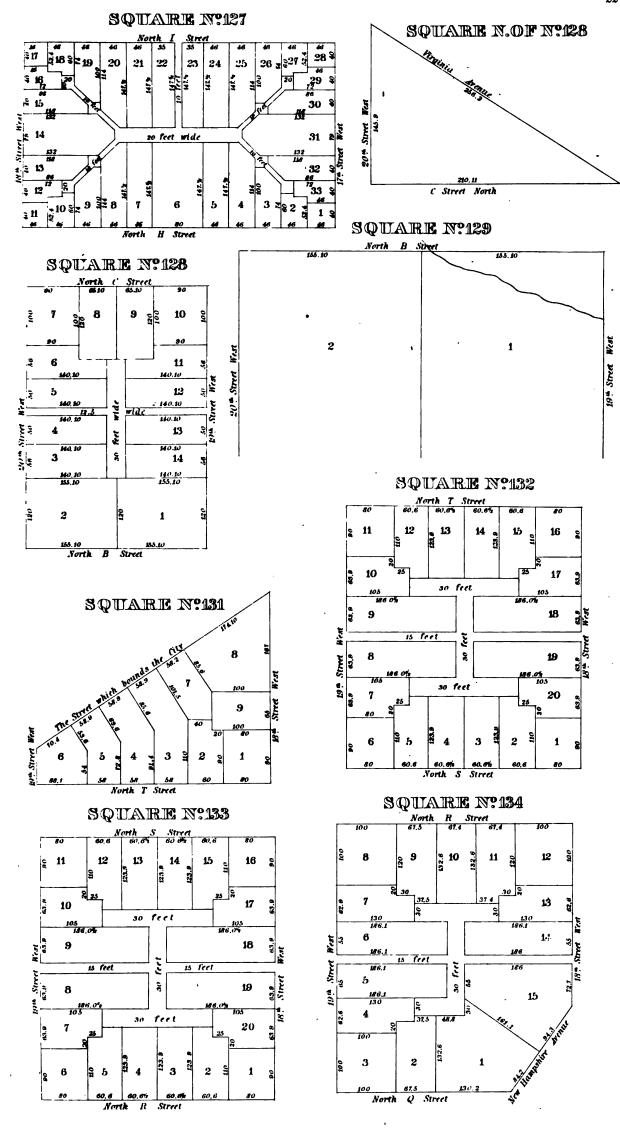


SQUARE Nº117





	•						
					•		-
			,		-		
							•
				•			
					ı		•
•							•
					,		
		·					
				•			
,							
		•					
						、	•
							•
					•		



	•					
				•		
				,		
	•			·		
•						
			•,	·		
	·				•	
				•		
•						
•						
•						
			•			
	·					
-						
,						
•						
•						
					•	

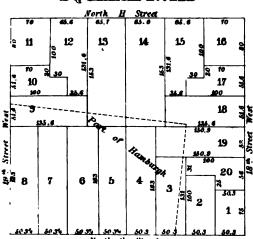
North N

Street

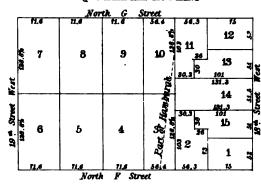
23

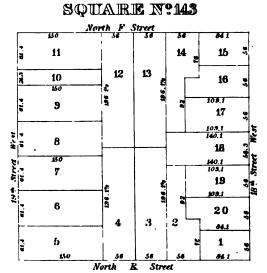
2

			•	
`				
	·			
,	,		•	
		,		
,				
	•			
	,			
				•
	•			
		•		
	` ,			
•				
	-	•		
			•	
			•	
		•		
•				

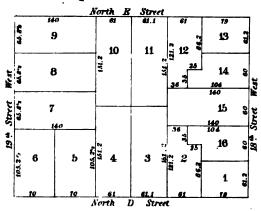


SQUARE Nº142

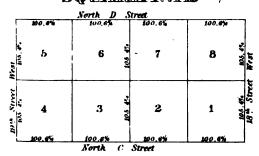


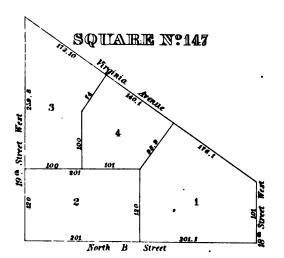


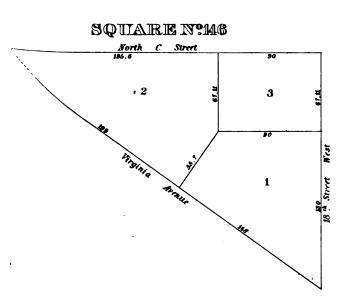
SQUARE Nº144

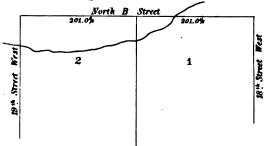


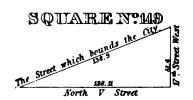
SQUARE Nº145



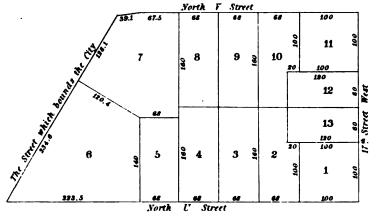


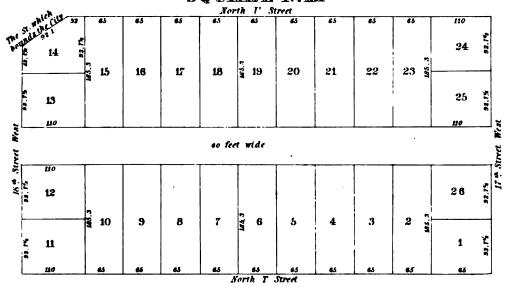


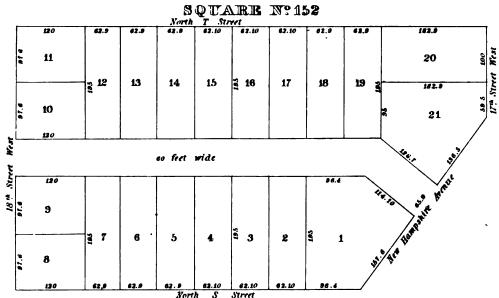




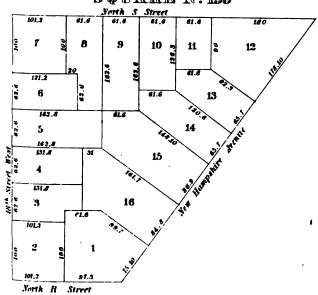
	,	·				
				•	,	
				•		•
					•	
,		·				
	• .					
			,			
					•	
	,					
		•				,
		•			•	
						•



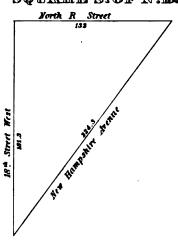




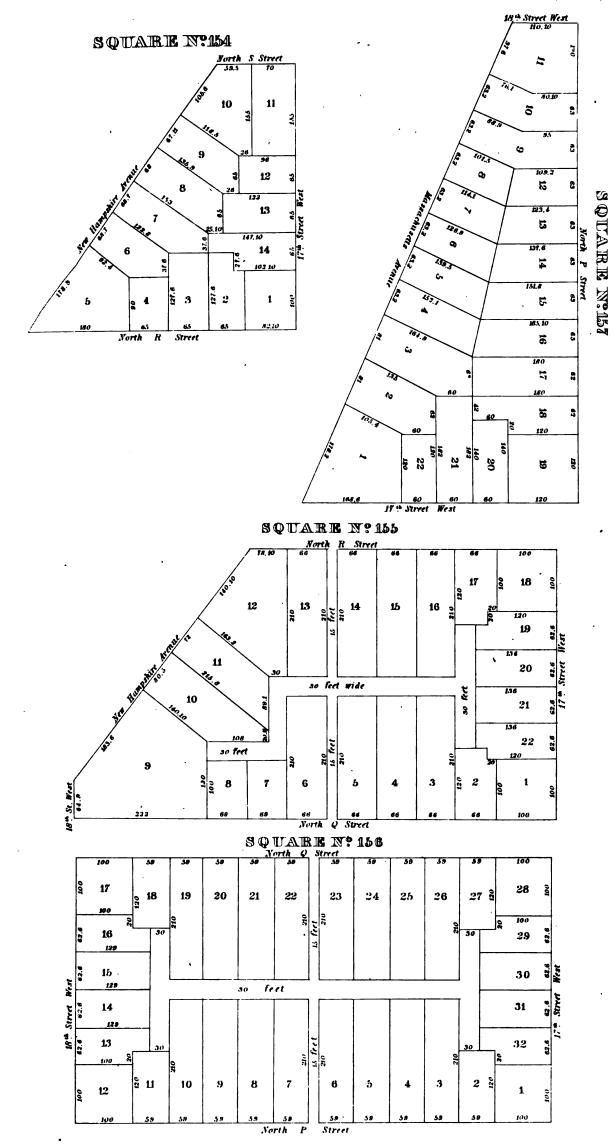
SQUARE Nº153



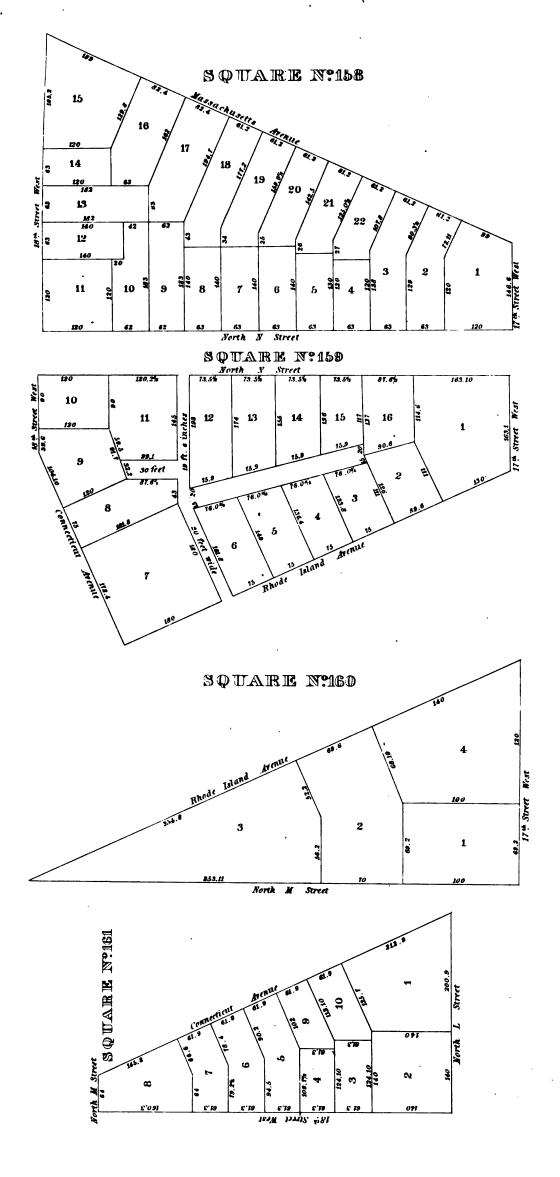
SQUARE S.OF Nº153



				•	
	·	•	_		
			•	•	
	•				
			•		
,				•	
					•
·					
•					
•		•	•		
	•			,	
,					
				•	
·					
•					
				,	
	·				
•				•	
·					
	•		•		
	•				
				•	

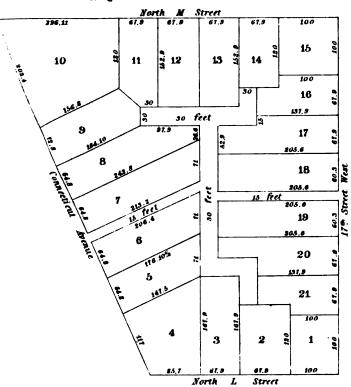


,						
				,	,	
		•				
•						
•					•	
,						
			•			
	,					
,						
					·	
						1

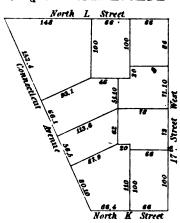




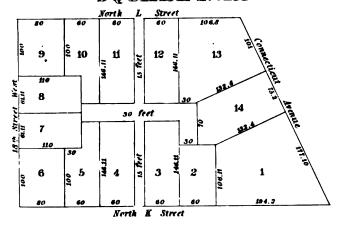
SQUARE N.162



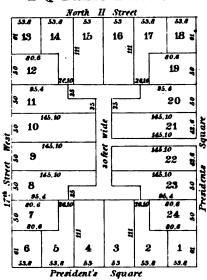
SQUARE Nº164



SQUARE Nº163



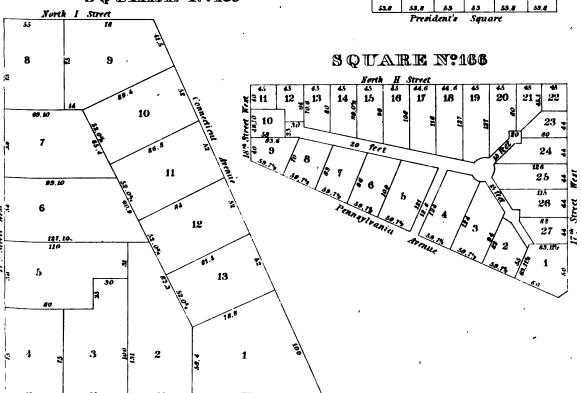
SQUARE Nº167



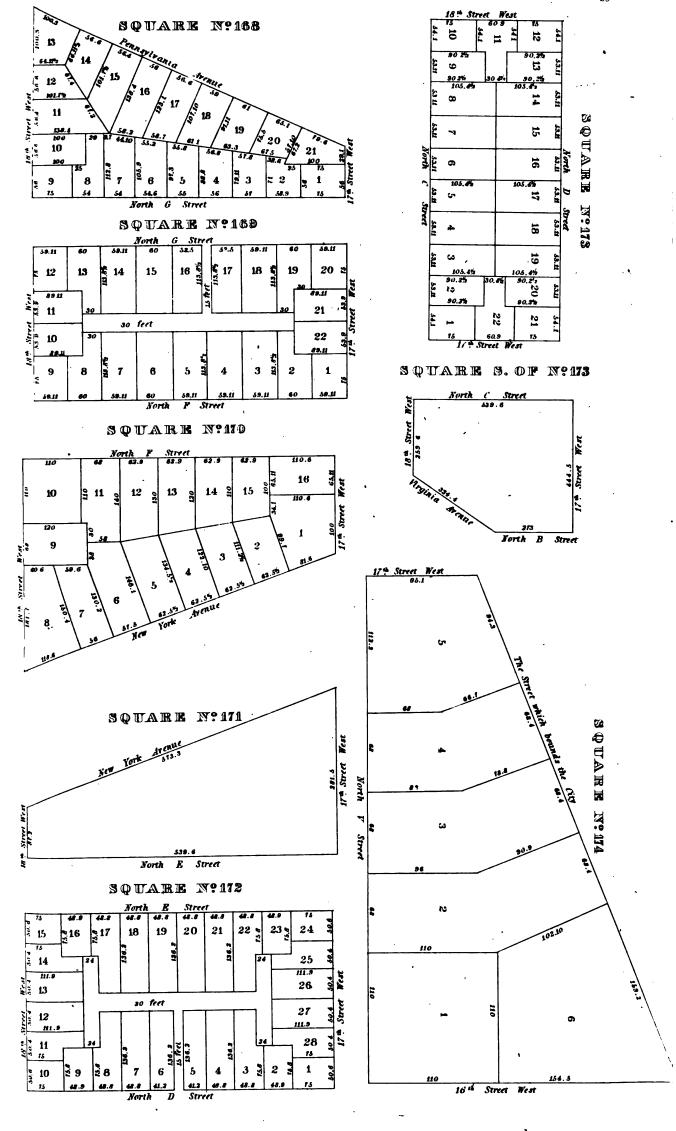
SQUARE Nº165

North H

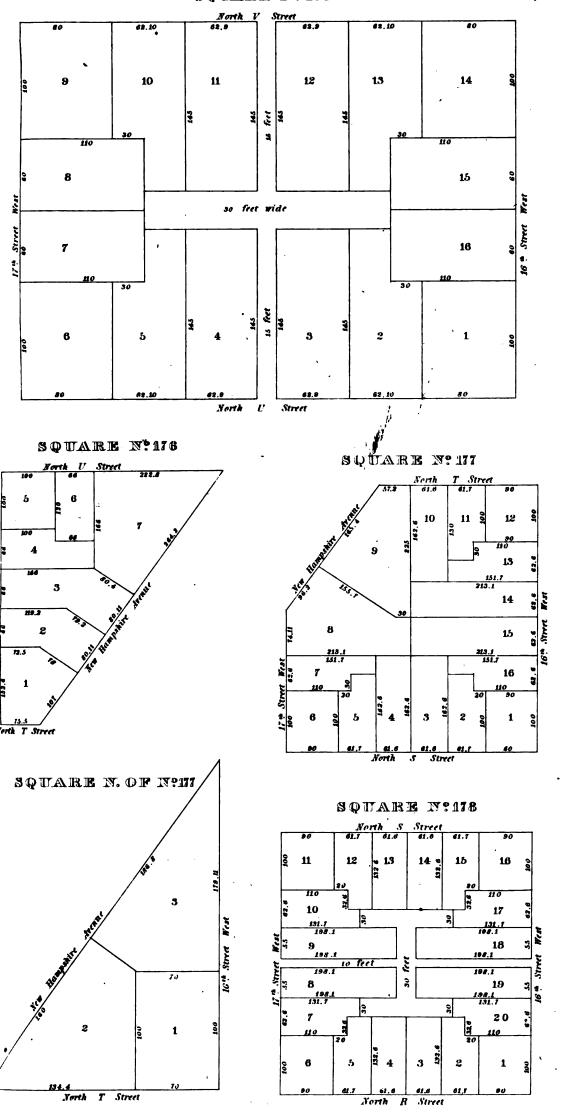
Street



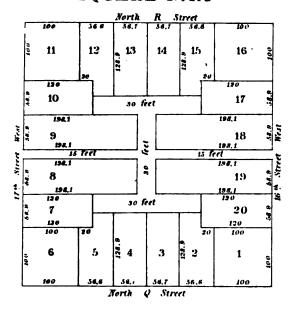
						•	
		•					
	,		•				
						•	
	•						
1	•	·					
•			•				
				•			
			•				
	•	-					
					•		
			•				
•							
							٠
			•				
	•						
			`				
	•		,				
•							
•							
							•
							•
	•						
•							
			•			-	
			•		•		
					•		
				•			

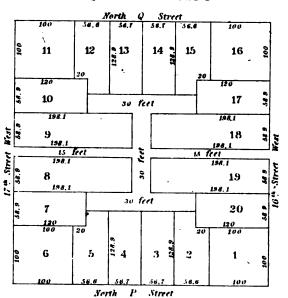


	•			
		·		
•				
			,	
		•		•



				·	
			,	•	
		•	•		
	·				
•					\$

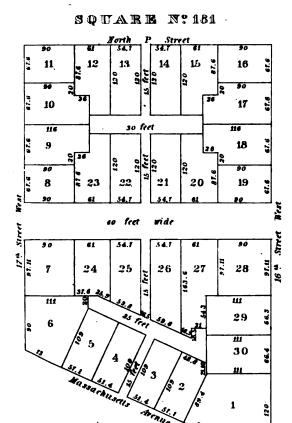


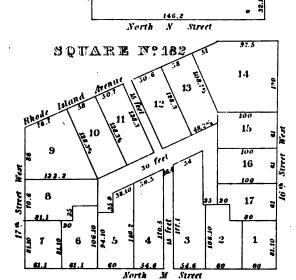


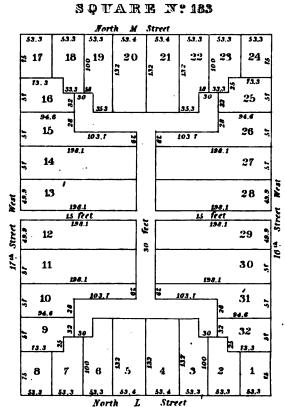
QUUARE 3. DF M. 181

Musachusais

Street

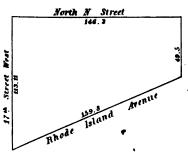






North

SQUARE M. OF MIRE

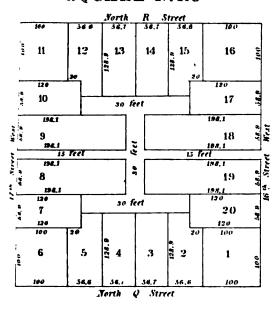


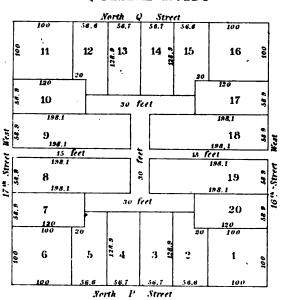
•

••

.

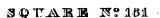
		•					
•					•		
			•				
,							
`	•						
				•			
					•		
					•		
•						•	
						•	
	-						
							1
			•				
			•				
						·	

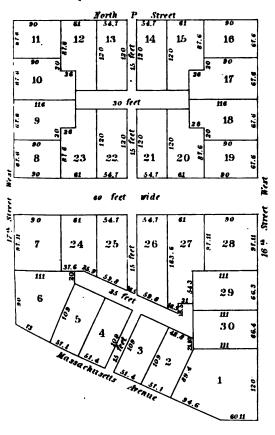


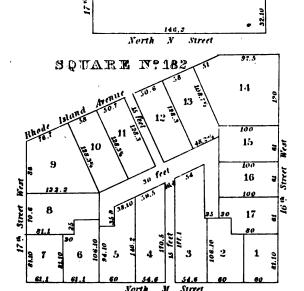


SQUARE S. OF MY 181

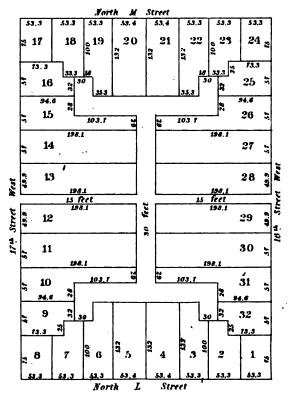
Musachusetts Prante



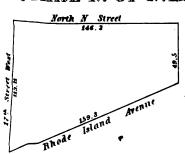




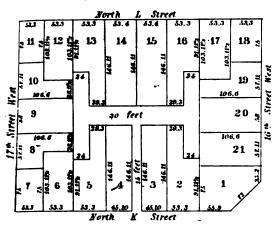
SQUARE Nº 183

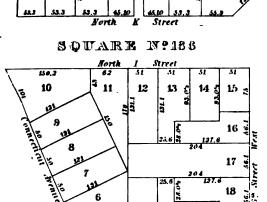


SQUARE M. OF MIRE



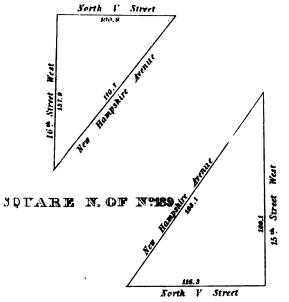




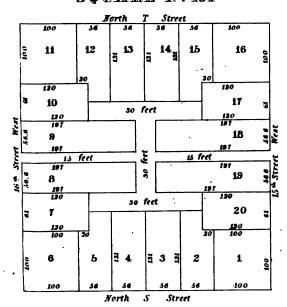


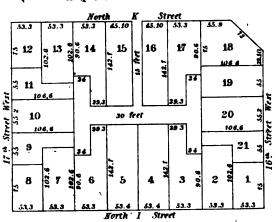
2

SQUARE S. OF Nº 188

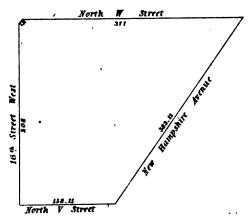


SQUARE Nº 191

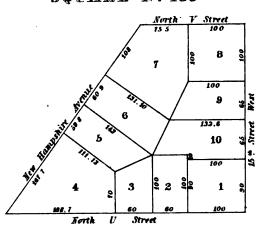




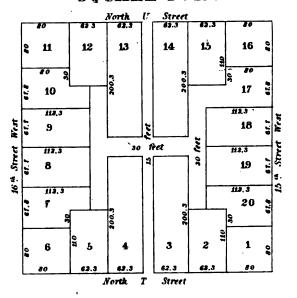
SQUARE Nº 188



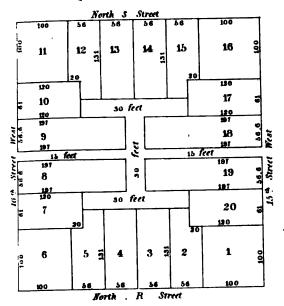
SQUARE M: 189



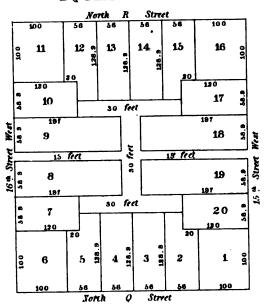
SQUARE Nº 190



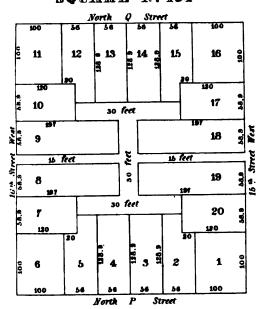
. •

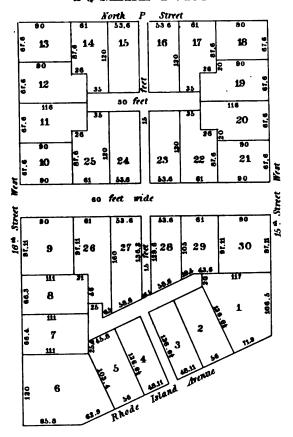


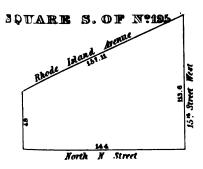
SQUARK Nº193




SQUARE Nº 194

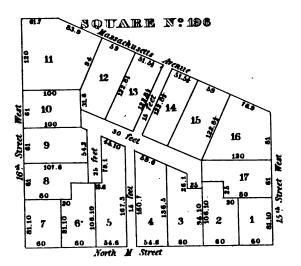








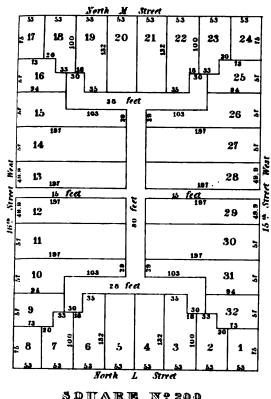




		•		•
1				
	•			
	•			
	•			
				•
	•		•	
				,
	. ,	4		
			1	
,				
				•
		•		
		r		
•				
				•
				•
	٠			
	•			
			•	
•				
	v			
•				
			•	
	·			
	•			
		•	•	

1

SQUARE Nº198



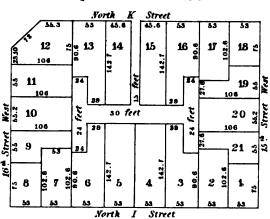
SQUARE Nº 199

Street

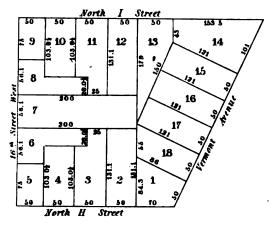
so feet

fra

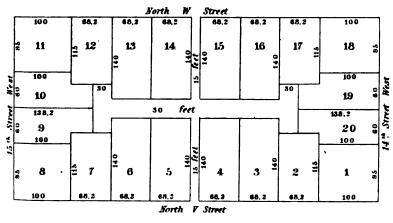
16 " Street

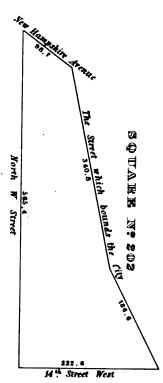




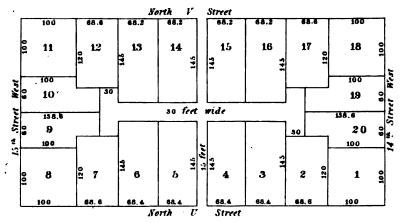


SQUARE Nº 203



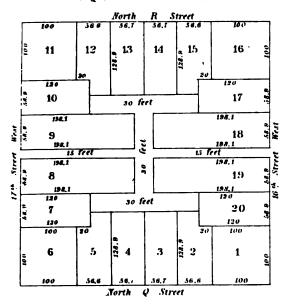


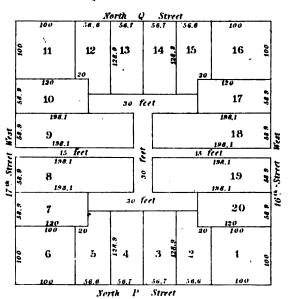
SQUARE N:204



			•		
				•	
		•		•	•
•					
•					
•			_		
		•	•		
•					
				•	
•					
				•	
		. •			
		•			
	•			i	
		•	•		
· ·					
	·				
•					
	•				
•					I
		•			
		•			
•					

SQUARE M.180

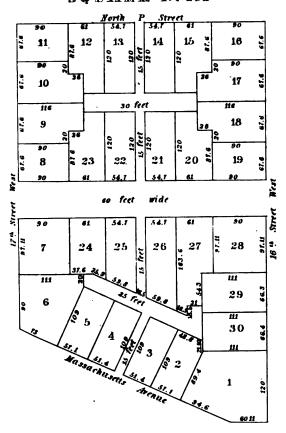


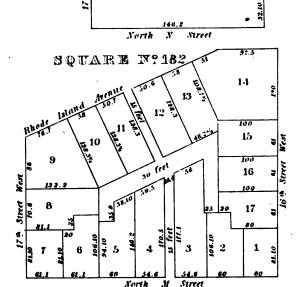


SQUARE S. DF Nº 181

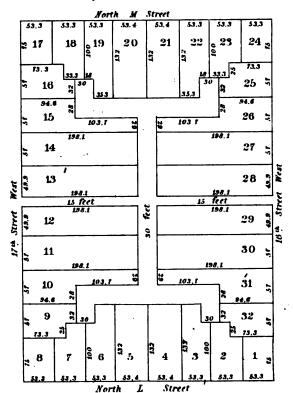
Musachusetts france

SQUARE Nº 181

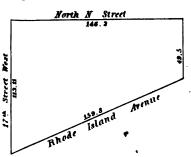




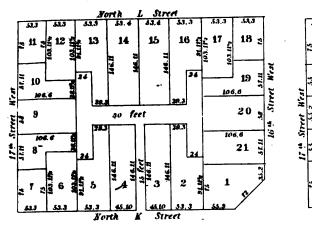
SQUARE Nº 183

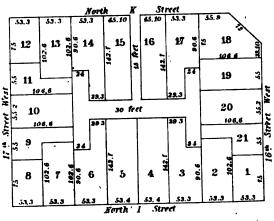


SQUARE N. OF Nº182

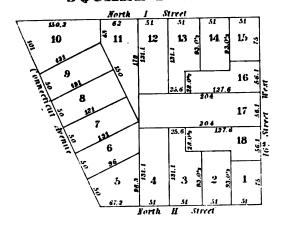


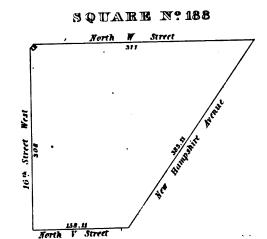
•



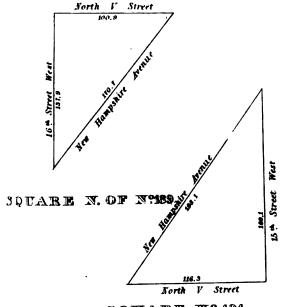


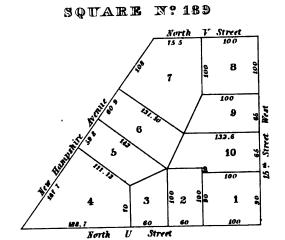




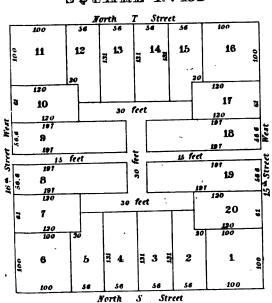


SQUARE S.OF Nº188

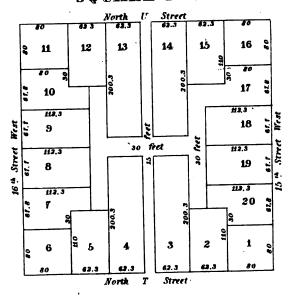




SQUARE Nº 191

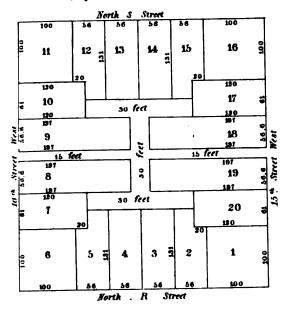




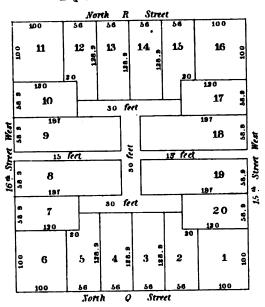


•		
		•
ı	,	
	•	
•		
•		
,		
	•	
	•	
	,	
,		
•		
	•	

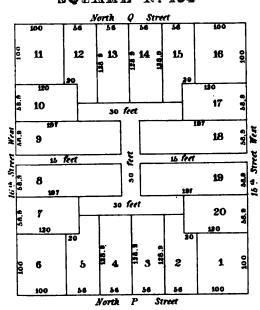
SQUARE Nº 182

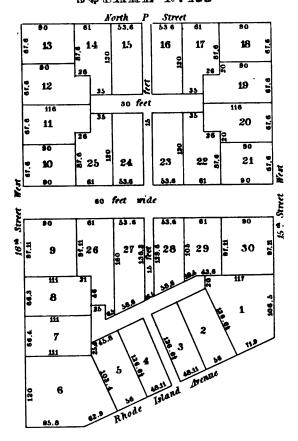


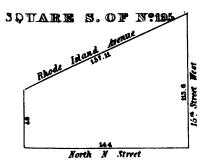
SQUARE Nº 193



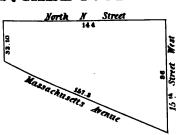
SQUARE Nº 194

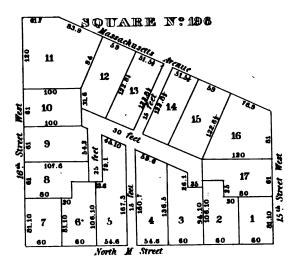




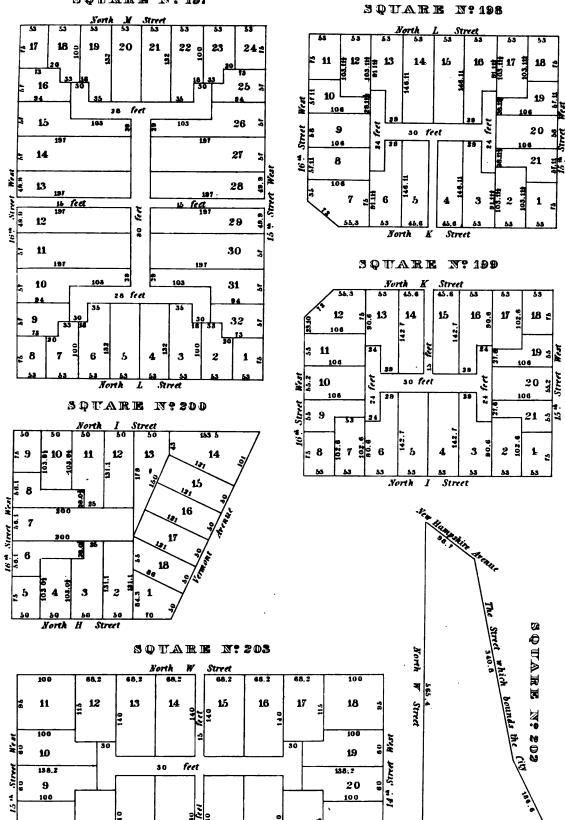








		•		•
•	•			
	•			
	•			
				•
			•	
				•
			1	
			,	
		•		
		•		
•				
•		•	•	
	•			
				•
	,			
			•	
		•		
			•	

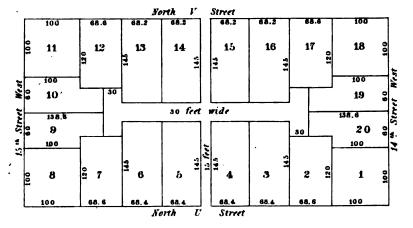


SQUARE Nº 204

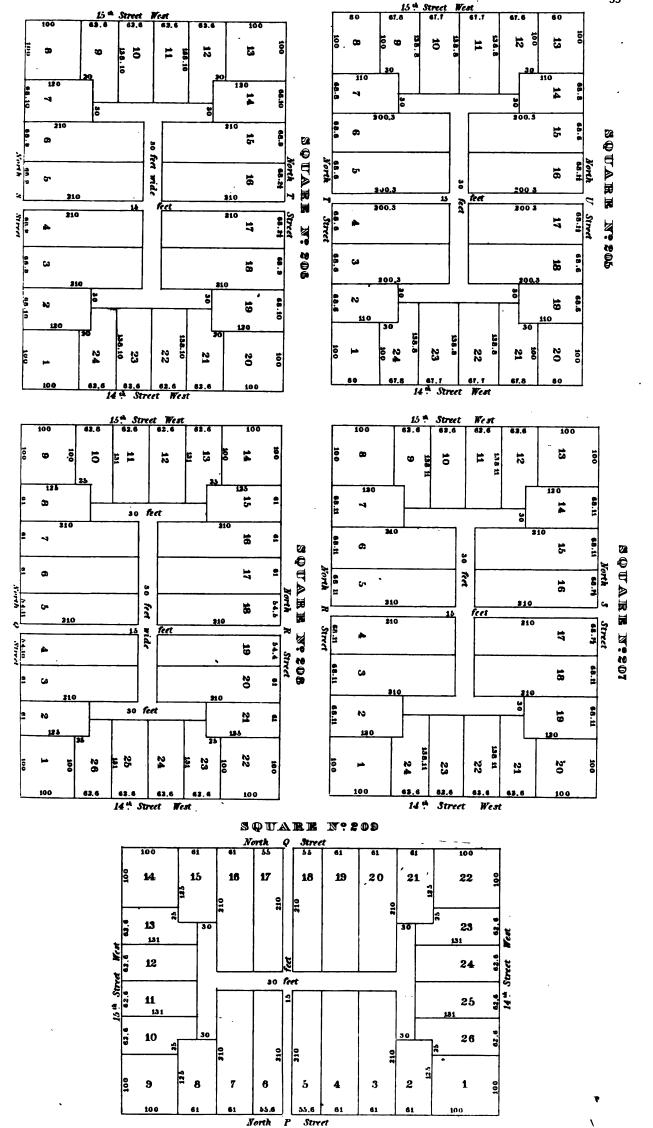
14 th Street West

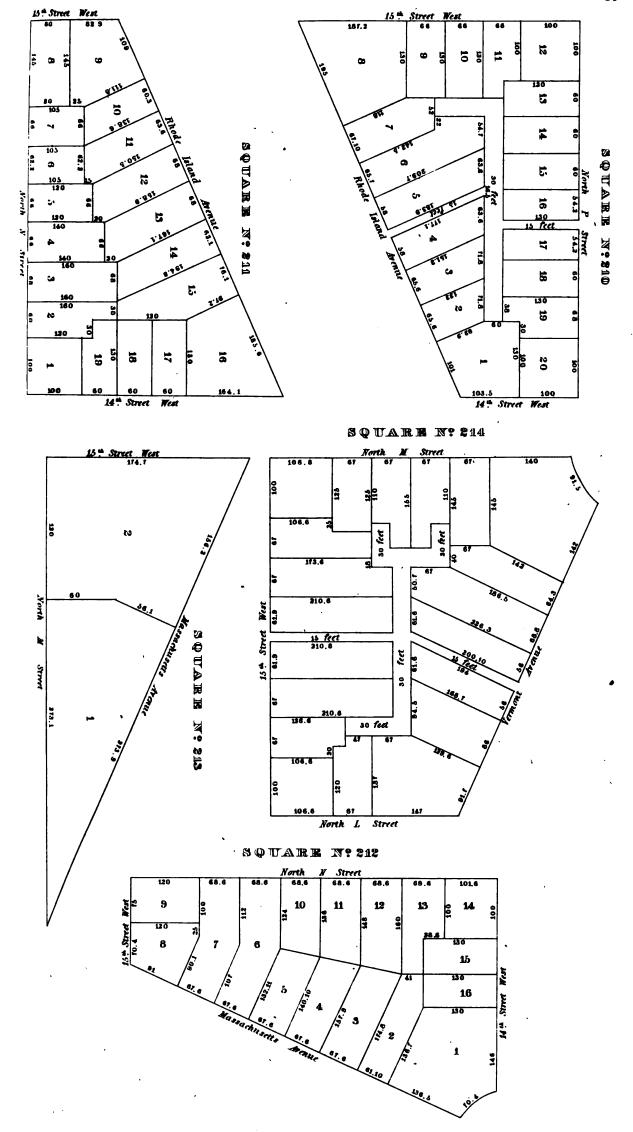
в

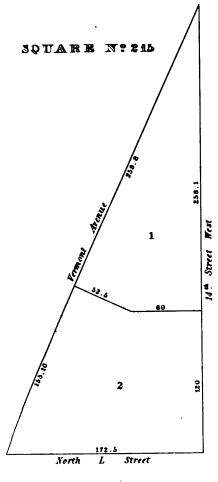
North V Street

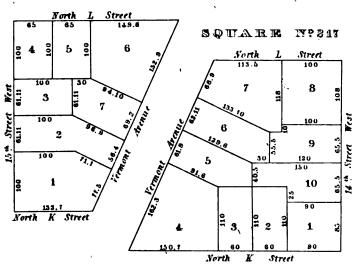


,			,	
	,			
	,			
			•	
	,			
		٠.	`	
	•			,
		•		
	. •	·		•
				, ·
	•			

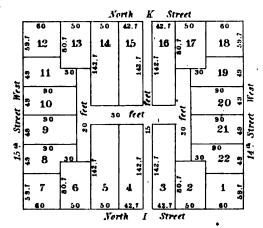




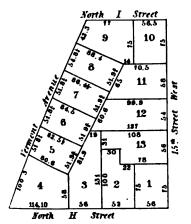


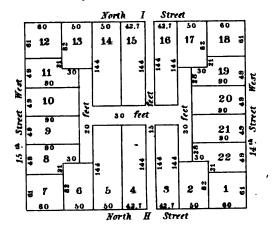


SQUARE M,? 218

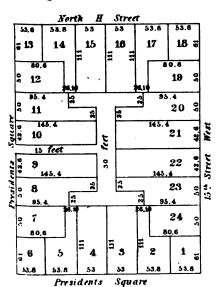


SQUARE Nº219

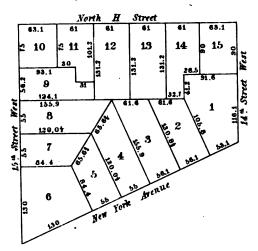




SQUARE Nº221

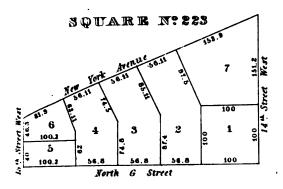


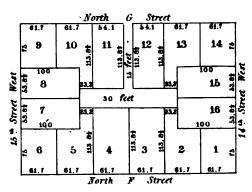
SQUARE Nº222



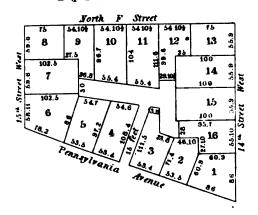
							•		
	•							•	
				•				,	
1									
			i.						
			•						
		-							
				,					
	•								
								•	
	•								
			•						
							•		
							å		
								,	
					,		•		
					,				
						•			
	•								
								-	

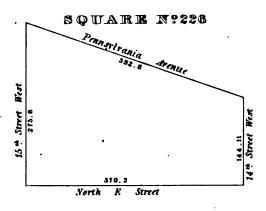
SQUARR Nº224



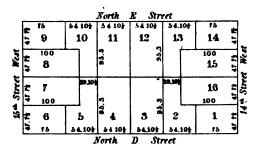


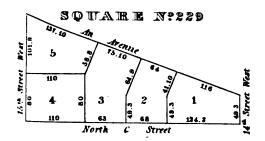
SQUARE Nº225






SQUARE Nº227

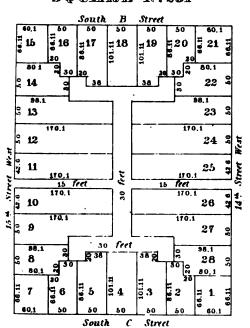


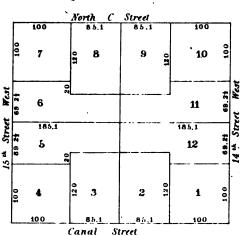


SQUARE Nº228

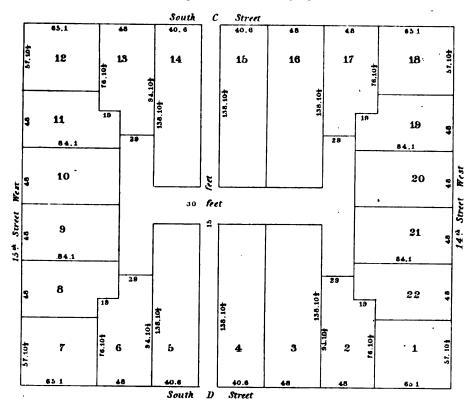


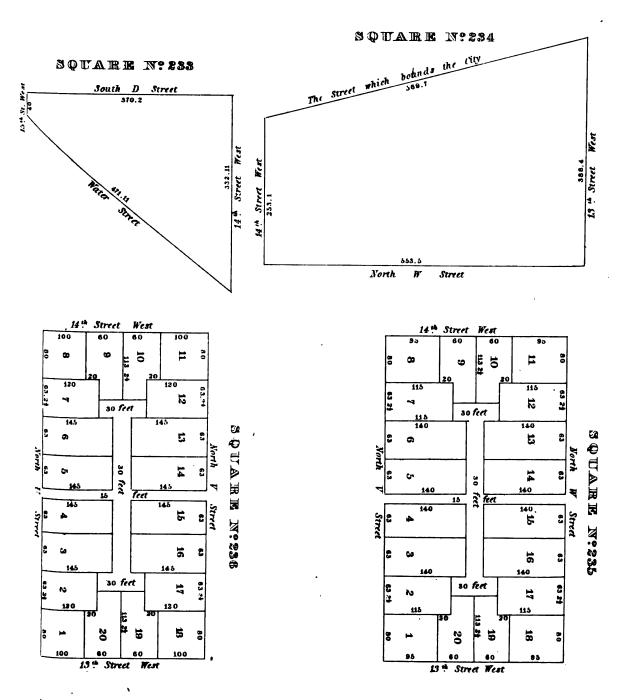
SQUARE Nº231



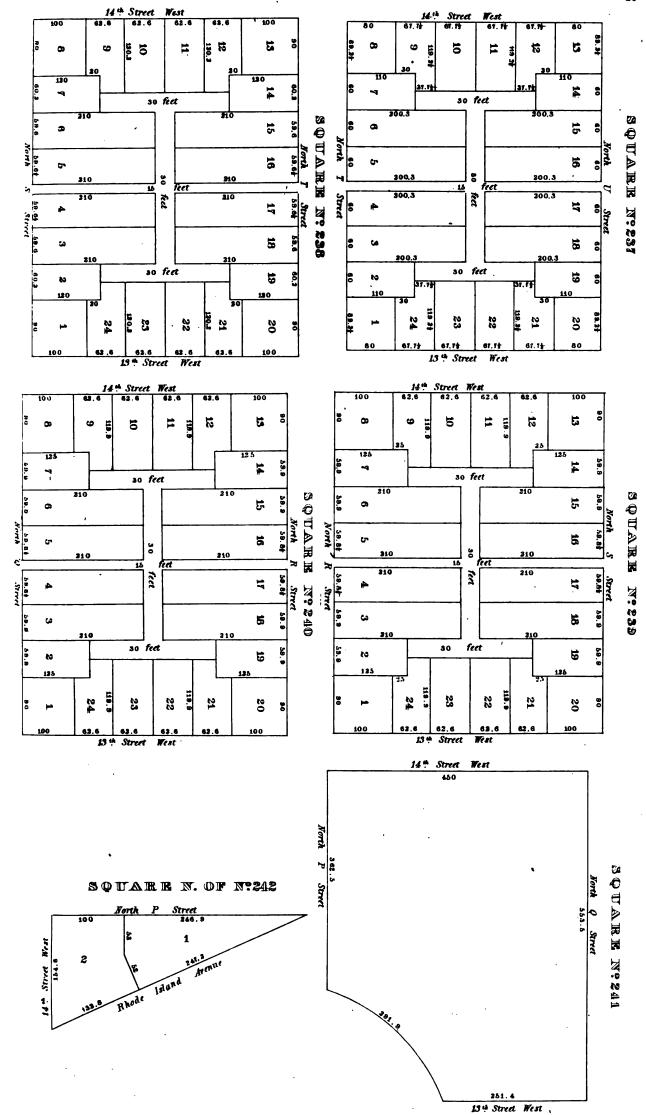


	•	•	·		
	•				
			•	•	
·					
					•
		,			
	•	•			
•					
	•				
				,	
•					
					•
				•	
	•	•			
			,		
				•	
				•	
			•		
				•	
			•		
	•				
	-				
					·
			,	•	
			•		
			•		
	-		t		1

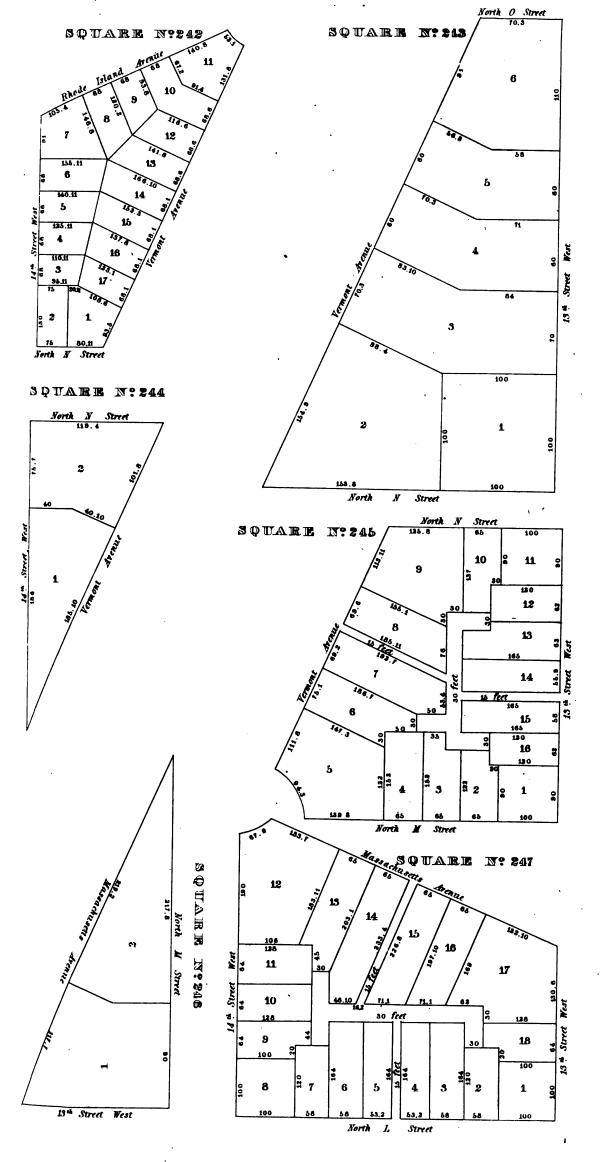




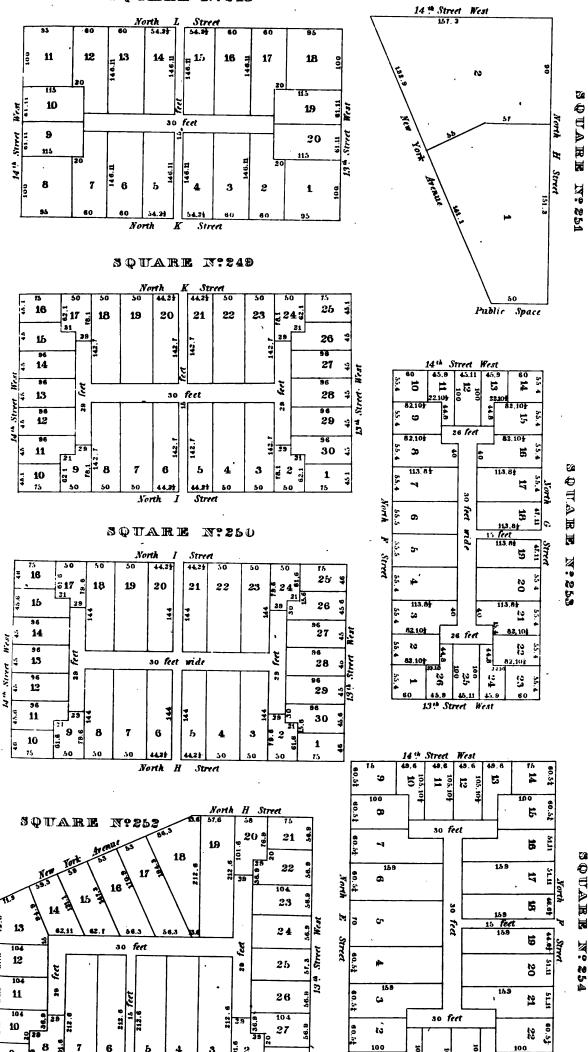
ı.					<i>:</i>	
		•				•
			•	•		
			•			
ì				•		
1	•					
•						
			ı		•	
			,			
			•			
•						
•						
					•	
·						
		·				
•						
		•				
•						
		,				
				•		
			•			
,						
	•	_				
		•				
·	,					



				-		
		•				
			•	·		
	`					
	,	·	•			
	•					
					•	
•	·	,		,		•
					•	
			•			
		,	•			
	1					·
					,	
	,					
		`			-	•
					·	
			•			_



•	•			
	•			
		•		•
	•			
			•	•
	•			
			·	
1				
•				
,	•	,		
•				
	·			
-				
		•		
			· ·	
,				
			•	
•				
			•	
			·	
				,



1

90.5

9

.Yorth

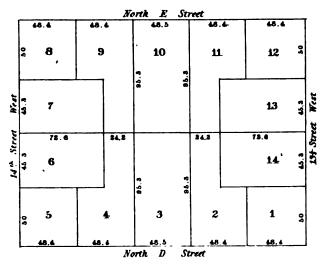
Street

26

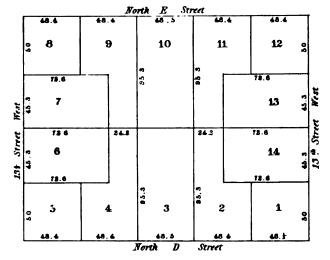
13 th Street

 $\frac{8}{2}$

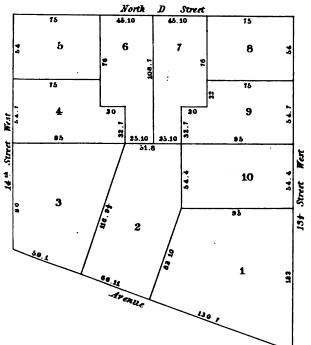
. .

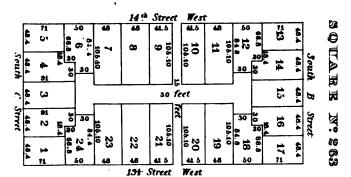


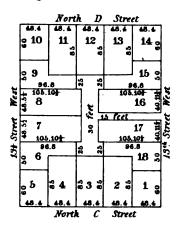
SQUARE Nº256



SQUARE Nº257

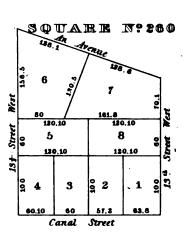


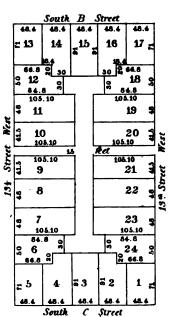




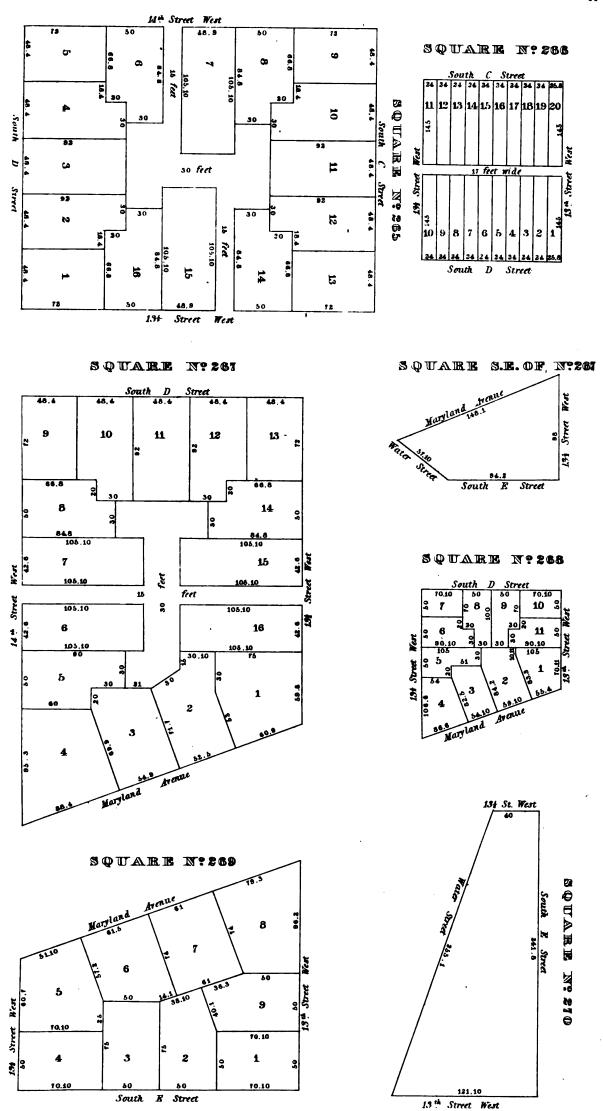
SQUARE Nº259

		North	C Street		
	Γ	120 10	120.10		
	100	5	6	100	
West	69.2	4	7	69.21	ed West
2		120.10	180.10		ŝ
14th Street West	48 · 89	3	. 8	69.21	134 Street
	001	2	1*	100	
		130.10	130.10	凵	
·		Canal	Street		





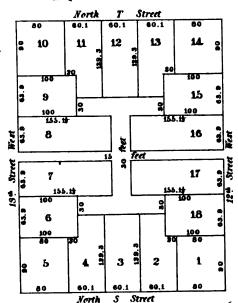
	,			
,				
•				
				·
		·	·	
			•	




			-		
	•	,	•	-	
	•				
				. •	
		1		,	
•					
			•	•	
					•
	•	•	•		
•	,				
	•	•			
				•	
	•				
		•			
	•				
•					
•					
			•		
`				•	
				·	
		•			
		•	v.		
	~				1

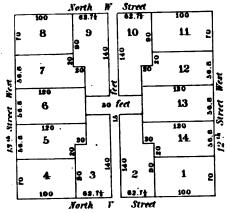
bounds the City

SQUARE M?215

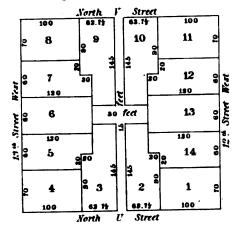




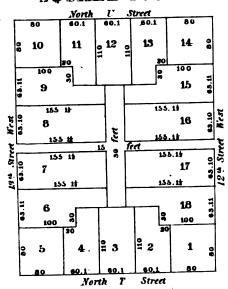
SQUARE Nº212



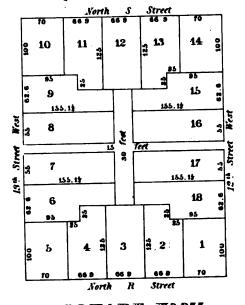
SQUARE IN 213



SQUARE Nº 274

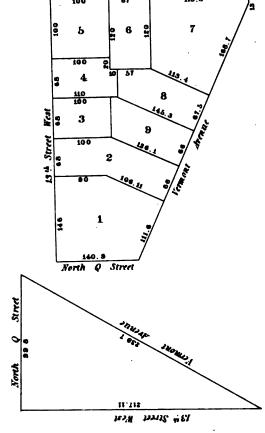


SQUARE Nº 218



North R Street

100 | 61 | 113.3



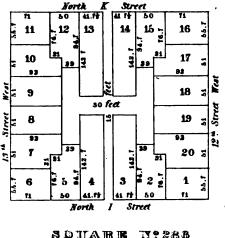
SQUARES.OF MISH

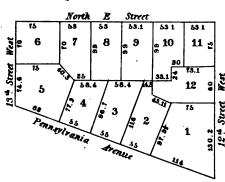
Street

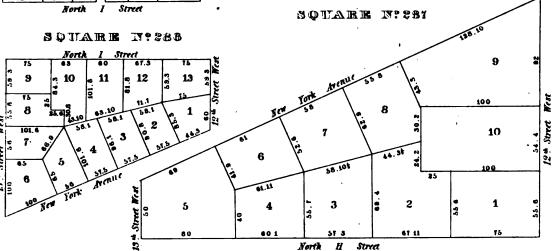
North L

Street

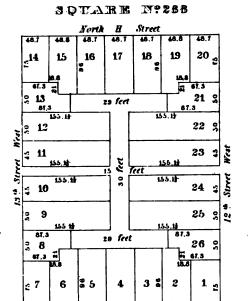
	-		
			•
			·
	•		
	·		•
,		•	
`,	,	1	
•		· ·	
			•
	•		!
		•	
			i

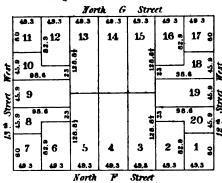


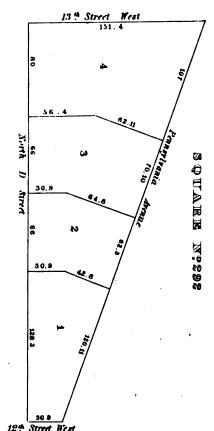




SQUARE X:289



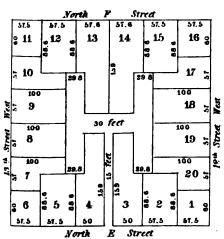




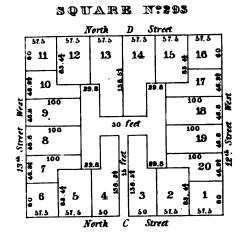
SQUARE M'290

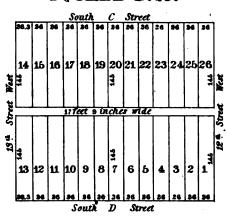
North

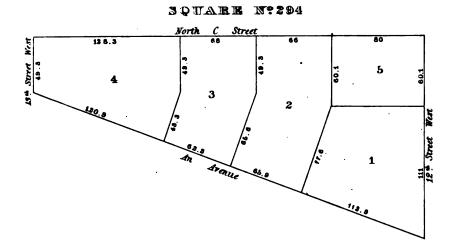
Street

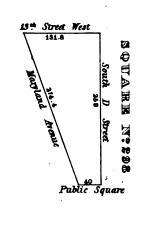


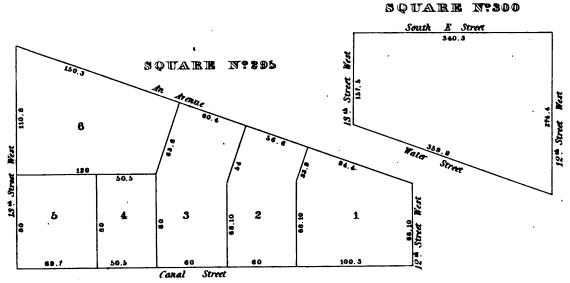
• • . . • ,



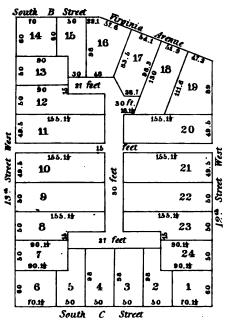


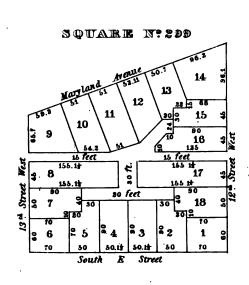





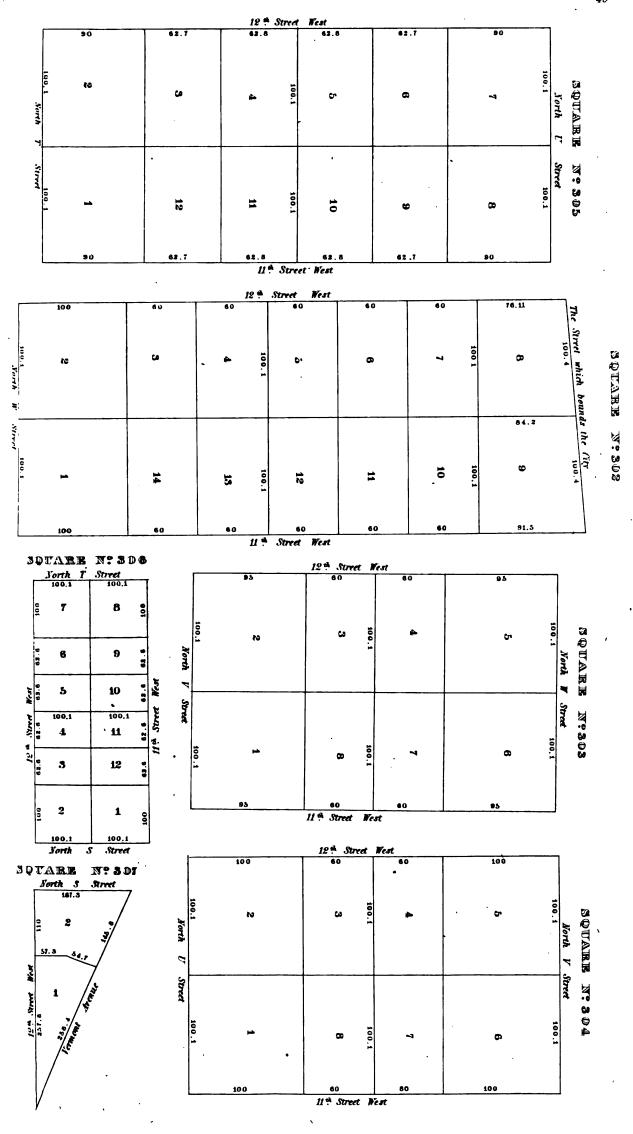












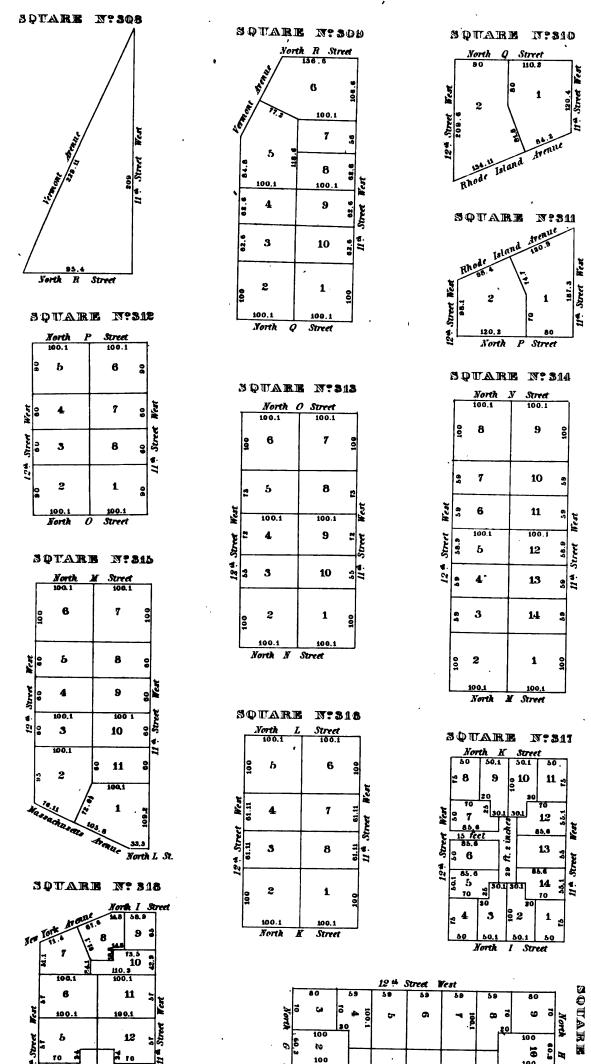
			•	-		
			,		•.	
					,	
•						
	•					
•			•			
,						
				•		
,		•				
						•
			•	•		
,				•		
,						•
	•					
•				•		
						•
			•			
	•					
	•		•			
`						
				•		•
						1

100

= 80

2 2

13 25



100 .1 16 2 70

North H

Street

5

14

11 th Street West



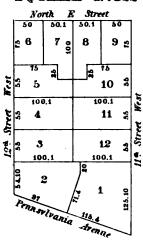
JOUARE M: SEO

	So	rth G	Stn						
1	50	50.1	50.I	50					
	<u>.</u> 7	8 9	9 001	10	7.5				
West	£ 6	L	2.84.2 1	11	53.8	d West			
10th Street	5	7.1 2	**		63.6	STred.			
*	3 .				3	10 II			
57	<u> </u>	ŝ 3	2 9	1	1.8				
	50	30,1	50.1	50					
	North F Street								

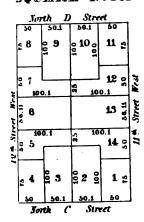
SQUARE Nº321

North F Street										
-	50	50.1	50.1	50	l					
	2 9	10	11	12 2						
	88			*13 9	٦					
West	ç 7			14 2						
Streat	02 6 02 5 8	-		15 2	_					
#ôl	၀ှ ၁			16 g	"					
	₂ 4	3	2	1 2						
	50	50.1	50.1	٥٥	J					
	North E Street									

SQUARE Nº322



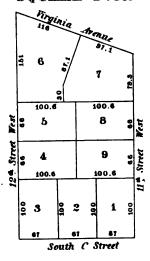
SQUARE Nº323



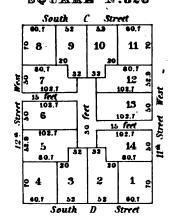
SQUARE Nº324

	N	orth (Str				
	50	50.1	50.1	80			
ž	<u> </u>	8 2	ة 5 5	10 🧟	Vest		
t West	9 6 ₁₀₀	\	2 100	្នា 11 ខ្នុ	Street		
Street	9 5			12 🥞	Sir		
124	9 4	€ 3	222	1 0	11		
	50	50.1	50,1	50	J		
Open space or North B Street							

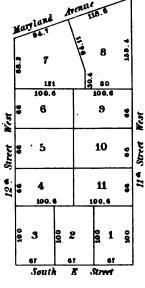
SQUARE Nº325



SQUARE Nº326



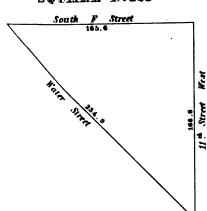
SQUARE Nº321




SQUARE Nº328

		North 1	Street		
	131.3	3	100.6	131.2	
t West			•	3	West
12 . Street	151.2	2	1.	137.2	11 Street
		100.6	100.6		

SQUARE Nº329

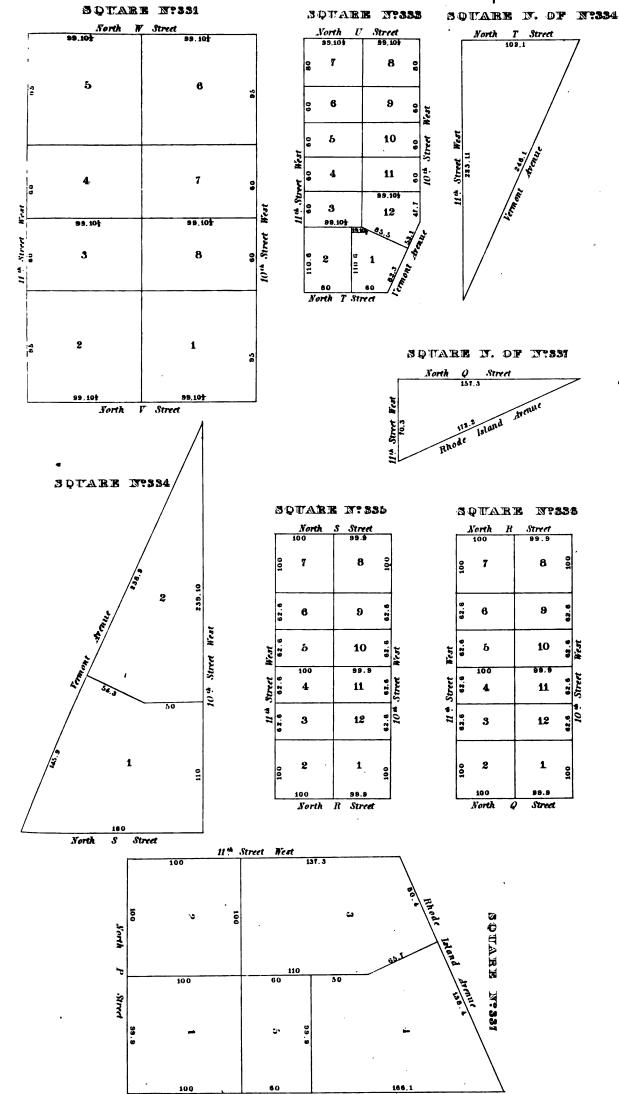




SQUARE Nº332

	_	•			
		North V			
		99, 10	99.10	_	
	100	5	6	100	
a West	09	4	7	60	ret West
11th Street West	0	3	8	90	10th Street
#	100	2	1	100	'
		99.101	88,10]
		North I'	Street		

	,		•					
	,				•			
							,	
						•		
				•				1
•								
				•				
		•						
			•					
	•							
					,			
			•					
		•						
			•					
			-					i



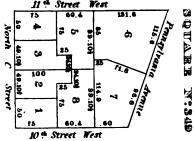
10 Street

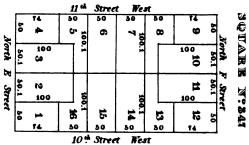
West

		•		
•	•			
		·		`
	_			
•				
				•
• ,				
		•	•	
				,
	′ 、			
				,
	•			
•				
	-			
				N.
	•			
	,			ı İ

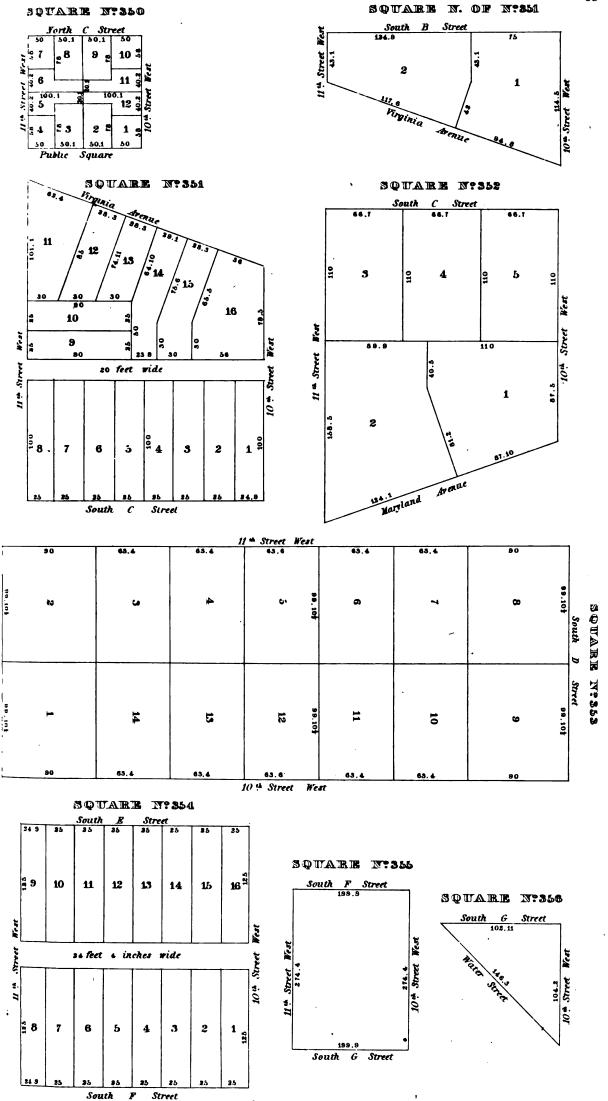
10th Street West

• . • .

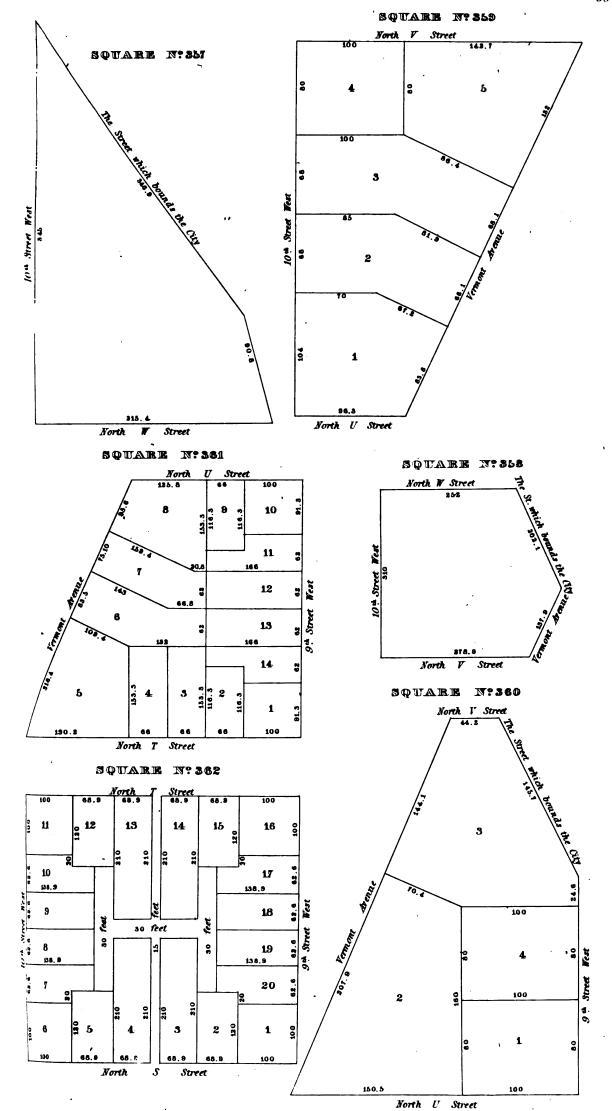




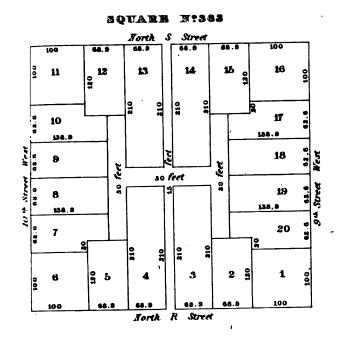
. ; ·
·
·
·
· • · -

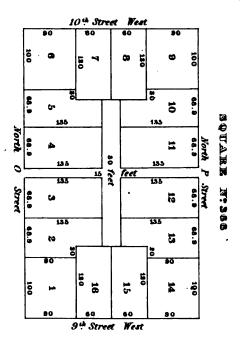


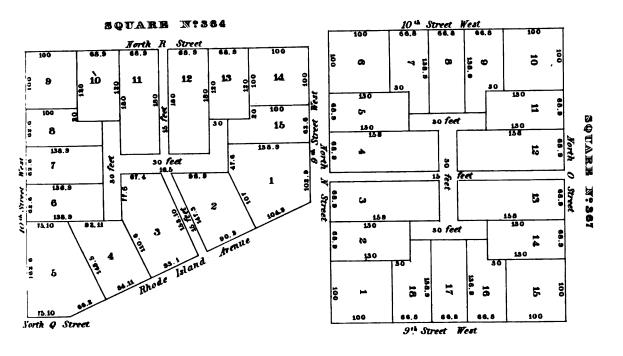
			•				•	
	,						•	
	-							
						•		
							·	
			`					
,								
		•						
					•			
				,				
								•
-								
			٠					
			•					
			•					
				,		•		ı

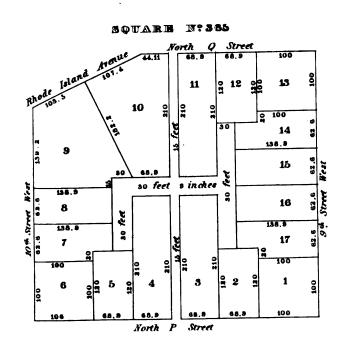


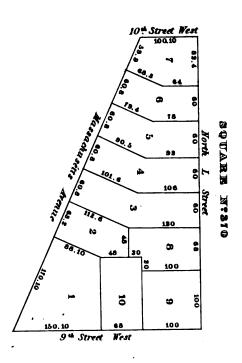
				-		
					,	
	-					
						1
			•			
•	•					
•			ı			
						•
,						
			_			
					•	
		·				
				,		
		,				
	•	·	•	,		
		`			•	
				•		
•						
					-	
				•		
				•		
			•			



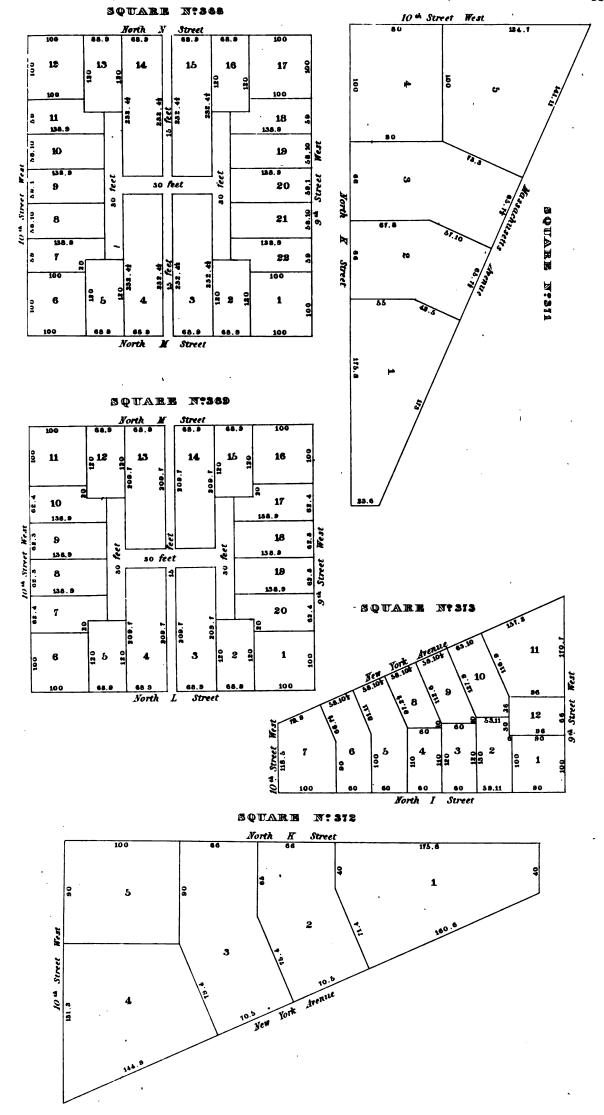








			•		
				•	
				•	
			•		
			•		
		1			
	•				
				-	
	,				
					•
	ı				
	1				
				-	
					İ
•					
•					

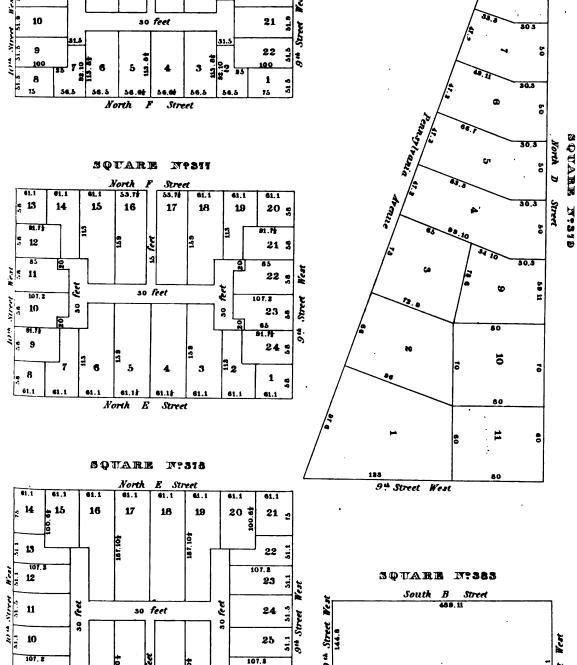


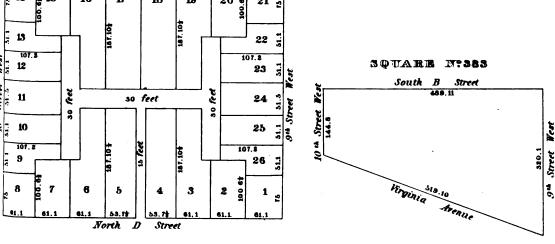
	•			•			
	-						
			•				
					•		
•							
				•			
				,			•
						-	
•							
					•		
					•		
			•				
				•			
	•						
•							
	•						
					•		
							•
•	-						
					•		
						·	
		•					
						,	
		-					1

Street

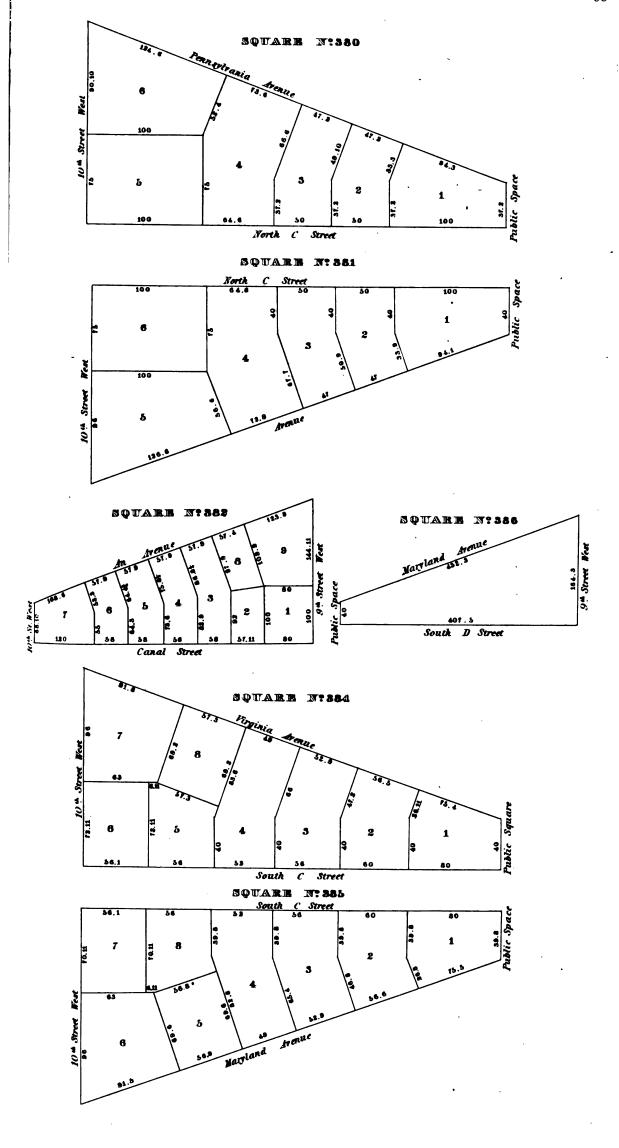
Street

SQUARE Nº315 SQUARE Nº374 North H Street 11 12 16 17 # 101.88 10 19 so feet 103 20 28 호 G North H Street 10th St. West SQUARE Nº376 12 19 16 9 100 11 20 10 so feet 51.5 22 100 8 1 North Street

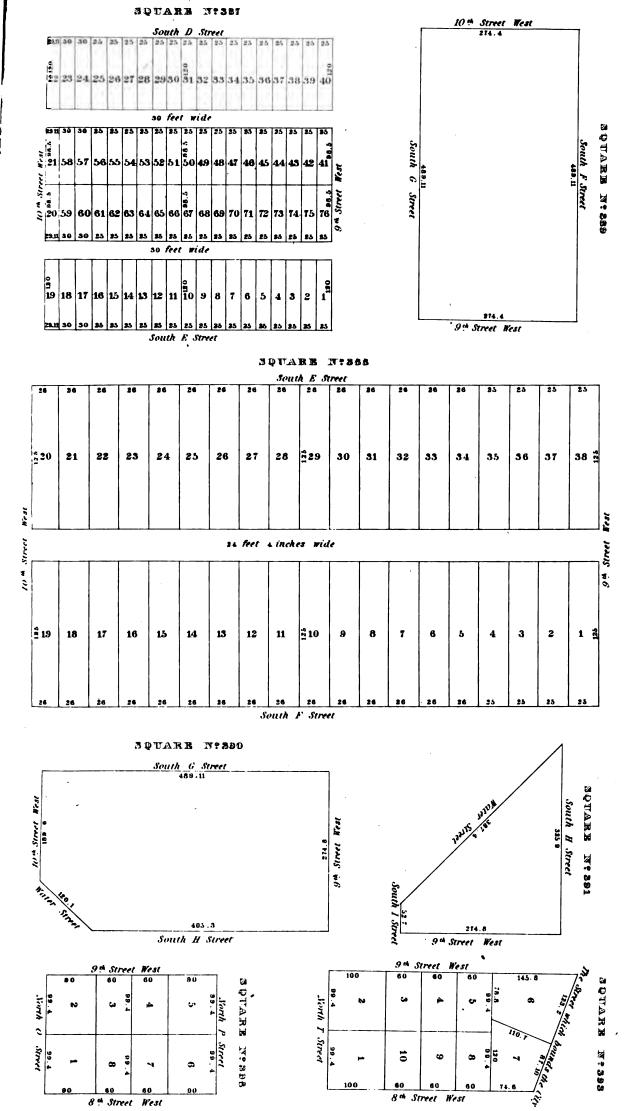




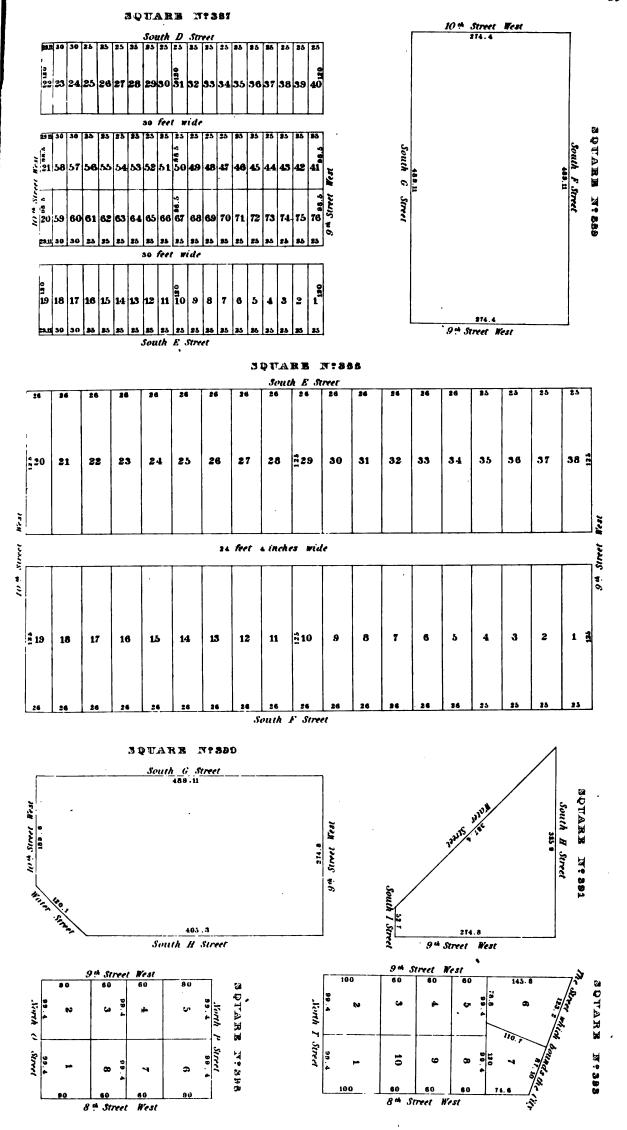
						,
•						
					,	
	•			,		
			• .			
					•	
				•		
					•	
	•					
		•				
			,			
		•				
					•	
					`	



• · •



. .



• • . , ,

			9th Street	r West			
	100	62.6	62.6	63.6	62.6	100	
				•			
12			Ì				
=	69	34	4 8	ວ	a	7	
			-				€
North							WAR North
							3 2
په				-	 		
37		1		•			Nº 3
Stewart .				_			Nº 384
E	-	120	11 99.4	10	8	\$	99 44
							•
1							
	100	62.6	8 4 Stree	62.6	63.6	100	
			o - sure	(#78(
			9# Street				
	100	62.6	63.6	63.6	63.6	100	
					1		
2 2	₩	. 5	4	င	a	7	. 2
			7				₩ ĕ
North							SQUARE FORA S
							=
\$:		1			 	<u> </u>	ľ
Server A. W.							Nº 39 Street
<u> </u>							Nº 395 Street
i E	-	13	99.4	10	9	3	99.4
,=			1	•			*
			1				
i					1		
L	100	62.6	8 th Street	Nest	62.6	100	
				a e a c			
	SQUARE	N. OF Nº3: th R Street	<i>0</i> 6				
	99 . 4	99.	4	•			
					A P T Q B		$\overline{}$
.o.	4	5			-		
- 7.0	4	5	-		-		
- 70	4		Year		-		
7.0	4	5	.4		-		100
		99,	.4		-	nd Avenue	
	3	09.	.4		Rhode Islan		100 West
West 60		99,	Year		Rhode Islan	nd Avenue	West
West 60		09.	.4	West	Rhode Islan	nd Avenue 3	Area Vest
Mreet West	3	09.	.4	et West bi	Rhode Islan	nd Avenue 3	Area Vest
9th Mreet West	3	1	.4	Street West 81	Rhode Islan	nd Avenue 3	West
9th Mreet Wat	3	1	.4	9th Street West	Rhade Islan	and Avenue 33	Area Vest
Mreet West	3	1	.4	9th Street West	Rhode Islan	3 3 55.6 II 99.6	Area Vest
9th Mreet Wat	3	1	.4	9th Street West	Rhade Islan	and Avenue 33	Area Vest
9th Mreet Wat	3	1	.4	9th Street West	Rhode Islan	3 3 55.6 II 99.6	Area Vest
9th Mreet Wat	3	09.	Ge. 3 Ge. 3 Ge. 3	<u> </u>	Rhade Islan	3 3 55.6 II 99.6	Area Vest
9th Mreet West	2 2 Rhode Isl	1 so single sing	Ge. 3 Ge. 3 Ge. 3	<u> </u>	Rhade Island	3 3 58.6 2 1 2 99.6 Q Street	Area Vest
9th Mreet West	3	1	.4	<u> </u>	Rhade Islan	3 3 55.6 II 99.6	Area Vest
9th Mreet West	2 2 Rhode Isl	1 so single sing	Ge. 3 Ge. 3 Ge. 3	<u> </u>	Rhade Island	3 3 58.6 2 1 2 99.6 Q Street	Area Vest
9 th Street West	2 2 Rhode Isl	1 so single sing	9th Street We	<u> </u>	Rhade Island	3 3 58.6 2 1 2 99.6 Q Street	GB. 11 S th Treet West
9th Mreet West	3 3 4 2 2 Phode late	1 so single sing	9th Street We	ST 62.6	Rhade Island	3 3 58.6 2 1 2 99.6 Q Street	66 CB. 11 CB. 11 Rest West West
9 in Mreet Wast	2 2 Rhode Isl	1 so so so so so so so so so so so so so	9th Street We	<u> </u>	Rhode Island	3 3 3 55 . 6 1 59 . 8 99 . 8 100	66 CB. 11 CB. 11 Rest West West
9 % Street West	3 3 4 2 2 Phode late	1 so so so so so so so so so so so so so	9th Street We	ST 62.6	Rhode Island	3 3 3 55 . 6 1 59 . 8 99 . 8 100	66 CB. 11 CB. 11 Rest West West
West West 10 of 10 to the total	3 3 4 2 2 Phode late	1 so so so so so so so so so so so so so	9th Street We	ST 62.6	Rhode Island	3 3 3 55 . 6 1 59 . 8 99 . 8 100	11. 83
1 thirth 10 to 10	3 3 4 2 2 Phode late	1 so so so so so so so so so so so so so	9th Street We	ST 62.6	Rhode Island	3 3 3 55 . 6 1 59 . 8 99 . 8 100	SQUARE Sorth Q
J. Warred West 60	3 3 4 2 2 Phode late	1 so so so so so so so so so so so so so	9th Street We	ST 62.6	Rhode Island	3 3 3 55 . 6 1 59 . 8 99 . 8 100	SQUARE Sorth Q
100 Where West 10 Will with 10 Stree	3 3 4 2 2 Phode late	1 so so so so so so so so so so so so so	9th Street We	ST 62.6	Rhode Island	3 3 3 55 . 6 1 59 . 8 99 . 8 100	SOTARE ASSET
1 thirth 10 to 10	3 3 4 2 2 Phode late	1 so so so so so so so so so so so so so	9th Street We	ST 62.6	Rhode Island	3 3 3 55 . 6 1 59 . 8 99 . 8 100	SOTARE ASSET
100 Wheel Wall 100 100 100 100 100 100 100 100 100 1	3 3 4 2 2 Phode late	1 so so so so so so so so so so so so so	9th Street We	SF 62.6	Rhode Island	3 3 3 55.6 1 59.8 Q Street	SQUARE Sorth Q
100 1 March 11 March	3 3 4 2 2 Phode late	1 so so so so so so so so so so so so so	9th Street We	SF 62.6	Rhode Island	3 3 3 55.6 1 59.8 Q Street	SOTARE ASSET
100 Wheel Wall 100 100 100 100 100 100 100 100 100 1	3 3 4 2 2 Phode late	1 so so so so so so so so so so so so so	9th Street We	SF 62.6	Rhode Island	3 3 3 55.6 1 1 99.6 Q Street	SOTARE ASSET

,

	M:398	-			Vorth N Si	reet			Vor	th M Str	ret	
North ()	Street 95.4	7		66.4		66.4	7		66	66.8	66	٦
6	7	100	,	100	10	11	100		9 8	9	10 3	100
5				3 6	3	12	95		99.4 9		99.4	62.3
4		Mest		65 2	ī	13	35		7 . 6		12	42.4
89.4	85.4	8 Street	s t		3	14	Street Nest	9th Street	7 5		13	2.2
2		001		88		15	8 # 8	ν,	? 4 8 99.4	<u>, </u>	14	
99.4 North N	89.4	9			≜ 0,4 	16 99.4	99	,	o 3	2	1 9	3
John 3	oure			9 3 66.4		66.4	100		66 ال	orth L S	treet	ل
YORK A		1			North M	Street						
		ļ	3QUAB	E N:	408			SQUARI	N:	4 D 4		
7 8	9 8		50 50	North F Street 50 50 50 50		69. 4	North I Sti			69.4		
6	10	12	2 8 00 9	10 9	10.0	88	6	10.5	7	1	8	3
5	12		100 100 100 100	io	ني							
3 2	1 9		4. 2 5	10	14 0 8.	62.10	5	8		0	9	62.10
3 2 46 66.8	46	']	2 4 2 3 50 50	50	50	ct Nest	99.	4		99.4		
			Nort	h E Str	rei	9 of Street	4	-		7	.0	62.11
•	RAUGE		r: 4 D3			-		*		<u>.</u>		_
70		<i>Area</i> 58.8	71)			3	10.6	2 5		1	•
3 7 2	100	8	9	90		8	69,4		59). 4	88
 -	02		30			L	60,3		H Stre		·•	
6	<u>"</u>		"	99				' '	Non	RB N	treet	_
39.	4	-	89.4		Nest				10 9	50 50 11 12	50 13 2	
= 5			11	65.11	Sireel Wa				9		14 3	1
		-	89.4		\$. &			Rest	100 7 8		100 15 z	<u>.</u>
35. 4		1						2				1

100

I Street

North

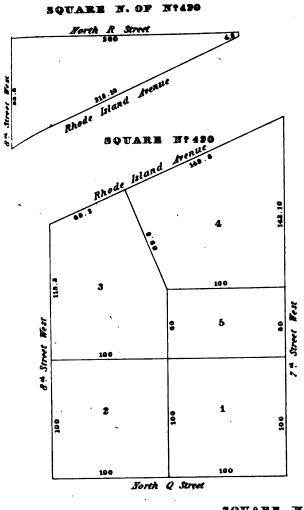
SQUARE Nº 411

8 th Street West

		,		•				1
				•				,
			•					
								,
							•	
								!
								i
						•		
						•		
								!
			•					1
								•
•								
				•				
•								
•								
•								
•								
					•		•	1
								1
		•						
	,							
	•							
						•		
			,					1
•								

7th Street West

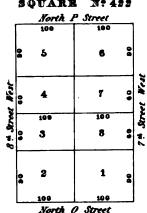
,					
				1	
				,	
•					
				ı	
	,				
•					
·					
		•			
,			·		
	•	•			
,					
	•				
•					
			•		
•					
				•	
	·				
•					
•					
		•			



SQUARE

Ses 66.8 66.8

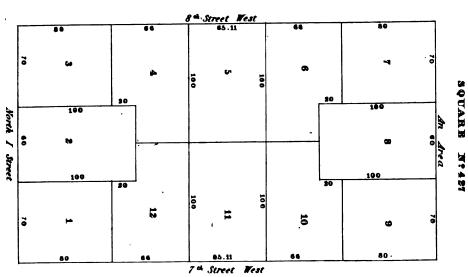
	North	S Street	
	100	8	100
8 4 Street West	6	9	9.
	e 5	10	88.0 rt Ness
	100 9 2 4	110	1st Street Nest
	2 3	12	
	2	1	100
	100	100	
		h R Street	
	SQUA	RB Nº 4	ł 2 2



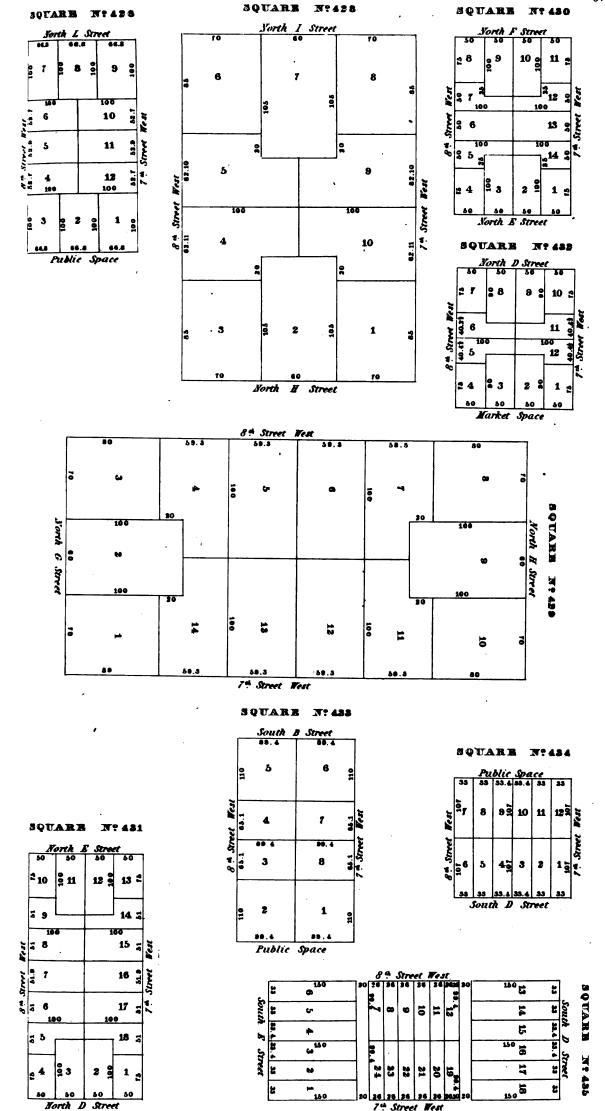
North N Street 10 11 11 12 12 13 14 14 14 15 15 15 15 15	100				
69.8 66.8	AUQE	RE	T	[† 42	4
••••					
9 2 10 2 11	69.8	•	.6	66.8	
	9	1	0 8	11	0
	_	_	•		Ī
100 100	100			100	
8 12	2 8			12	2

	8	AUQ				5				
	•	16.8	th A	.6	66.6	\neg				
	100	8	100	9 00	10	100				
K West	6.89	100			11					
	43.4	6			12	4.6	Tan Street Mast			
8th Street West	93.4	100 5			13					
	62.9	4			14 180	83.3	_			
	100	3	100	9 01	1	100				
	<u>_</u>	86.8	60	. 8	66.8	ل				
	North L Street									

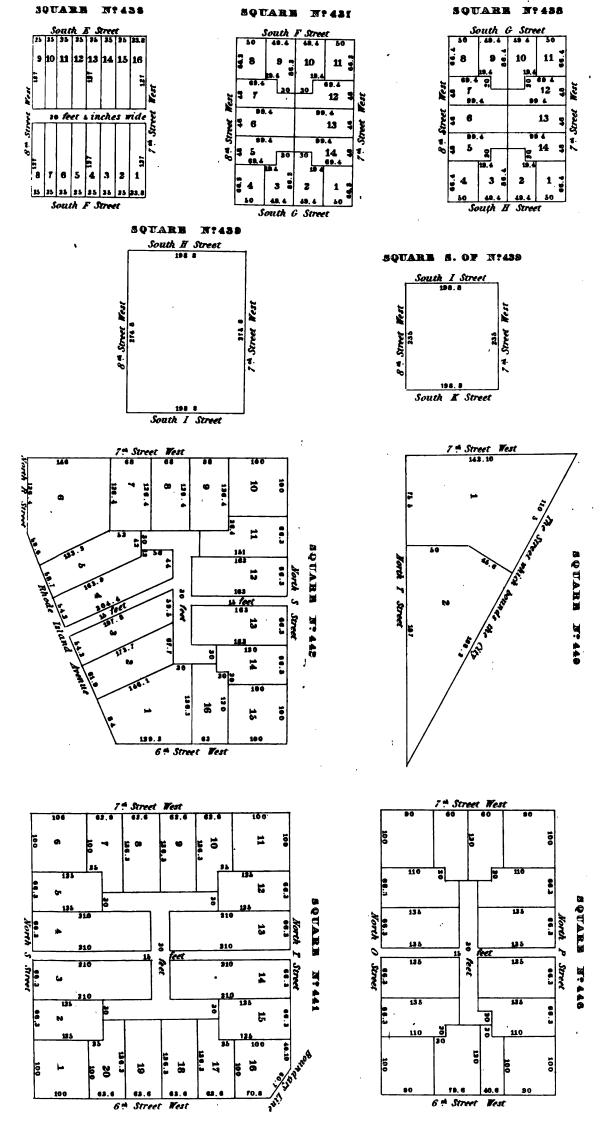
	l .	1		l								$\overline{}$	
190	T	100	66.6		,		3	7			13	2	u
			•	Fest				100			100	•	Fest
5		11	9.	Street		į	8.84	6		_	1.2	36.0	7 in Street
	_		•	25 mil		4		5			15	99	প্ত শ
4		. 12	3	-			-			-		_	
10,0	\Box	100	_				89	4 100			16 100	5.8	
3	2	9 1	100					3	. 2		1	100	
4.8	86.8	46.6	١				100	-	997	7 001		2	
For	th N	Street					L	8.60	66		06.8		
		•					_		rth I		reet		
•		80			r	66	- 8	al Stre	<u>et 1</u>	est	1	66	
	70	ω				•			v				a
	1						- 19	•		•	•		

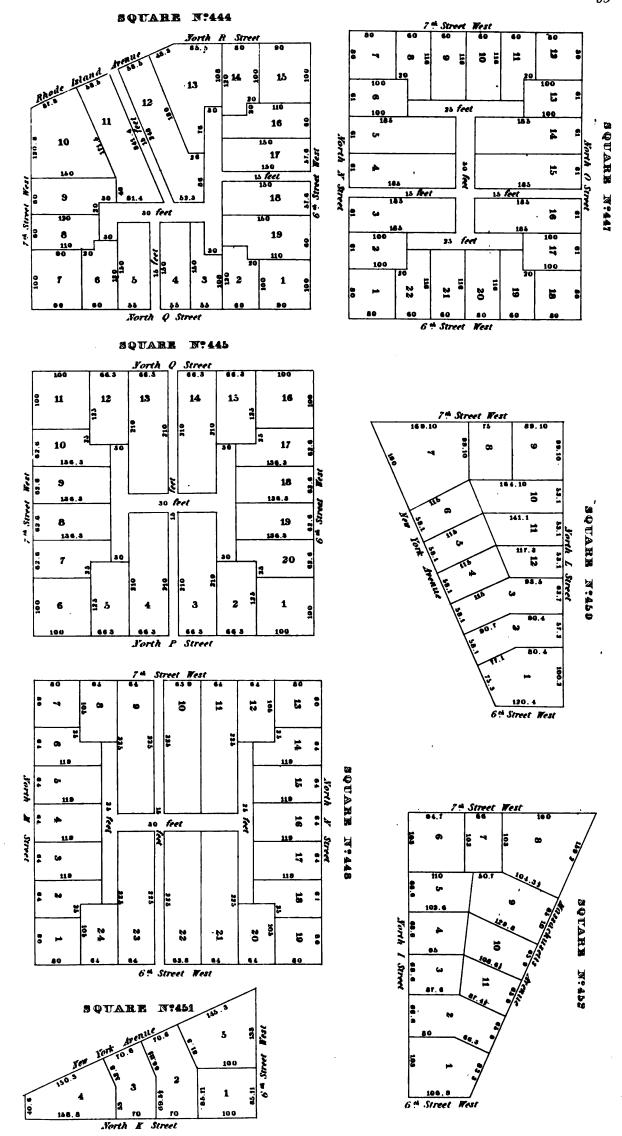


· • -

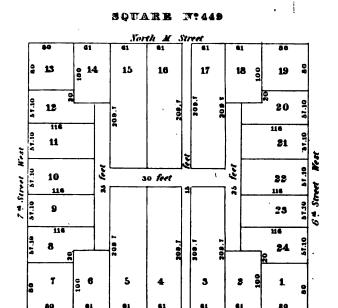


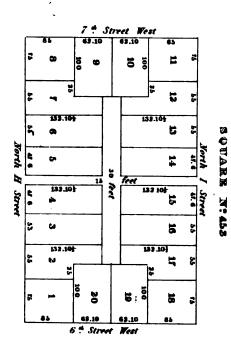
i ' • • • • • • •





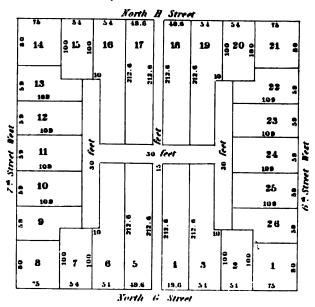
•

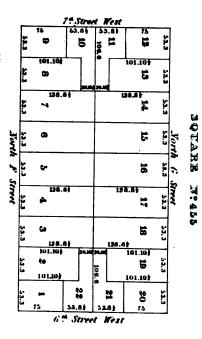




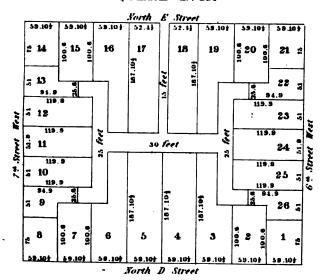


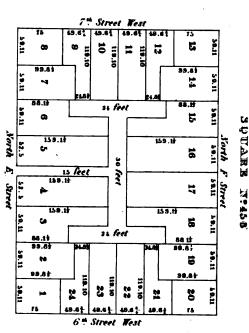
Yorth L Street



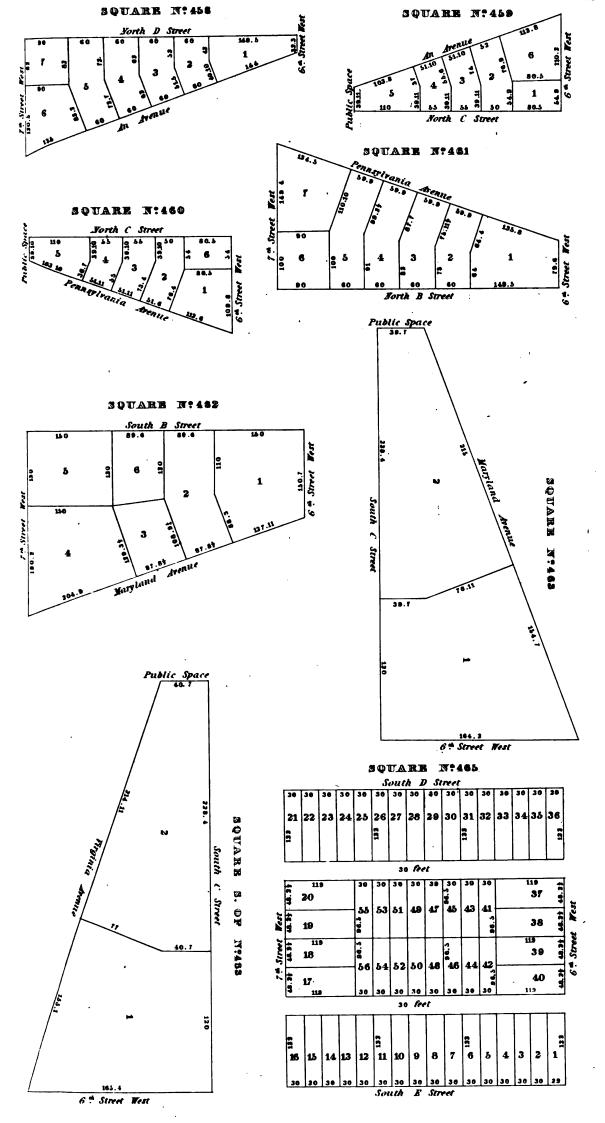


SQUARE Nº 457



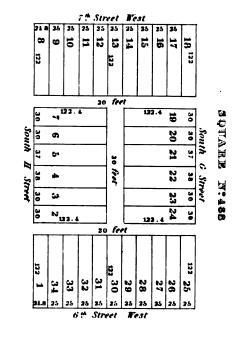


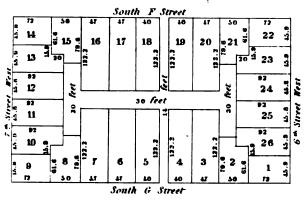
·

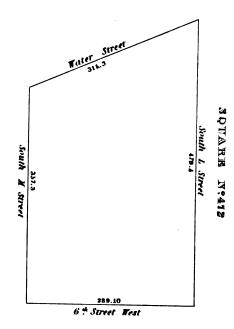


-

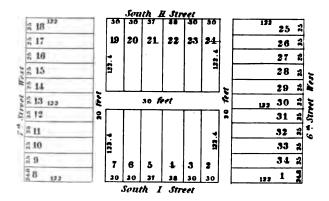
SQUARE Nº488 14 21 5 22 20 9.0 13 133.3 23 Suret West Street West 45.0 12 24 so feet 93 92 6.64 11 25 . 3 92 133.3 • 10 133.2 61.6 79.6 122.3 26 6 9 South F Street SQUARE W:461 South 73 14 17 18 19 20 13

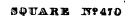


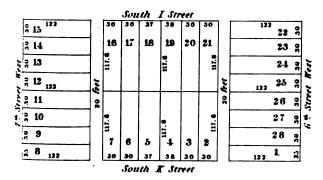




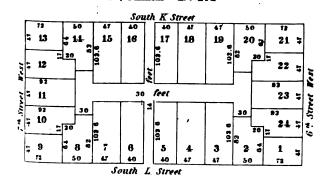


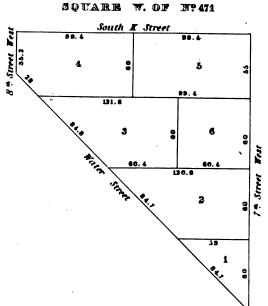




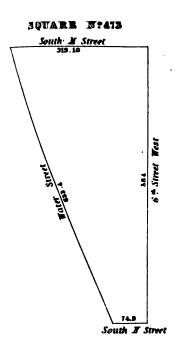


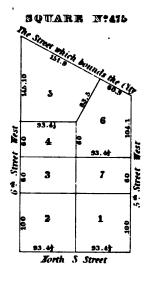


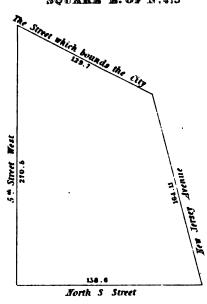




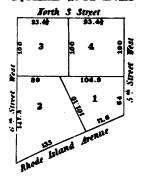
•

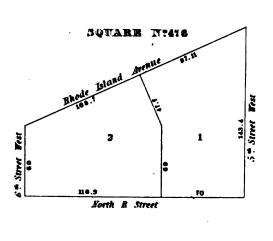






SQUARE S. OF Nº415



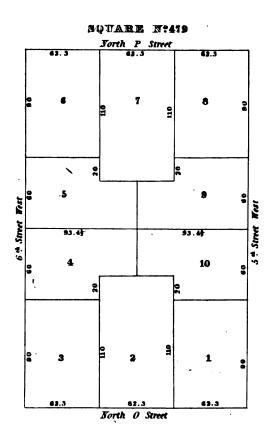


-		!
93.4}	93.41	7
7	8	100
6	9	9.2
5		Fest
93.4 1		5 th Street
3	12	83.8
3	1	000
93.4} Forth (93.4) Street	
	#orth 93.4} 7 6 5 53.44 4 3	53.4\frac{1}{2} 7 8 6 9 5 10 53.4\frac{1}{4} 11 3 12 2 1 53.4\frac{1}{2} 3 12

9 A TO A TO THE TWO A S A

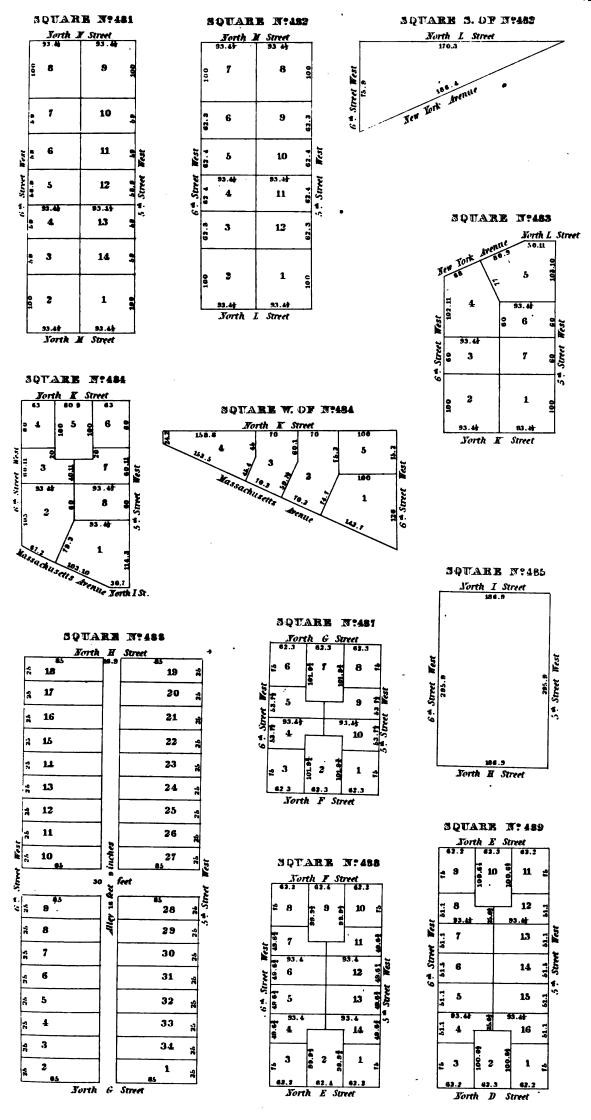
		Forth (10	
		93.4	53.44		ŀ
	100	7	8	001	
	83.6	6	. 9	63.6	
6 th Street West	62.6	3	10	62.6	West
3	Γ	93.4	53.4		_
0. in St	62.6	4	. 11	62.6	5 th Street West
	62.6	3	12	62.6	3
	300	2 1	1	100	
		93.4	93.4		

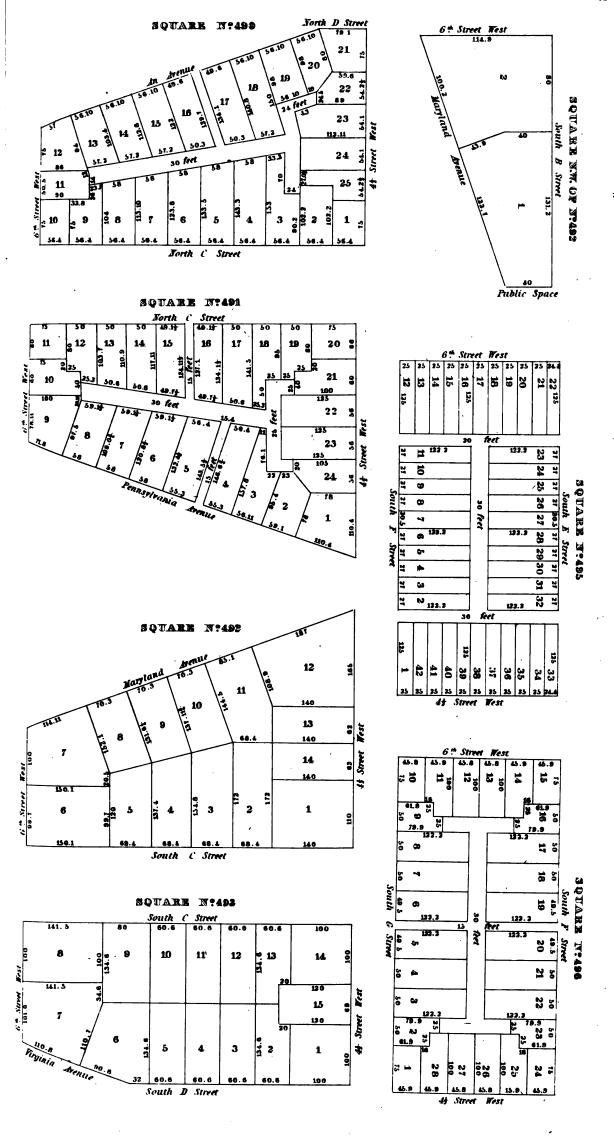
North P Street



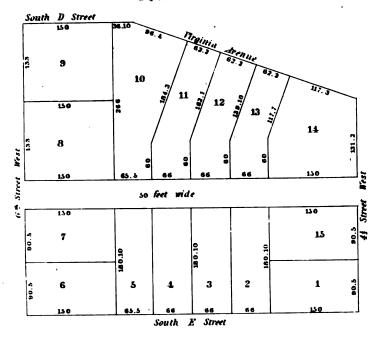
	8	QUAR:	e n:4	80
	_	North (Street 93.4	<u> </u>
	99	7	8	•
	09	6	9	9
6 & Street West	09	5	10	80 West
ž	Г	93.4	93.4	₩
S + 9	9	4	11	s * Smeet
	09	3	12	3
	9	3	1	90
	L	93 . 44	93.4	
		North 1	Street	

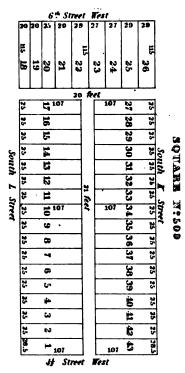
.



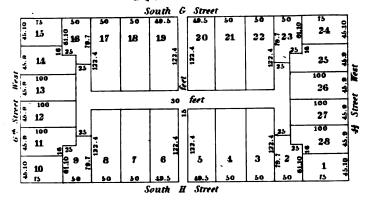


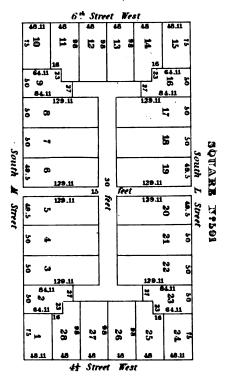




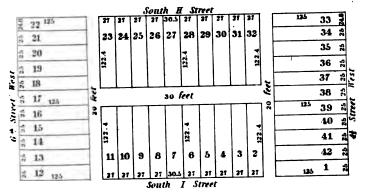




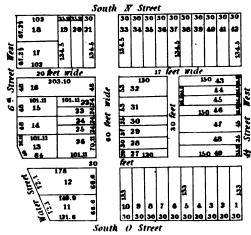




SQUARE N:498



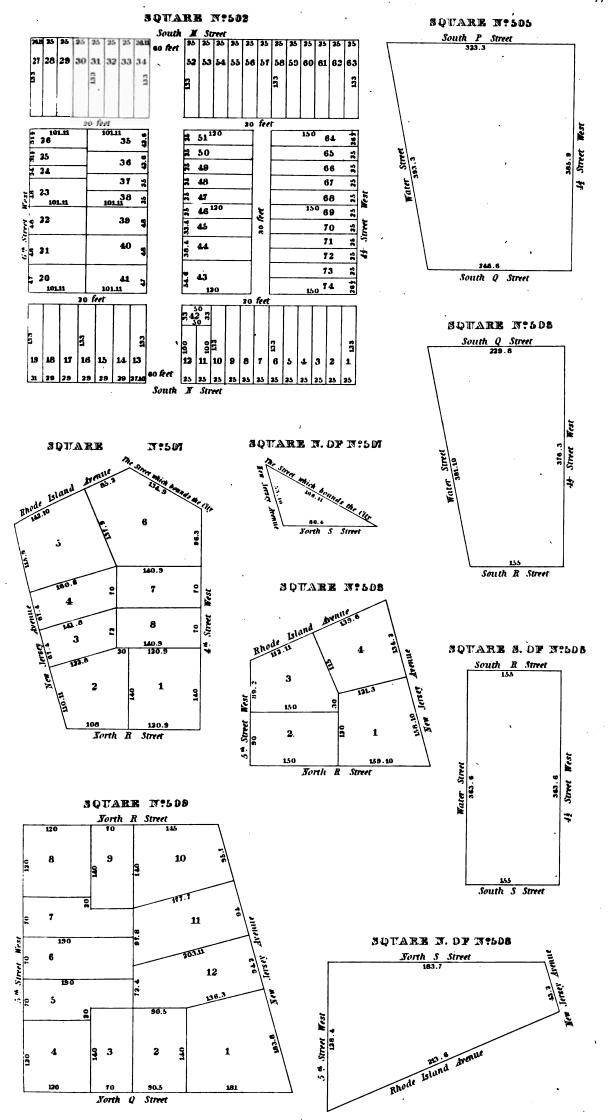
SQUARE N:503



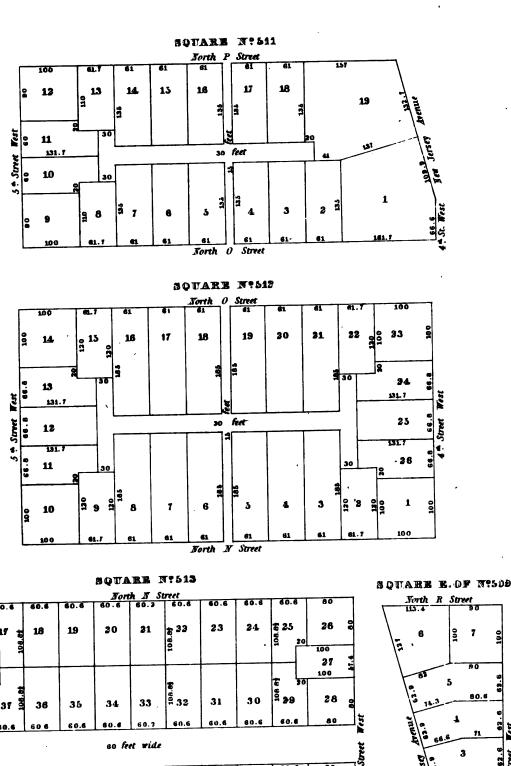
SQUARE Nº499

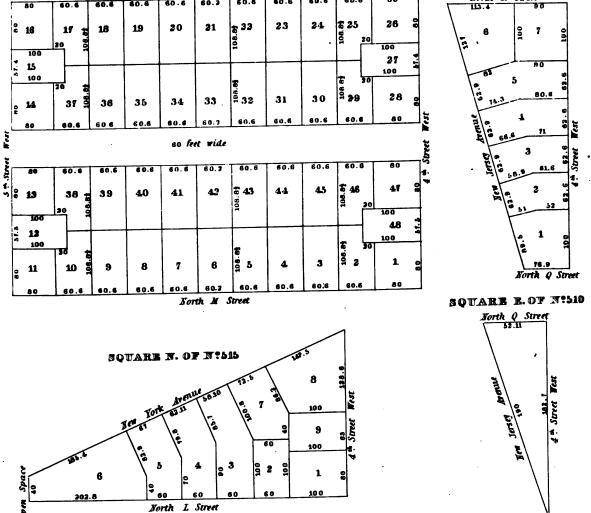
					S	outh 1	Street	·				_
		75	50	50	50	49.5	49.5	50	50	50	18	- 1
	4	14	515 g	_ 16	17	18 .	9.19 201	20	21 •	, 22 5 _	23	77
Nest	:	13	25	102.		201	102		102	25 8	24 100	Eest E
	\neg	100								'		1
36	÷	12				30	feet			,	25 100	7 2
Sin Sira	1	100 11	25			92	102.6			25 0	28	A Str
		10	5 9 8	2 8 50	7 50	6 g	5 49.5	4 50	3 9	50	1 15	3
			1 4			South 1						

. . **'**. • ,

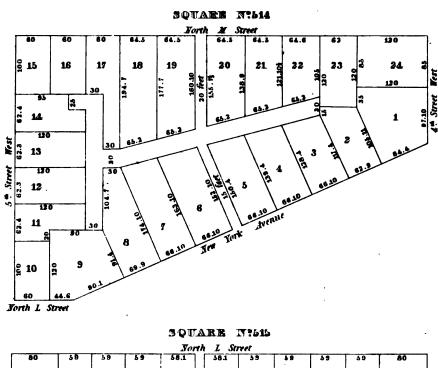


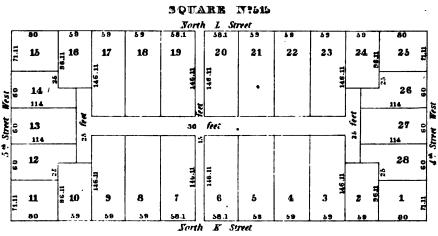
•

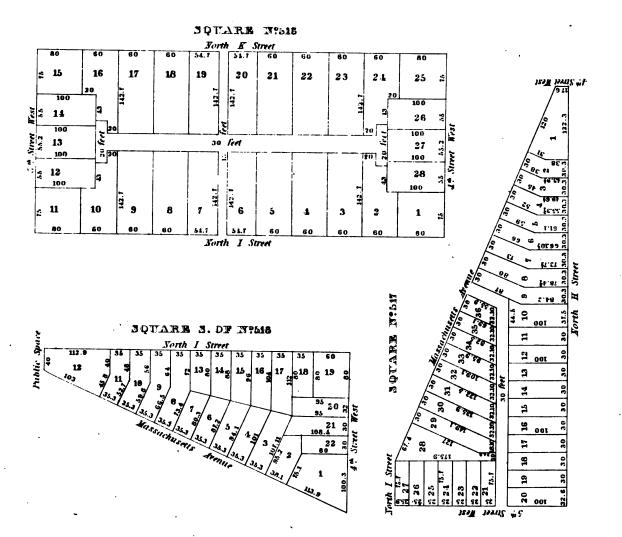




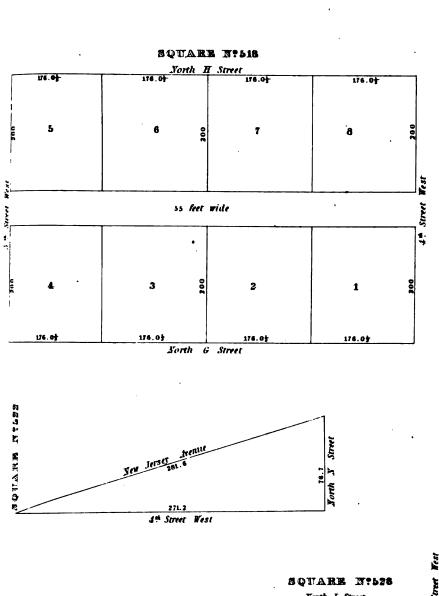
. •

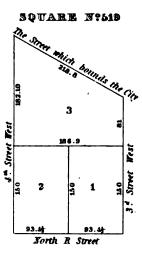





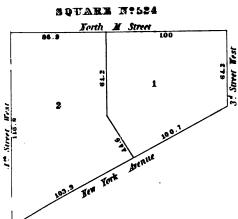


. . ,

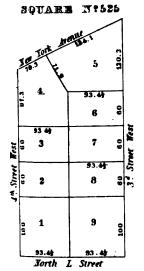


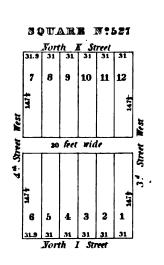






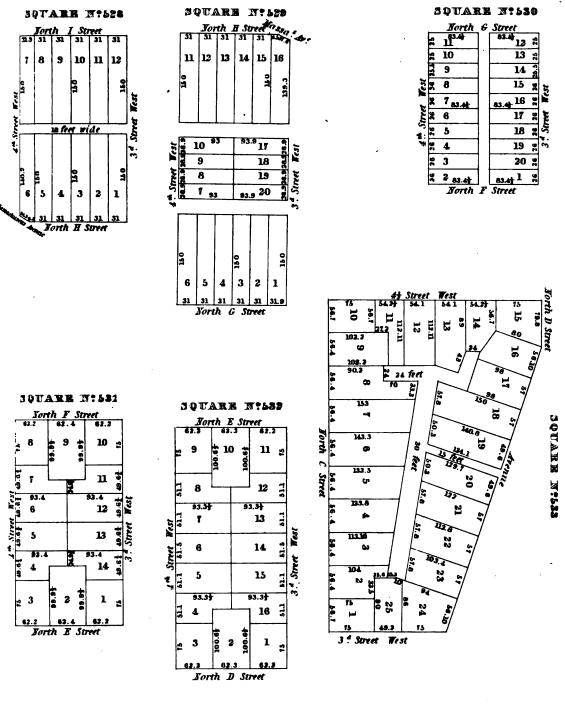
	North L Street 66 54.9 66										
	90	7		8 5			100		9	9	
Kest	54.7	6	202	L				3.	10	54.7	West
1" Street Nest	54.8	5			ı			11	54.8	Street	
4	54.7	93. 4	s					4) 12	34.9	34	
	90	3		100	2	;	100		1	0	
	L	No.	rt	_	S4.		St	re	68 A		

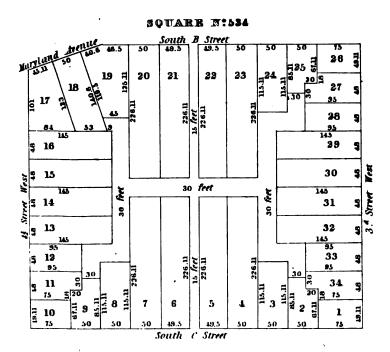


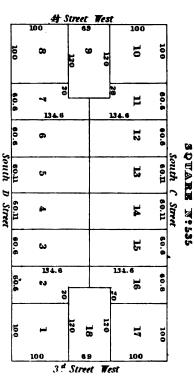




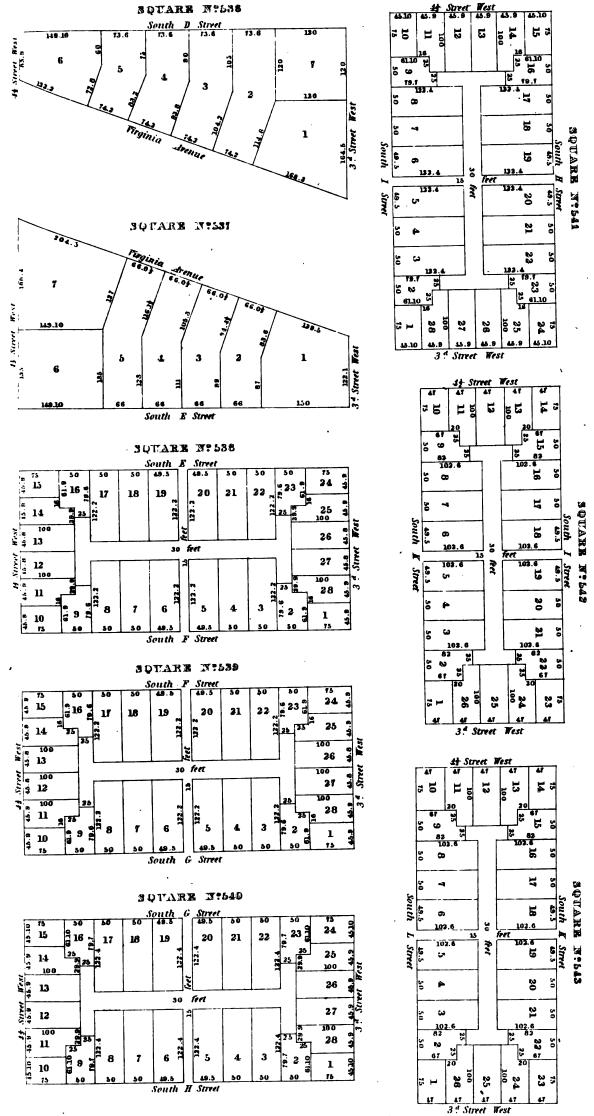
• • . , -



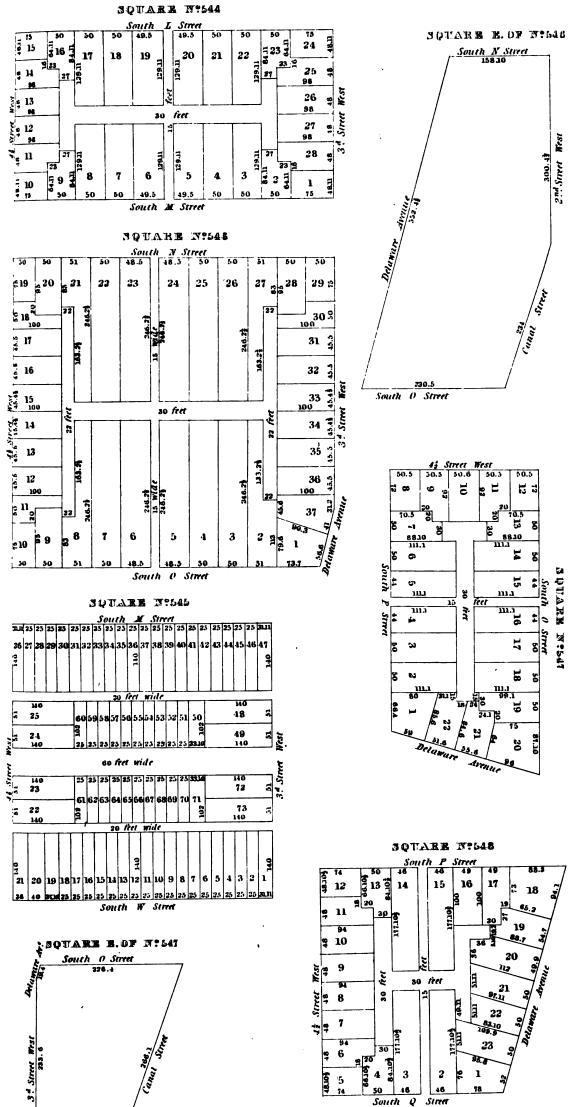




• •



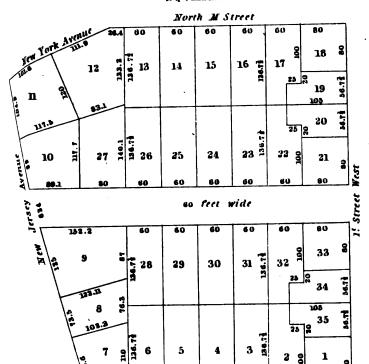
				•
,				
	•			
•				
•				
		•		
	,			
			•	
			,	
•	-			
		1		
	•			
•				
•				-
	· ·			
	•			t
	•			
1				
	,			
		•		
		4		
•				
	•			
				•
•				
	,			•



South P Street

•

SQUARE M?557



SQUARE Nº559 North L Street

8 8

169.30

North L Street

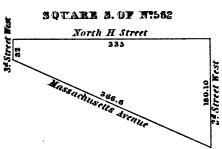
n

no

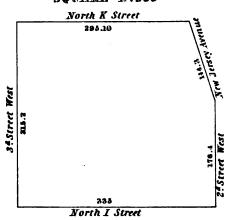
no

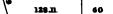
34 Street 1

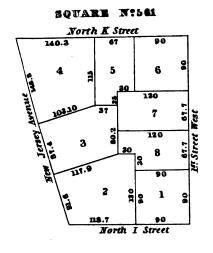
SQUARE M:55B



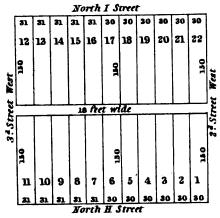


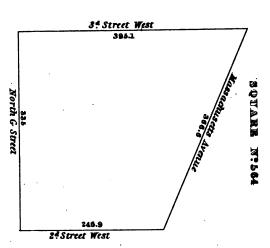


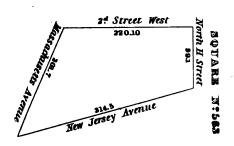




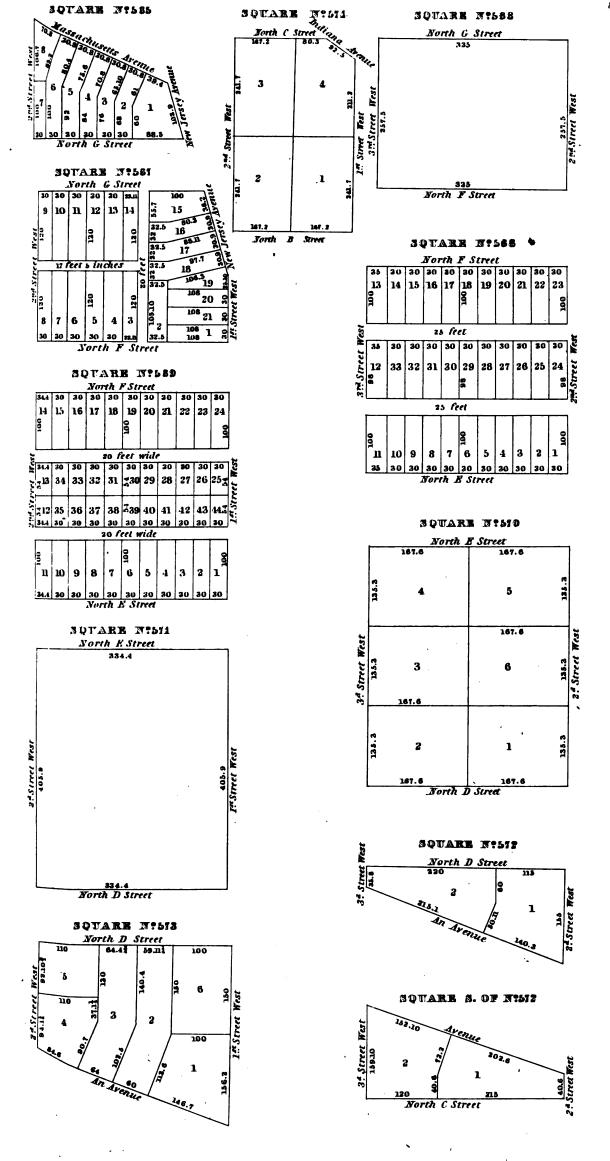




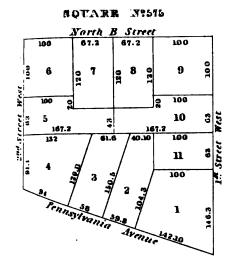


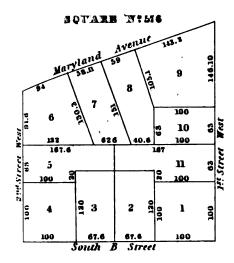


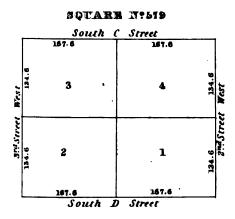
• •

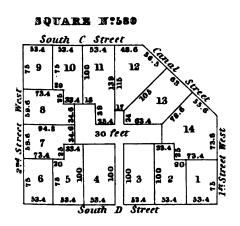


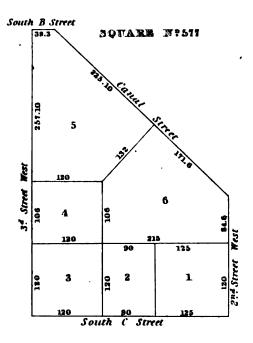
17* · · , •

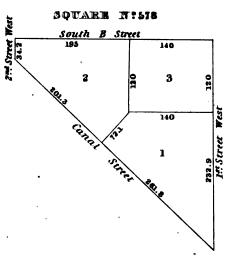


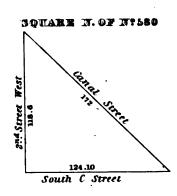


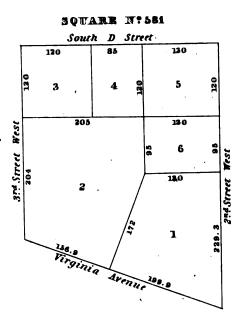




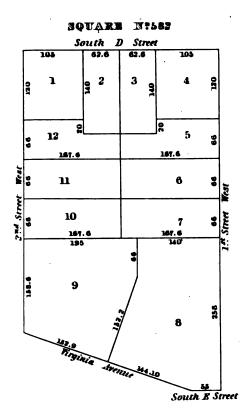


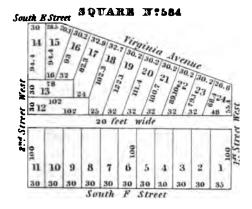


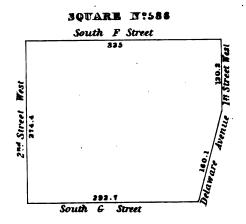


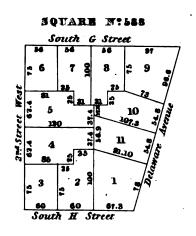


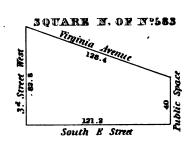
• • • • . .

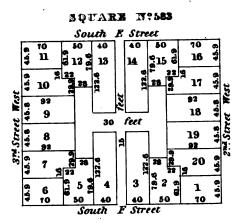


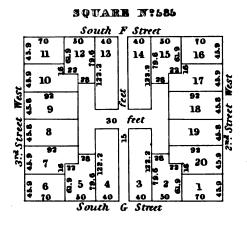


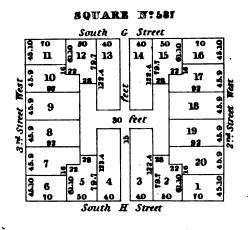


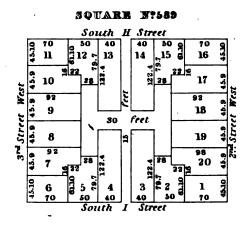




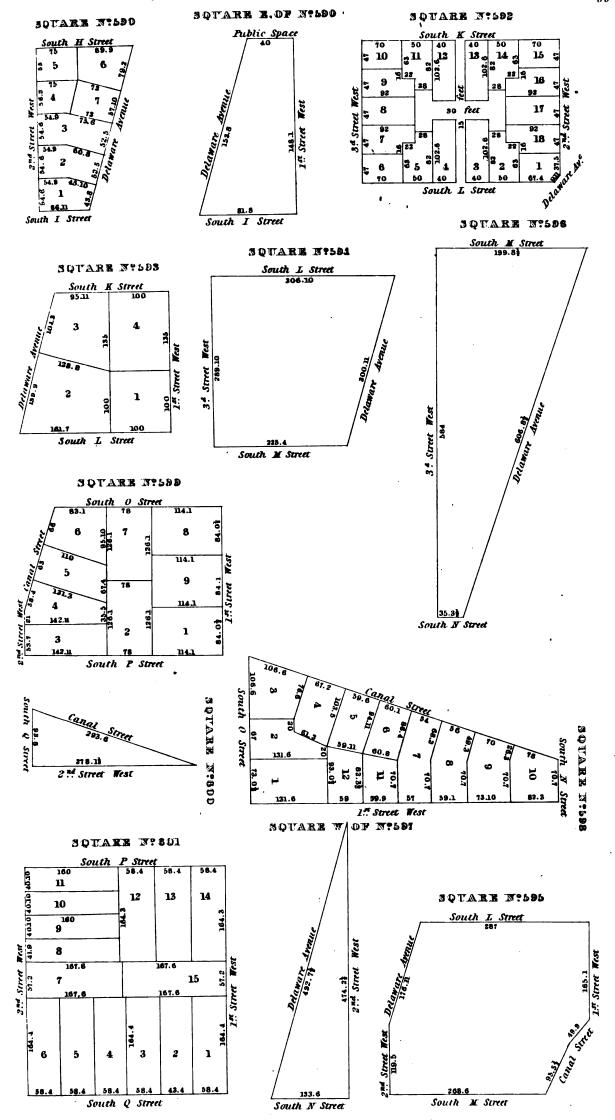




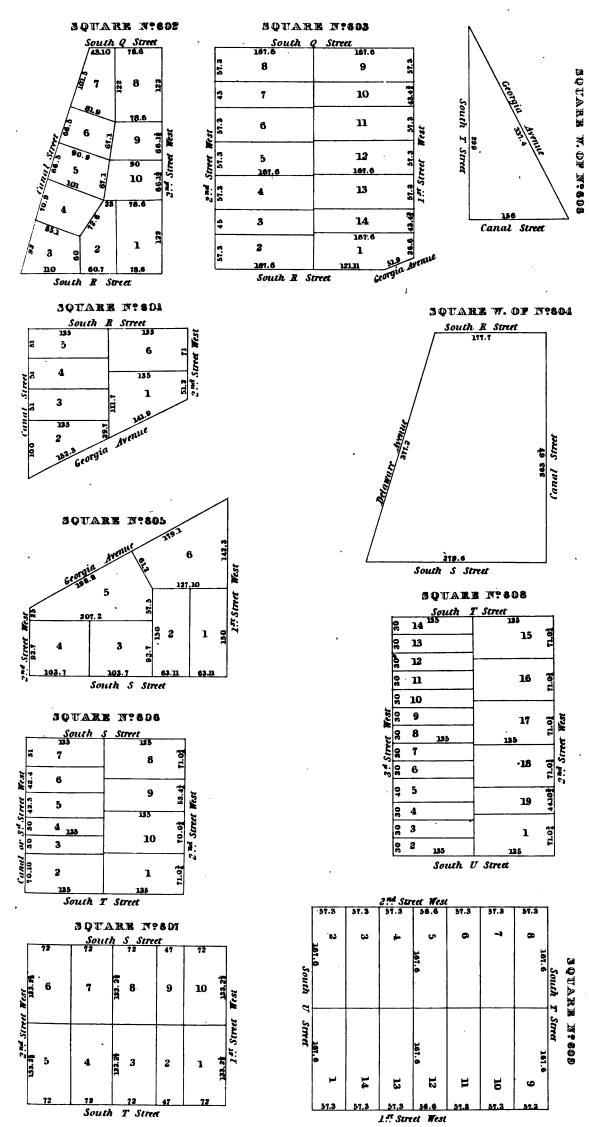




• . · . -.

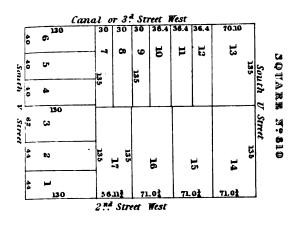


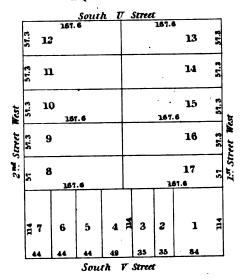




, --

SQUARE Nº611

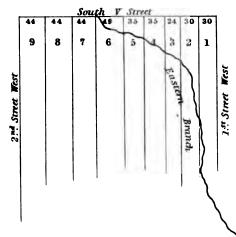




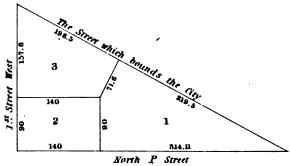
SQUARE M. 615

		S	outh	V Stree	et		
	40	40	40	62	44	44	7
	6	5	4	3	2	1	West
Siree							Streat
Canal							3 44

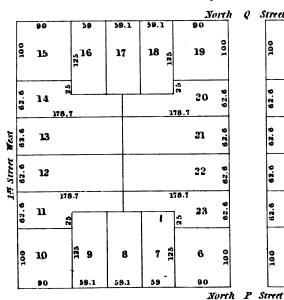


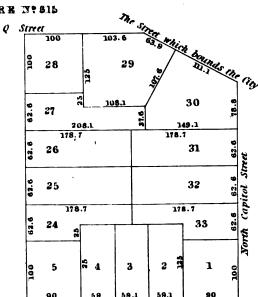






SQUARE M'815



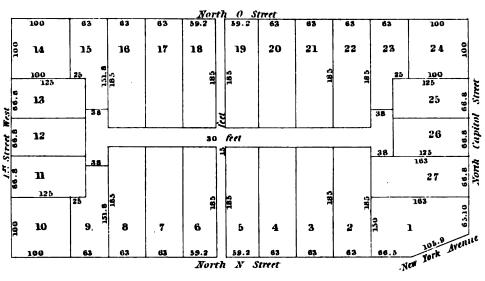


• · • . • •

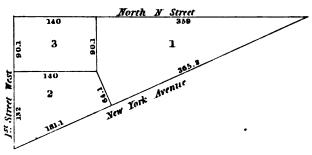
SQUARE 7:316

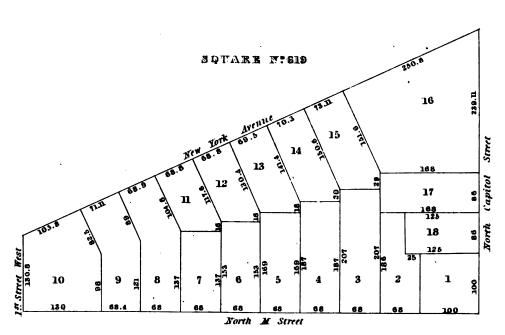
					Nor	th P S	treet						
	100	64	63.9	63. 9	63.9	68.10	63. 9	63. 9	63.9	64	100		
0	14	15	16	17	18	19	20	21	22	23	24	06	
L	125	25			ļ					25		_	re
e eo	13										188 25	9	N Stn
817501	12										26 125	0	Capatol
		25								25	1		€
06	\mathbf{n}	10	9	8	7	6	5	4	3	2	1	90	North
L	100	64	63.9	63.9	63.9	63.10	63.10	63. 9	63. 9	64	100		
						h () .		.	1,	1			

SQUARE Nº 817



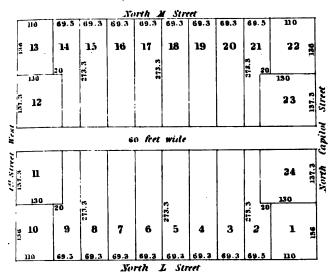


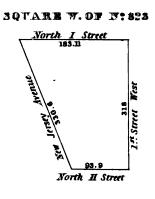




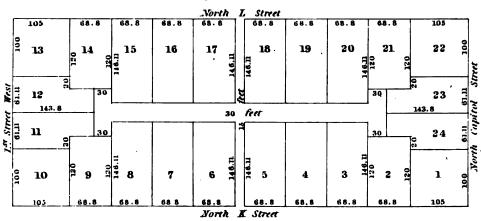
							•		
		·						•	
			•					•	
•			•					·	
								,	
					,				
		-							
•					•				
	•					,		·	
					i				
								•	
							,		
,	•				·				
								,	
	•							•	
				•		•		•	

SQUARR M: 820





SQUARE M: 621



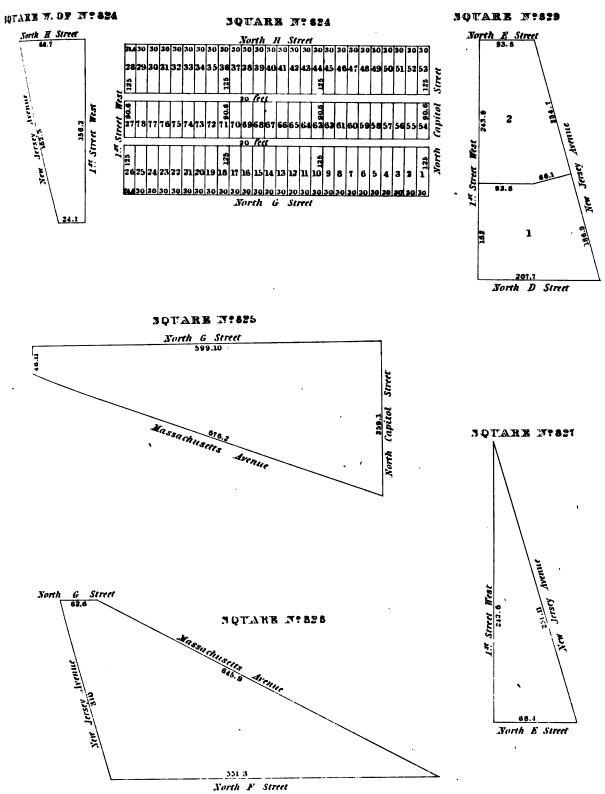
SQUARE N:622

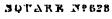
24.4	30	30	30	30	30	30	30	30	30	30	30	<i>h 1</i>	30		30	30	30	30	30	30	30	30	30	30	30
27	28	29	30	31	32	33	34 9.21	35	36	37	38	39	40	41	42	43	44	45	46	47	48	49	50	51	52
									2	o fee	et 2	in	ches												
26 27.0	25	24	23	22	21	20	9 7 19	18	17	16	15	14	13	12	11	10	9	8	7	6	5	4	3	2	1
		1			l		i	1	1		1	30	ı		1	j	20	30	30	30	30	20	30	30	30

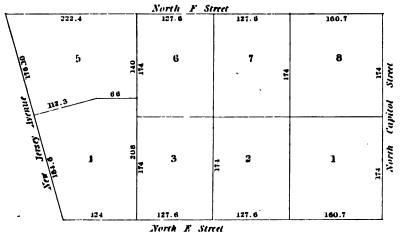
SQUARE Nº 828

				0		20	30	20	30	30	<i>30</i>	30	30		30	30	30	30	30	30	30	30	30	30	244
30	30	30	30	30	30	30		30	30	30	30	00		-										١.	
27	28	29	30	31	32	33	34	35	36	37	38	39	40	41	42	43	44	45	46	47	48	49	50	51	52
149								149							41										149
	L	l 	L	L	I		L	L	I	L	20 /	feet	 		 	 	L								
								149							97										84.
149		1.00	23	22	21	20	19	18	17	16	15	14	13	12	n	10	9	8	7	6	5	4	3	2	1
26	25	24		1	1	l		1	1	1	1	i i	1			1	ı		1	1		1	1	1	ľ

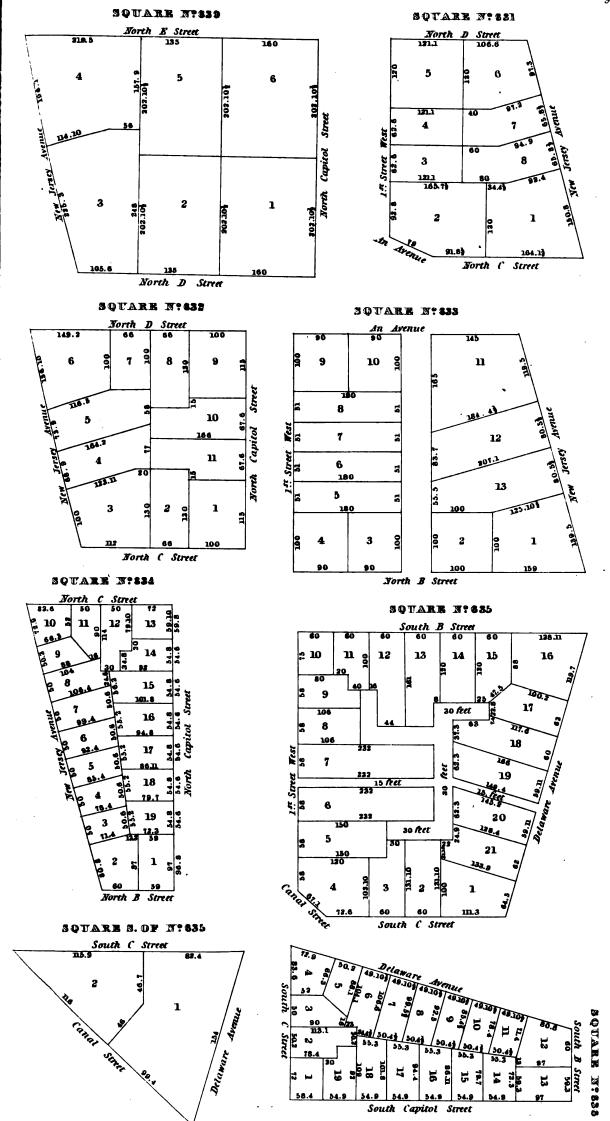
· .




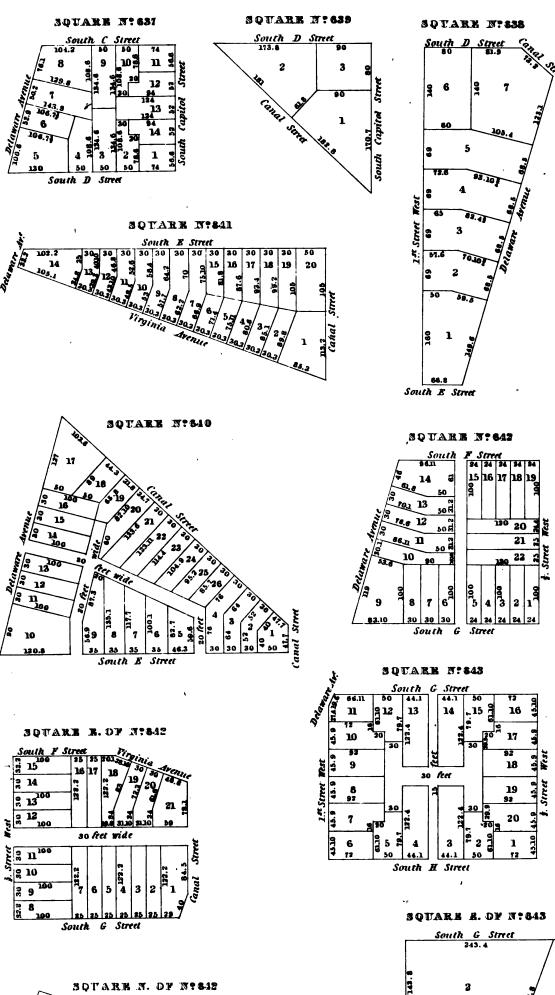


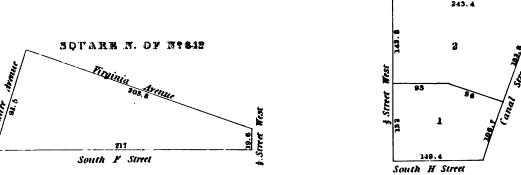


•

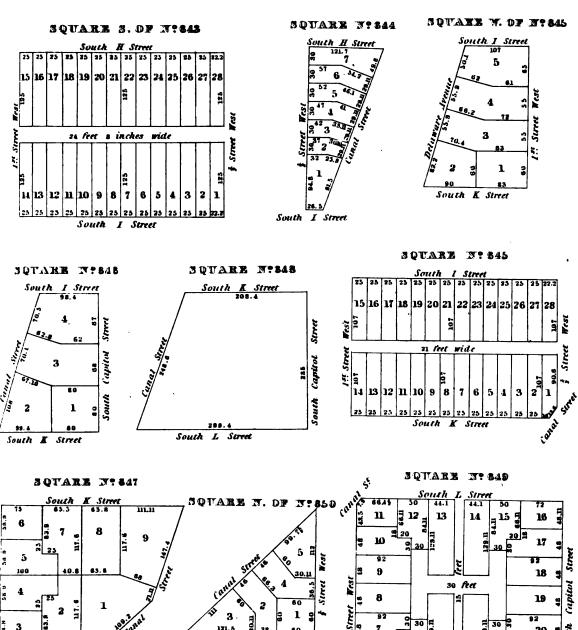




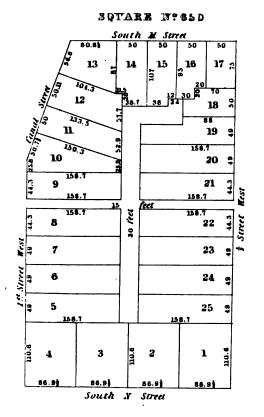




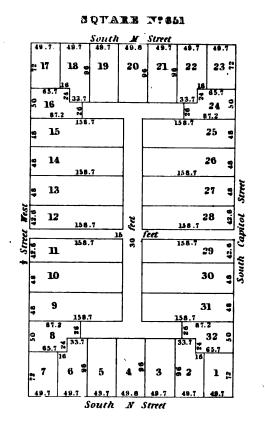
·




South M Street



L Street



South



SQUARE N: 552

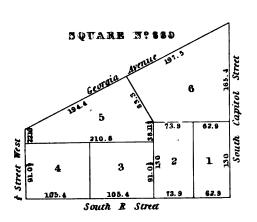
		South 2 13.7	V Street		
		173.7	173.7		
	25	n	12	55.3	
	2 3. 3.	10	13	23.2	
	25.3 25.2 bs 3	9	14	35.3	,
	8 P. 3	8	15	55.3	
rest	55.2	7	16	55.3	Test
		173.7	173.7		-
ire	6.64	6	17	35.3	STreet
1. Sirec West	56.3	5	18	55.3	3:
	\$5.3	4	19	55.3	
	\$5.3	3	20	55.3	
	55.3	2	1	55.3	
	^	173.7	. 173.7	^	
			O Street		

SQUARE Nº654

	35.3	South 133.7 6	0 Street 173.7 7	55.3
West	_	5	8	55.3 Test
18' Street		4	9	Street 1
25.5	31.2	3	10	21 5 S
	55.3	2 173.7	1 173.7	55.3
			P Street	

SOVARE Nº 656

		DALBE	. A: 696	
		South	P Street	
55.3	8	173.7	113.7	55.3
58.3	7		10	55.3
58.3	6		11	55.3
1. Street West 5.3 54.3 55.	5	173.7	173.7	3 54.3
55.3	4		13	55.3
55.3	3		14	55.3
55.3	2	173.7	1 173. 7	53.3
h		South	O Street	




SQUARE Nº853

		<u>South</u> .	Y Street		
	55.3	173.7	173.7 n	55.38	
	80.5	9	12	55.3	
	•		13	40	
	55.3	8	14	0.5	7
بر	55.3	7	15	55.3 40.5	Stre
Street West	55.3	173.7 6	173.7	55.3	South Capital Street
+ ST	\$ 5.3	5	17	55.3	South
,	55.3	4	. 18	35 35	
	\$5.3	3	19	55.3	
	55.3	2	173.7	53.3	
		South	0 Street		

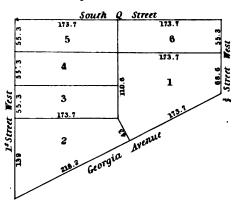
SQUARE Nº 866

	173.7	173.7	
55.3	6	7	55.3
55.3	Б	8	55.3
	113.7	173.7	
5.5.8	4	9	55.3
28.5	3	10	
57.3	2	1	57.3 29
6	173.7	173.7	

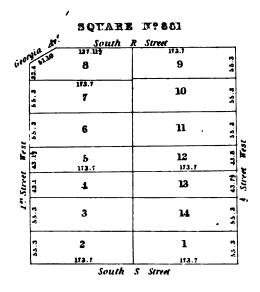
SQUARE Nº 651

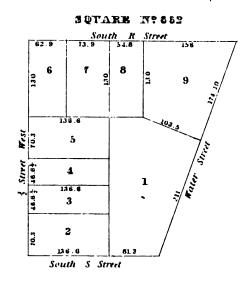


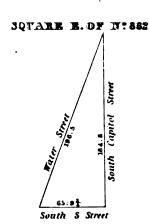
SQUARE N:658

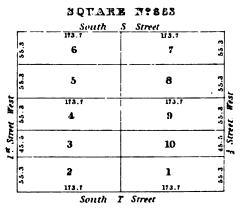


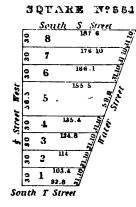
,



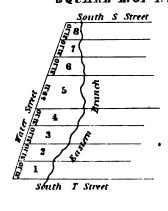


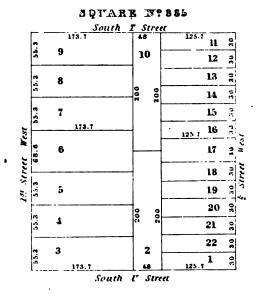


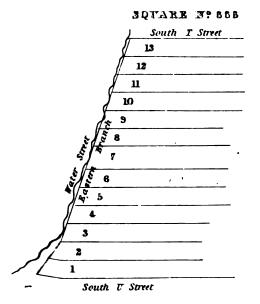


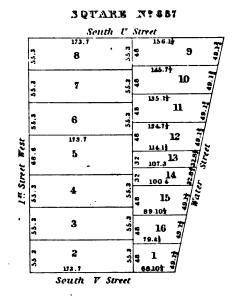


SQUARE E.OF Nº884

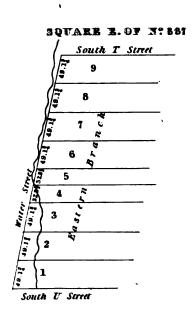


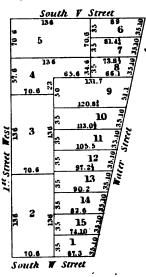


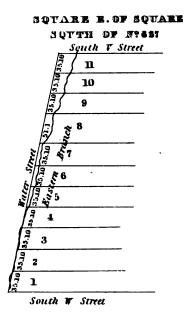


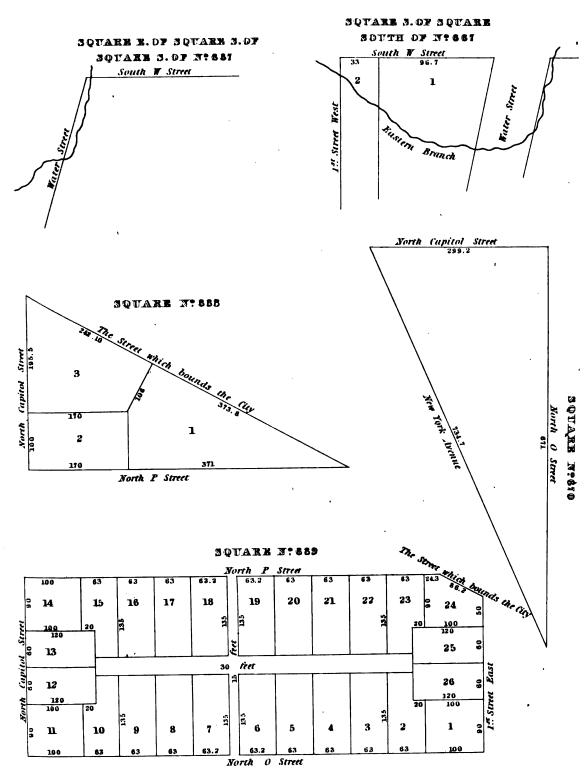


SQUARE S. DY Nº887

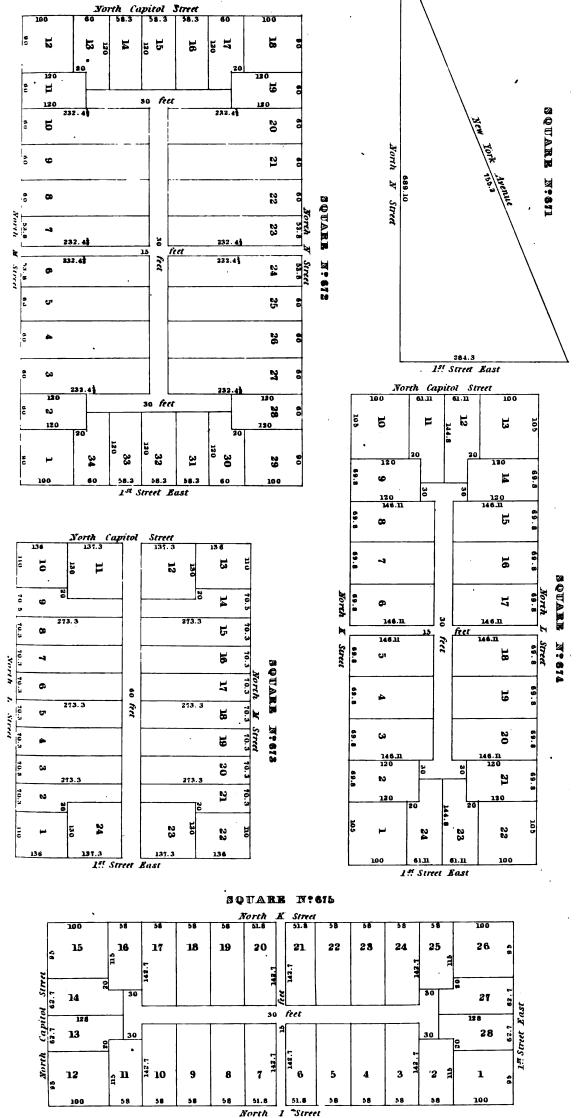






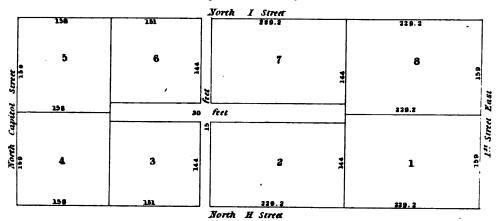




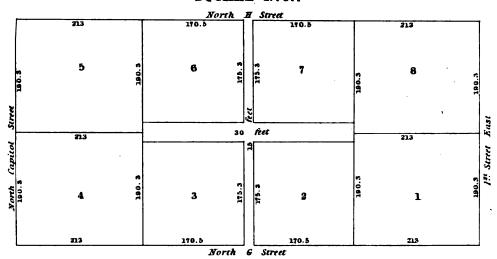


• .

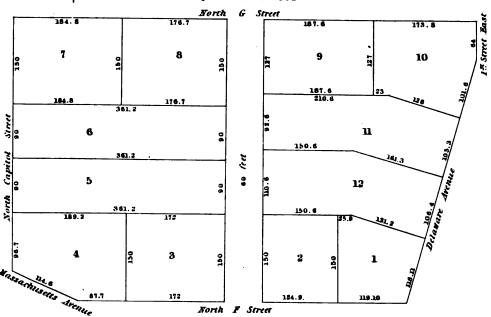
SQUARE Nº 616

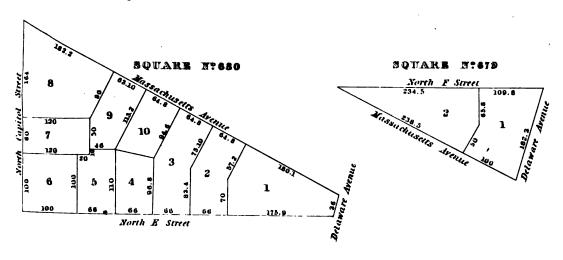


SQUARE Nº611

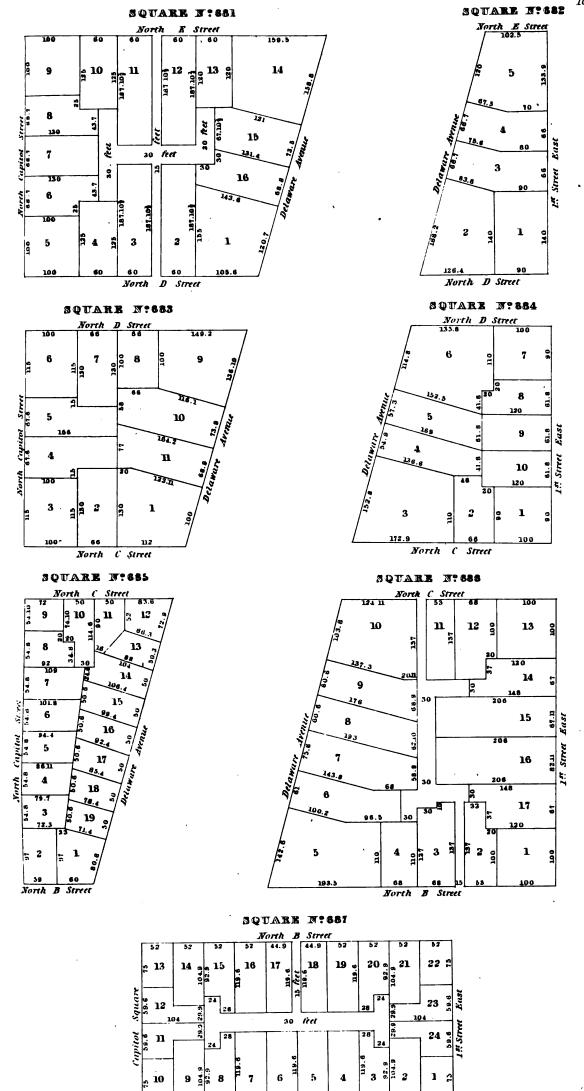


SQUARE N:618



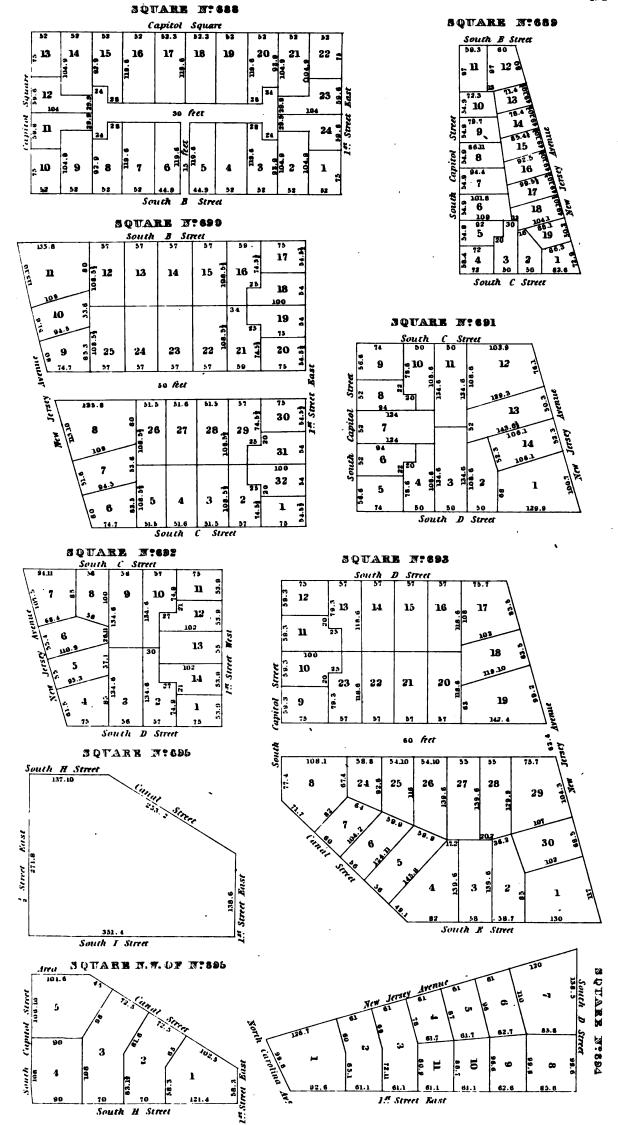


. • -

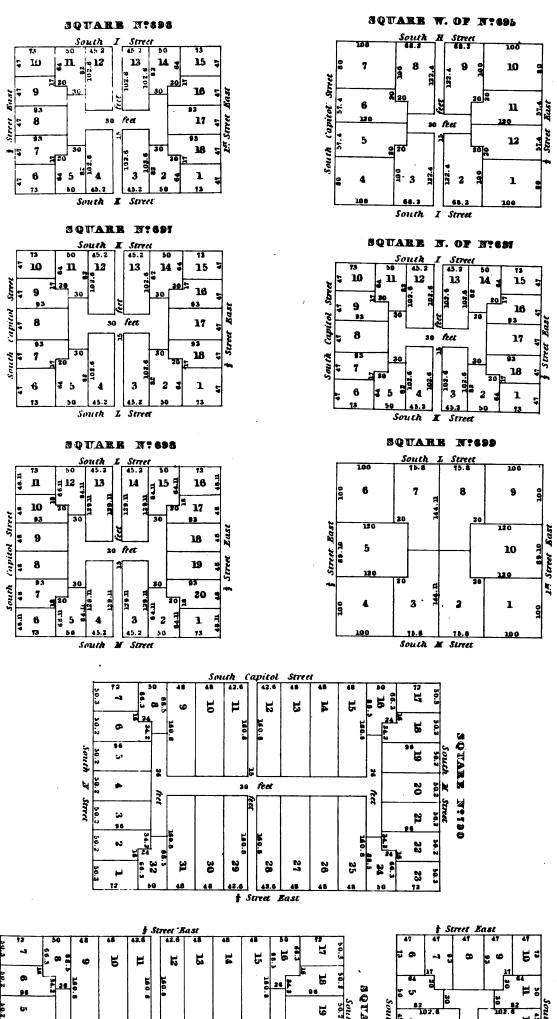


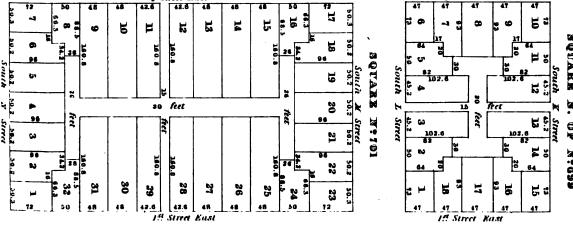
Capitol Square

. • . . •









				,
	•			
·				
	ı			
				,
			. '	
	,			
	•	,		
·				
				•
·				
				•

SQUARB Nº102

115. 6 IL	178.8	
	12	34.9
10	13	34.7
9	14	36.7
8	15	. 17
175.8	175.6	
7	16	34.1
6	17	54.7
5	. 18	34.7
175.6	175.8	
4	19	34.7
3	20	54.7
2	1	34.1
175.8	175.8	_ ^
	9 8 175.8 7 6 5 175.8 4 3	9 14 8 15 175.8 175.8 7 16 8 17 5 18 175.8 4 19 3 20 2 1 175.8 175.8

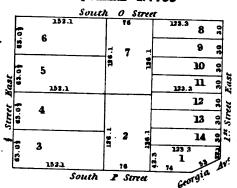
SQUARE Nº108

	8.4	39 1	outh .	N Street	38	68.4	\neg
140.6	9	10	n	12	13	14	140.6
54.7	8	175.6		1	35.6 15		7.
54.1	7	•			16		54.7
54.7	6				17		54.7
54.7 54.7	5	175.	8		18		54.1
5.4.7	4				19		54.7
54.7	3				20		54.7
54.7	3	175.8			1 115.8		54.7

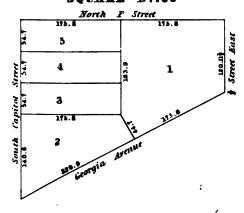
SQUARE Nº104

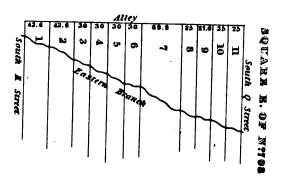
		South of	195.8	\neg
4.4	6		7.	4.4
ores	5		8	97.52
D4.7	4	173.6	175.8	34.7
B4.1	3		10	34.7
54.1	2	175.8	1118.8	34.7

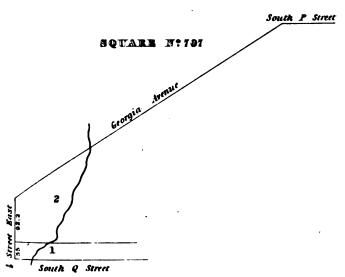
SQUARE Nº105

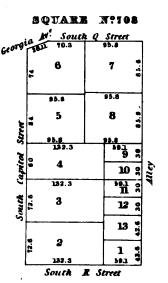


SOUARE Nº106

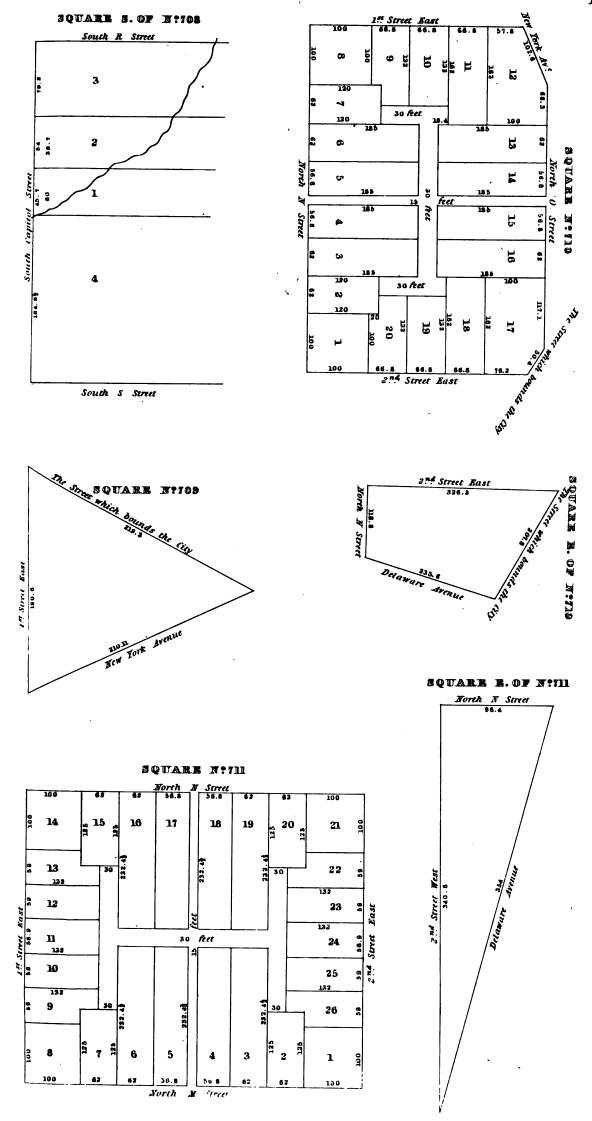




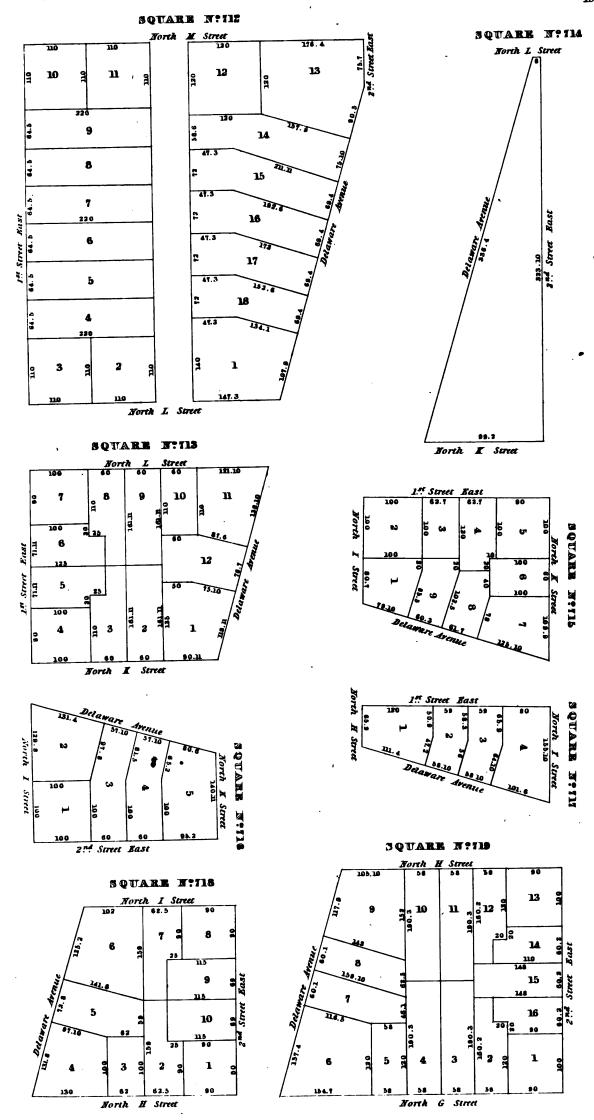





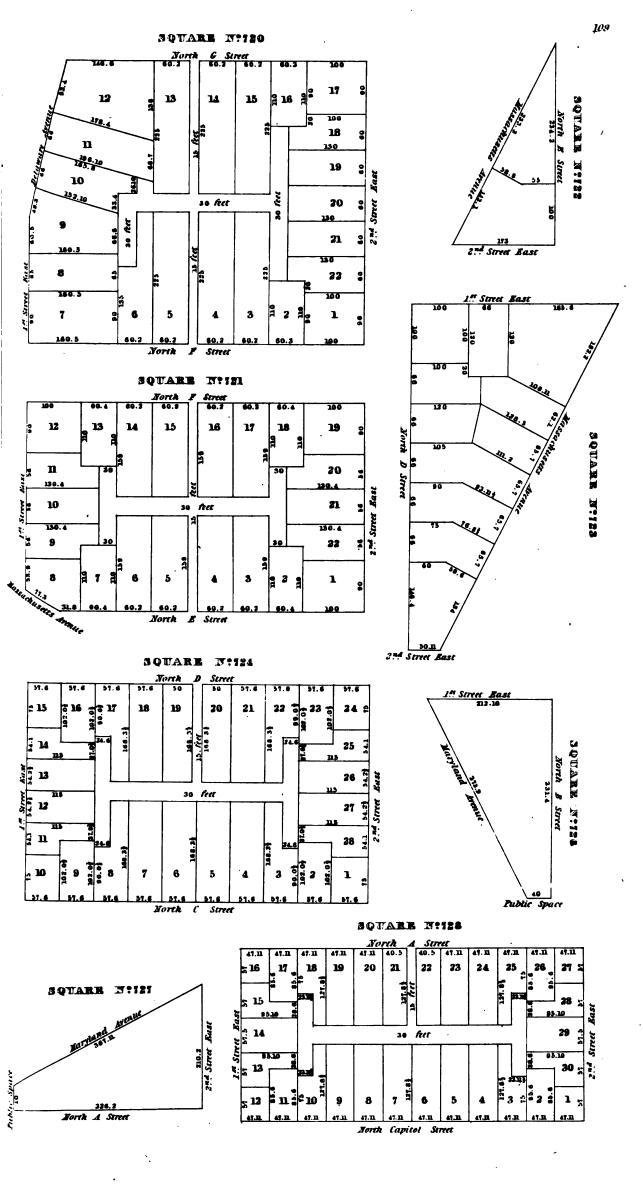


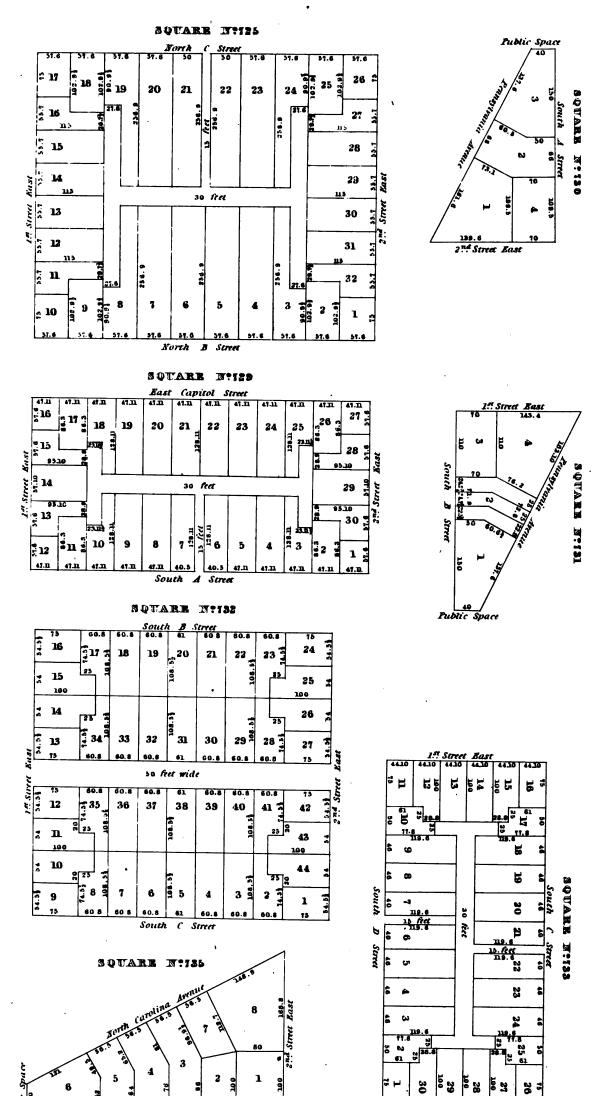


·			·		
	,			•	•
•					
·		•			
				·	
	٠.				,







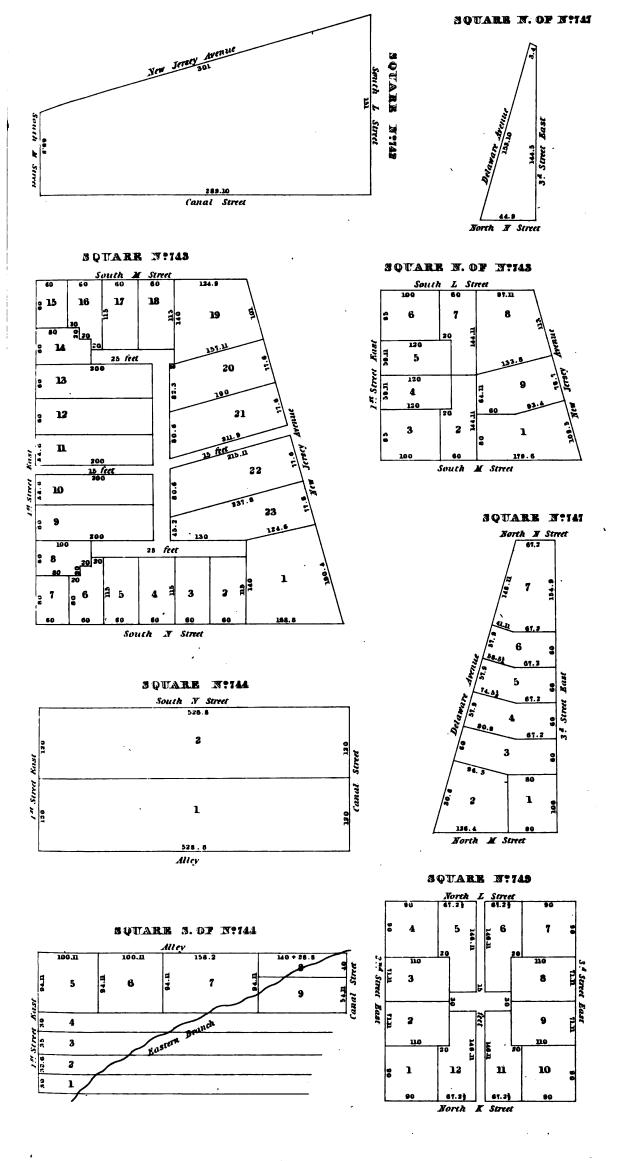


South

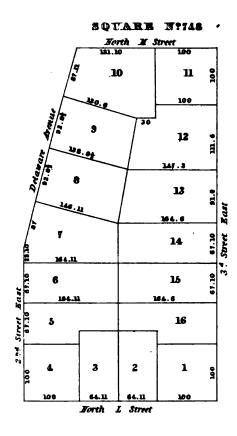
E Street

2. Street Bast

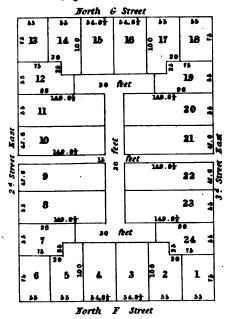
. • ·



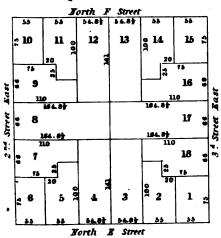
• .



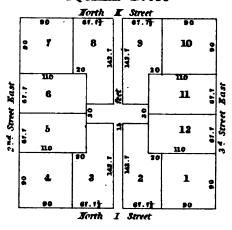
SQUARE Nº753



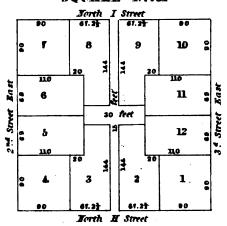
SQUARE N:754



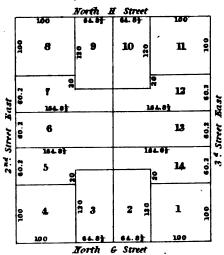


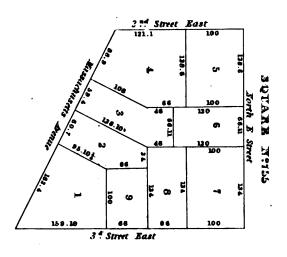


SQUARE Nº751

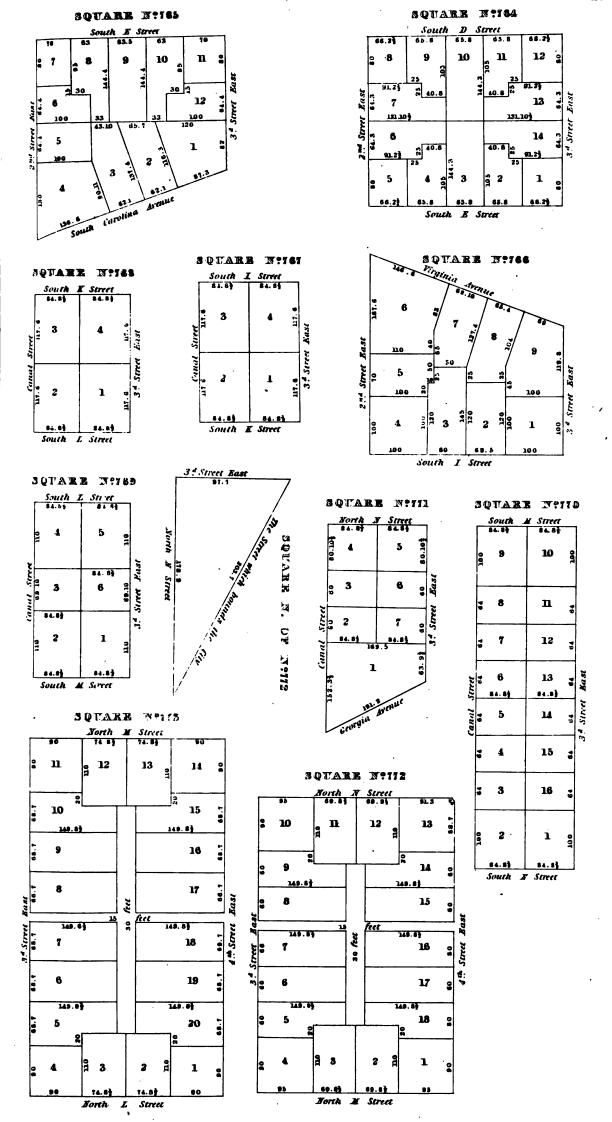


SQUARE Nº752

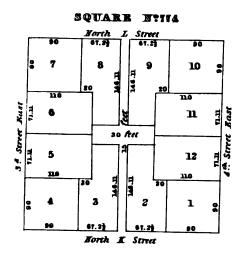


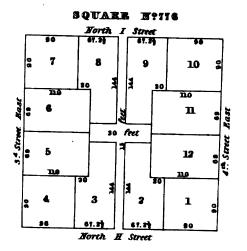


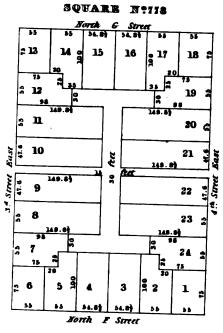
		•			
		,			
	•				
	·				
			•		
				•	
	,				
			•	,	
	·				
				•	
-		•			
			,		
			•		
			•		
			•		
	•				
			`		
					•
	•				
	•				
				•	
	•				
					٠
		•			
	,				i
-					
. •		•			
					ı

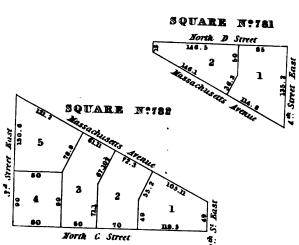


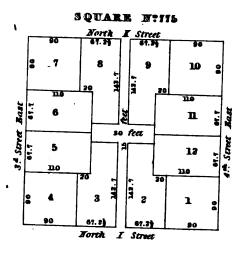
• .

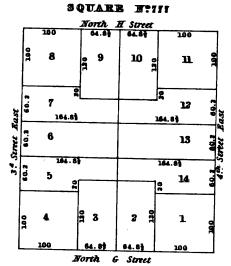


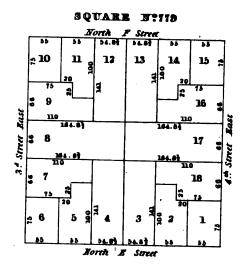


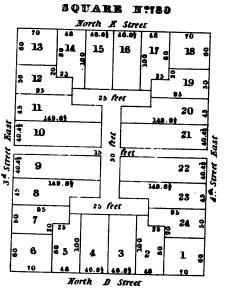




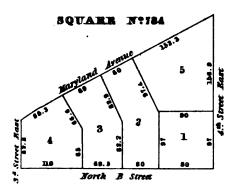


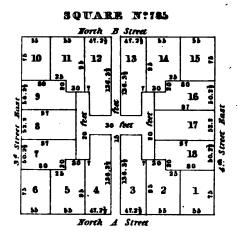


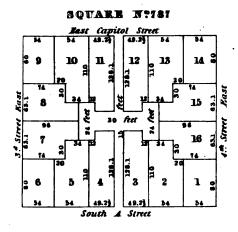


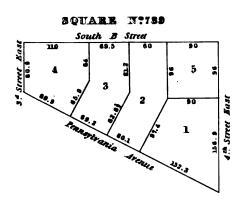


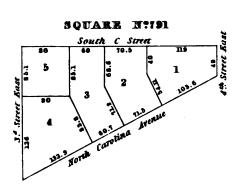
• •

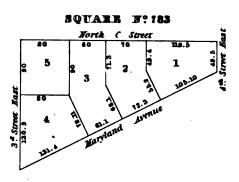


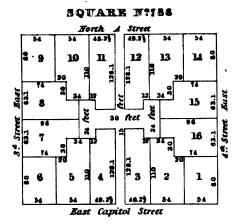


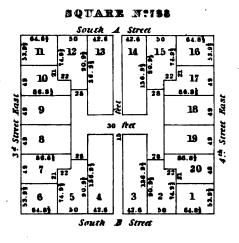


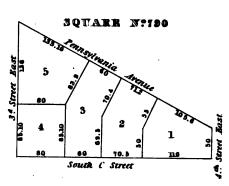


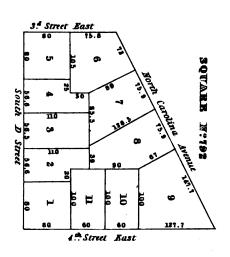


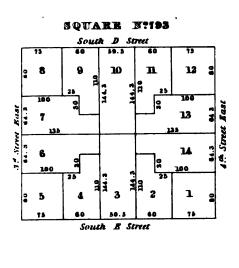


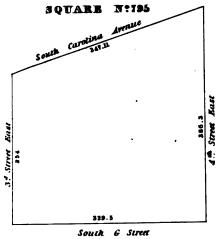


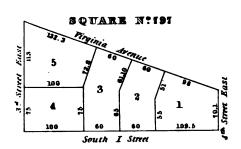


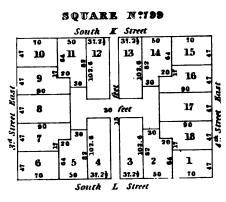


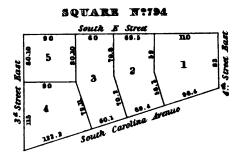


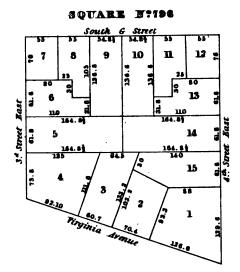


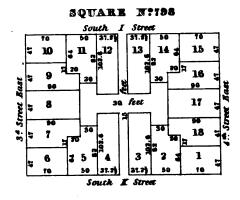


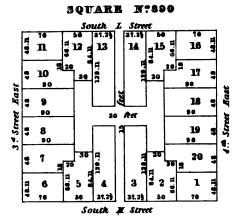


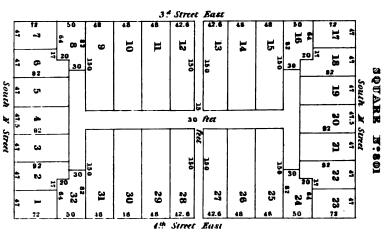




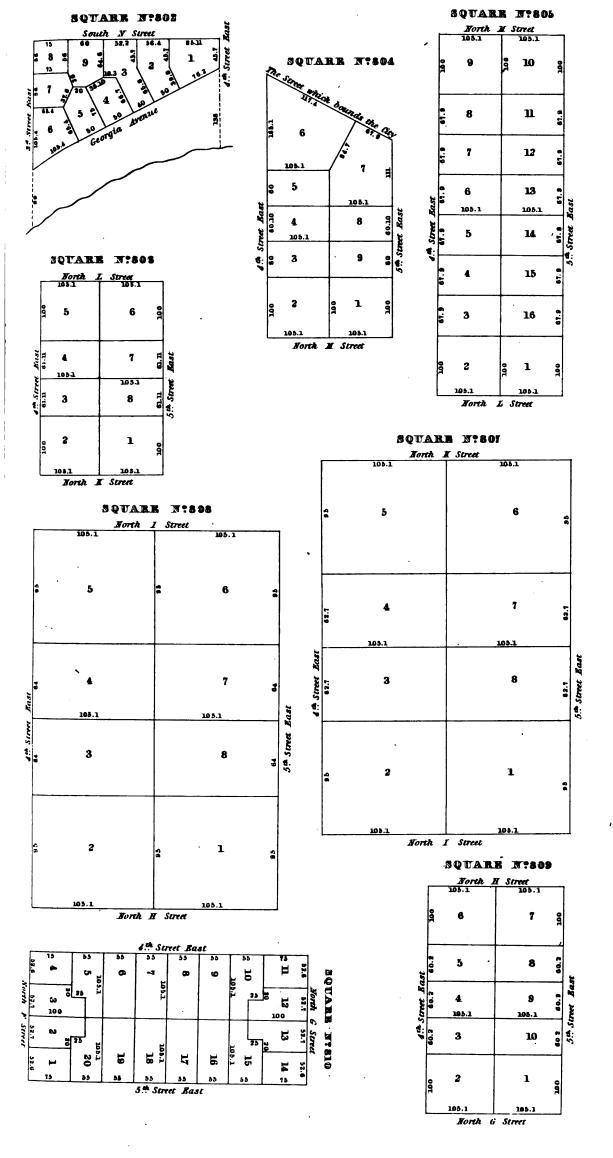




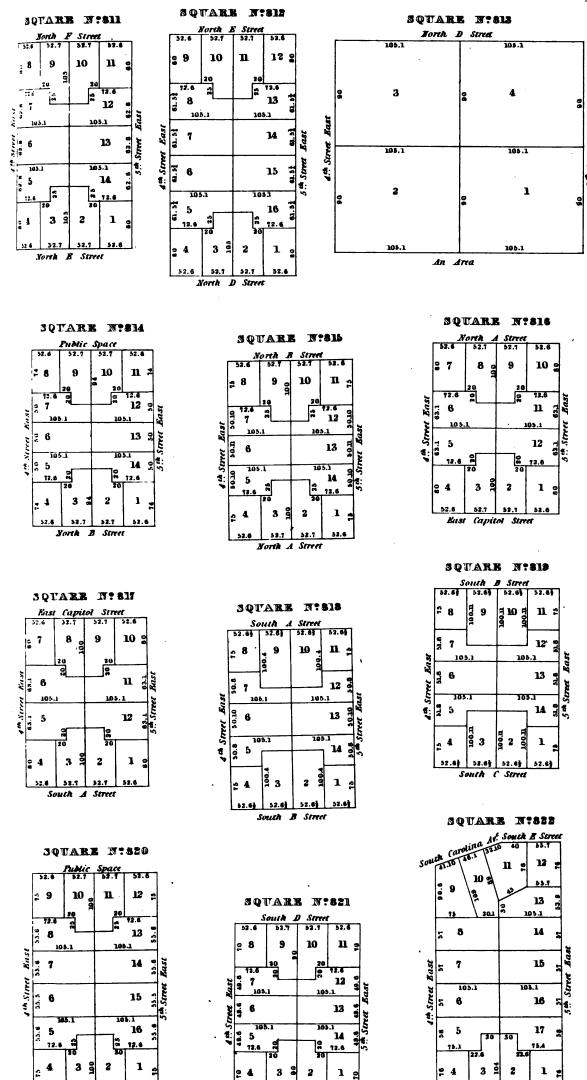




-.



• • . •



52.7

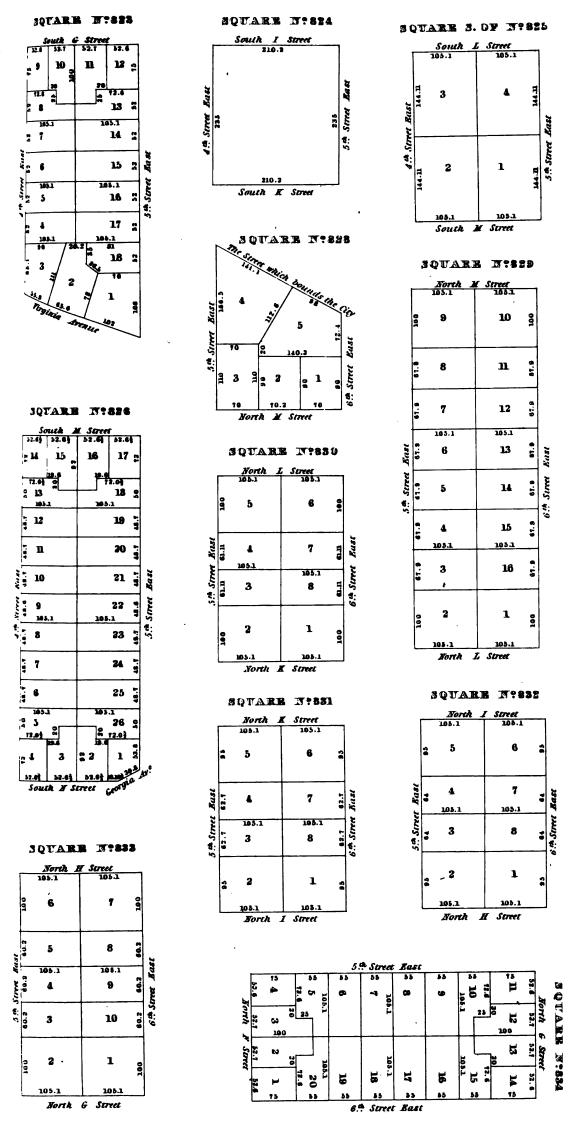
South E Street

South D Street

52.7

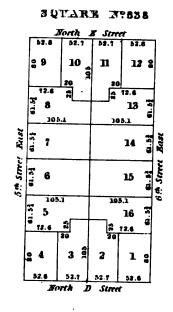
South G Street

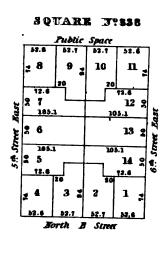
_

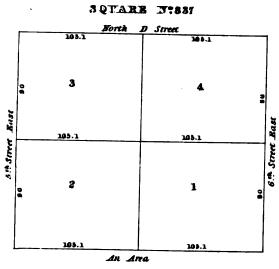


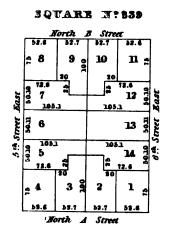
• · · :

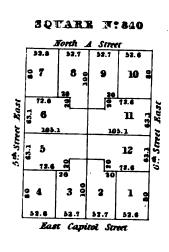
SQUARE Nº835 28 9 10 72 6 9 29 7 12 Street Rust 53.8 62.6 13 Street 5.4 5 2 4 1 Yorth E Street

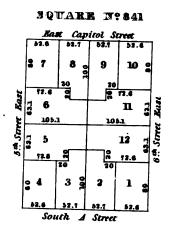


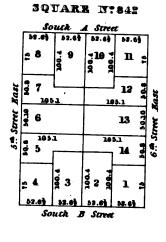




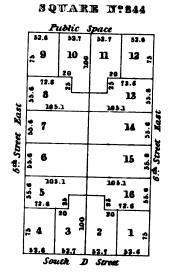


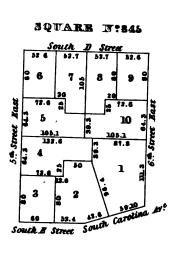






SQUARE N:843									
	South B Street								
	52.6	52.6	52.6	52.63]				
fast	2 8	1001 1001 1001	10 g	ne					
	9 7 g 101		105.	East					
5th Sime Base	4 6								
1:	9 2 105	.1	105	Sa					
ç	. 5			14 2	6.th Street				
	2 4	# 3 9 3	H 29 91	1 2					
	52.6	52.64	52.6	32.64					
Public Square									



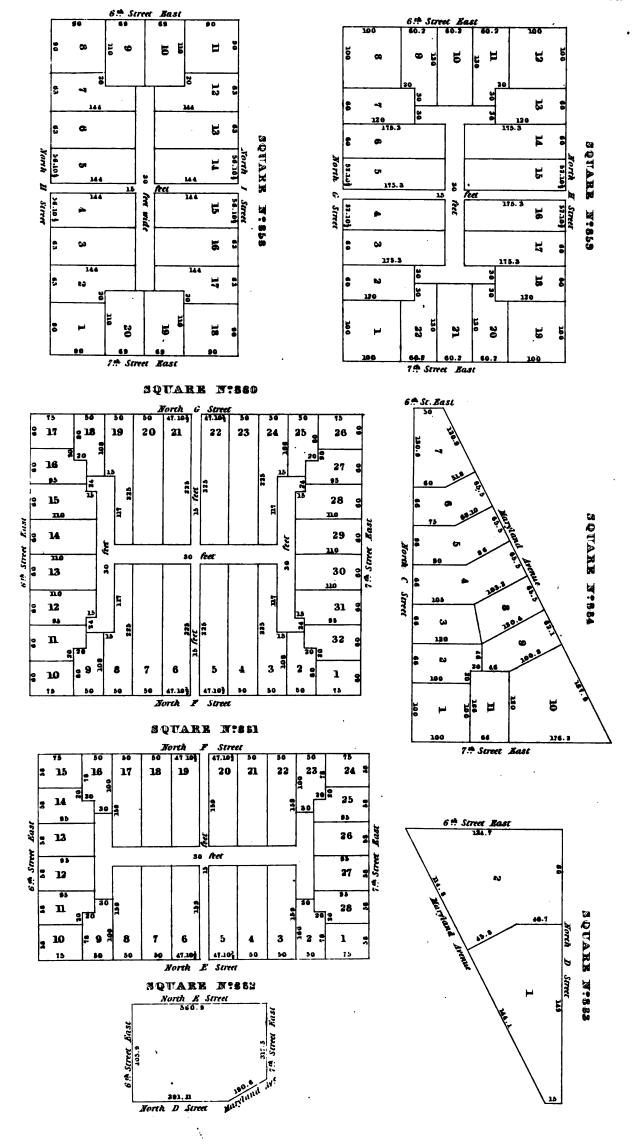


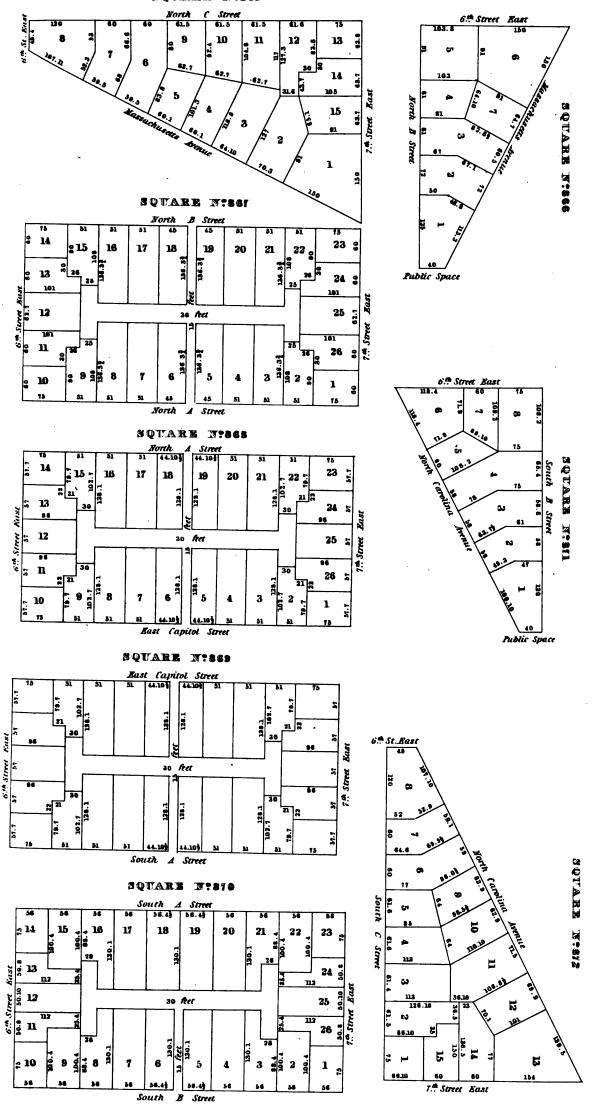


SQUARE Nº858

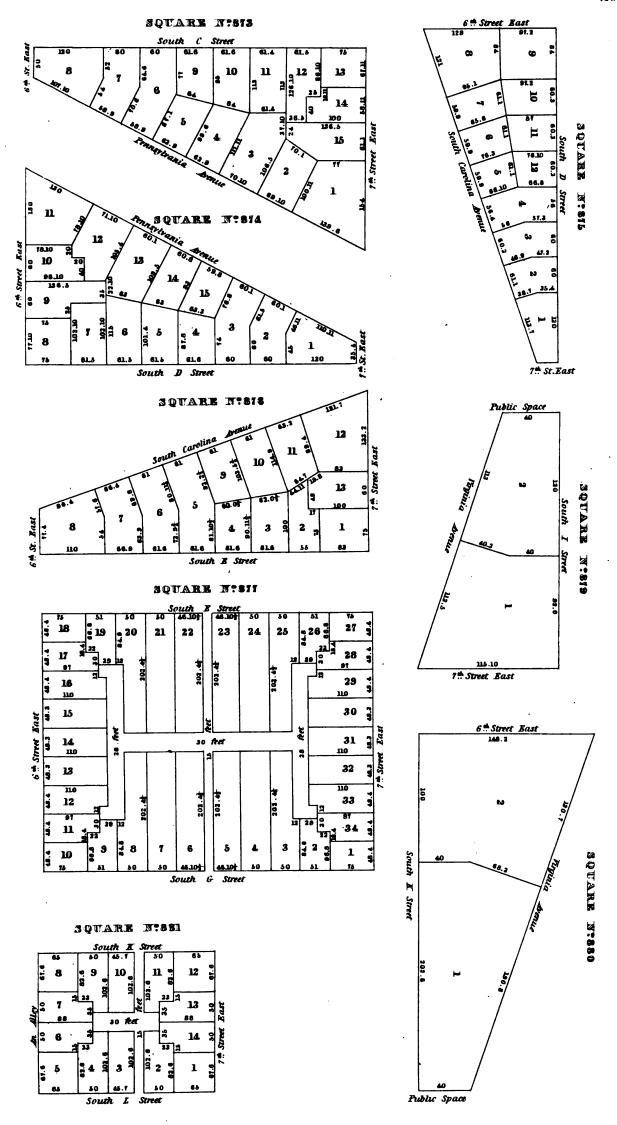
Bit Street

									· .
				·					
					`				•
`		•							
	•								
			•						
	,								
									-
								•	
	-					•			
	,					,			
,									
							·		
		·	•						
				,					
				•					

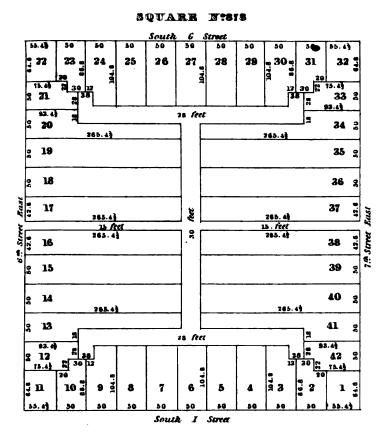




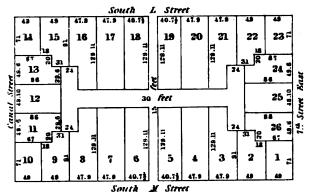
.



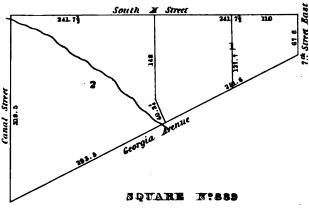
•				,
			·	
				,
	•			
	,			
				1
•	•			
	_			
	•			
٠				
1			•	
				ı
				•
		4		
	•	•		
			1	
•				
		•		
		•		
,				
•	•			
			,	
-				
		•		
			•	
•				
	-			
•				

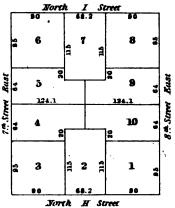



SQUARE N:882

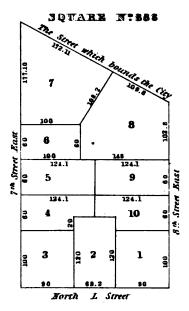


AQUARE M:863

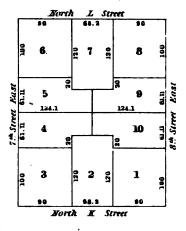




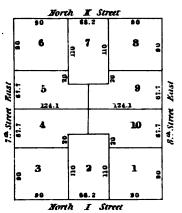




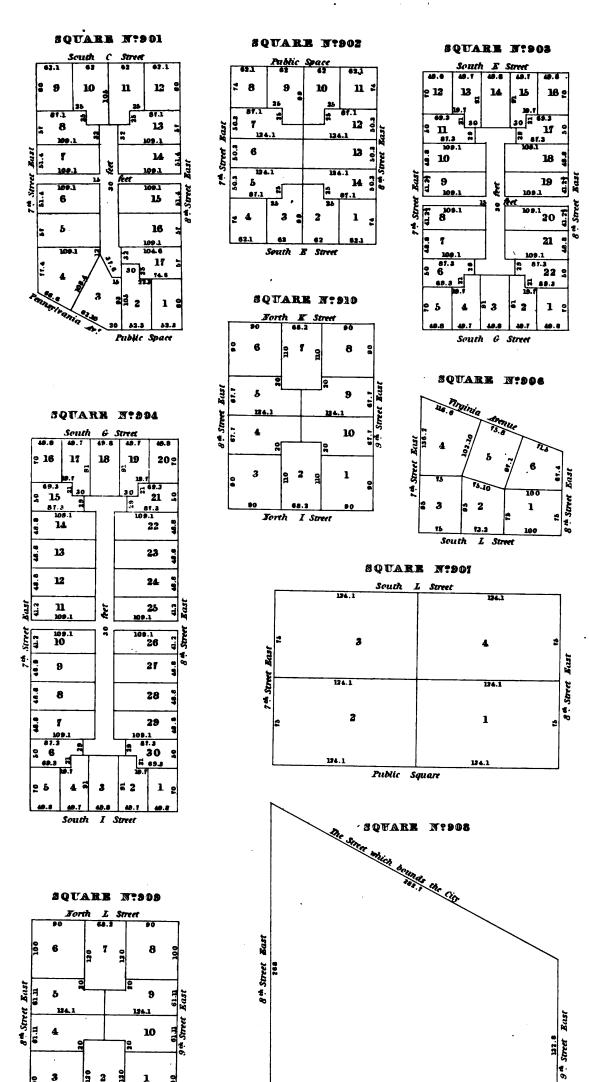




SQUARE Nº888



			•		•				
							_	•	
									•
									,
					•				
•									
						,			
	•								
		,							
•									
	•								
									•
	•	·							
					`		•		
		-							
		,							
	•								
		-		,					
				•				•	
				•					
	•								
•									
		•							
	•						•	•	
	•	•					,		
	•								



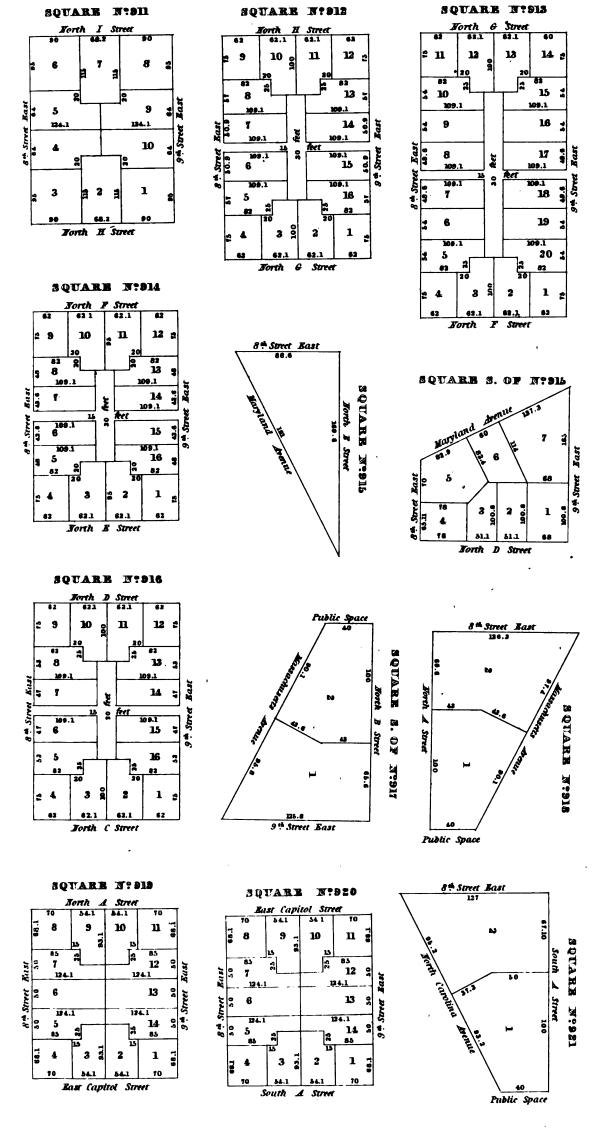
North L Street


1

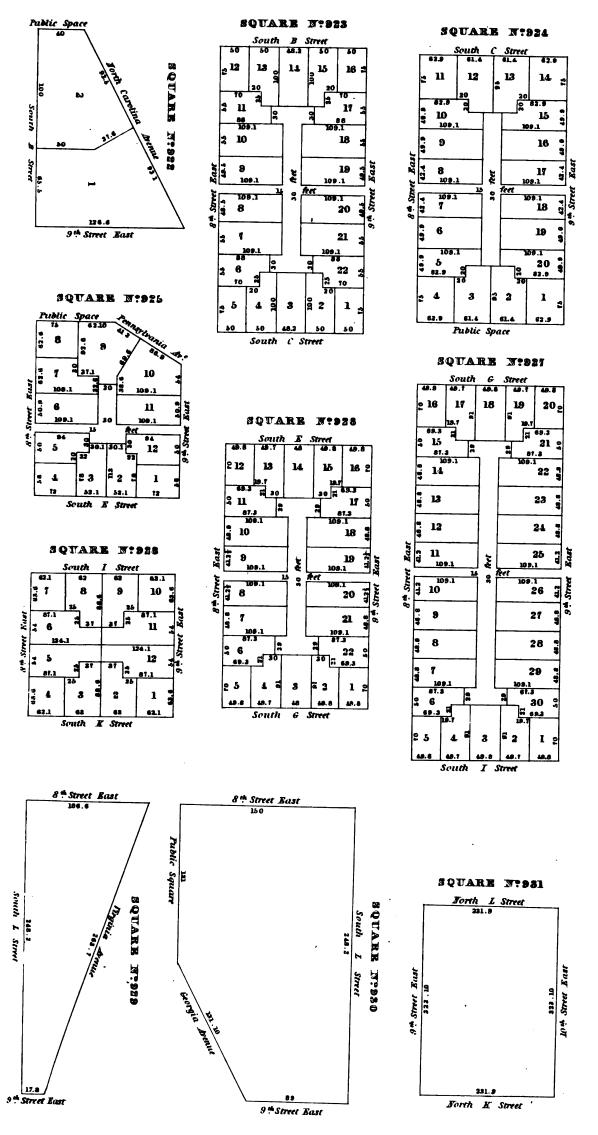
K Street

Forth

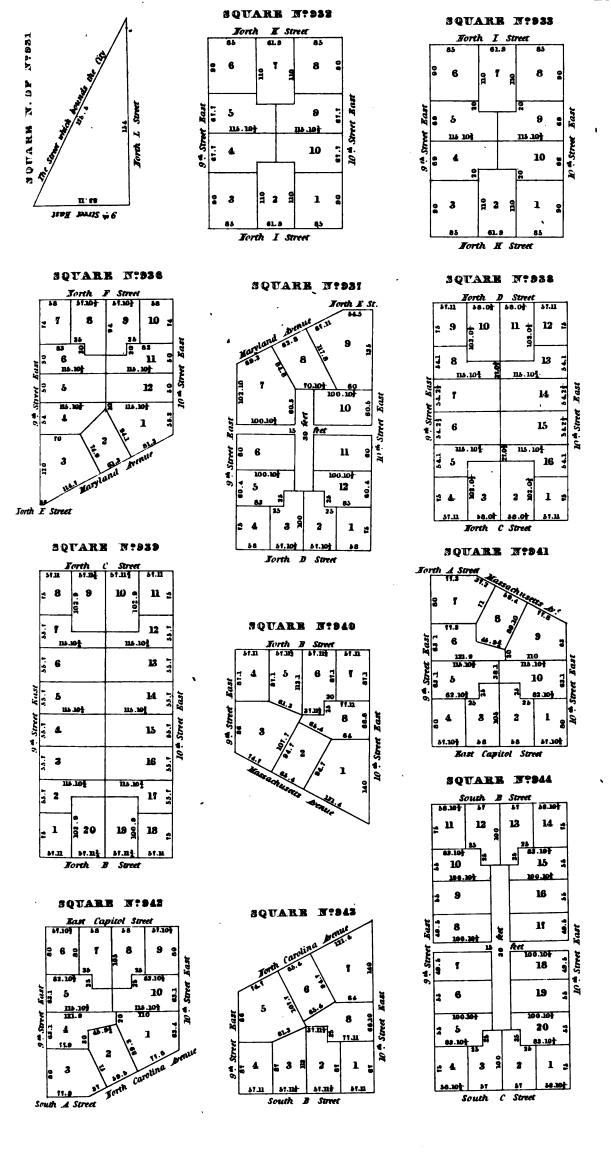
. , -



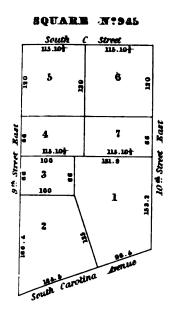


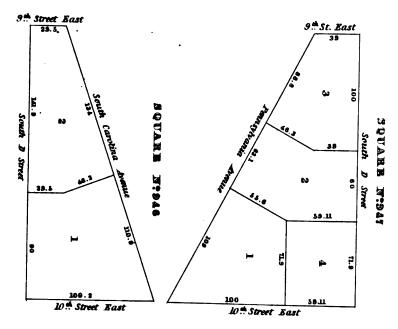


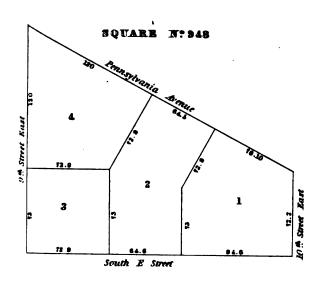
,

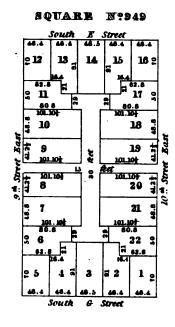


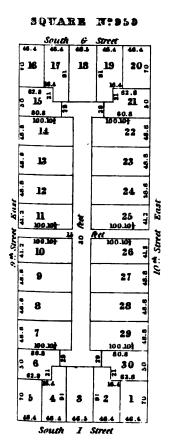
T

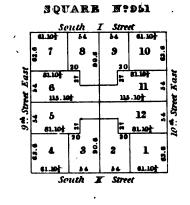


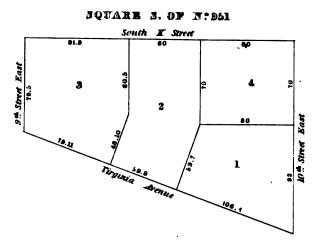




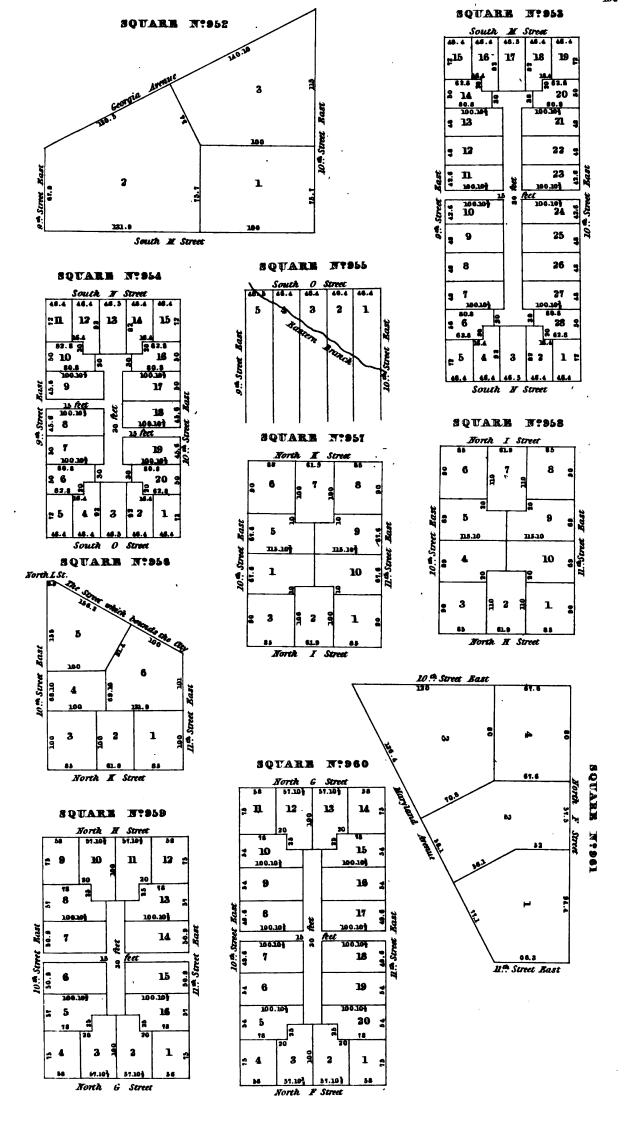




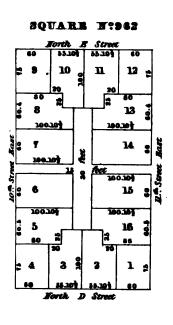


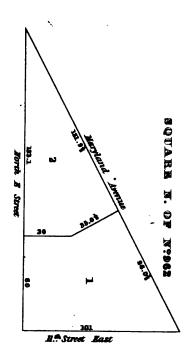


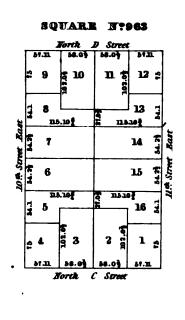
• .

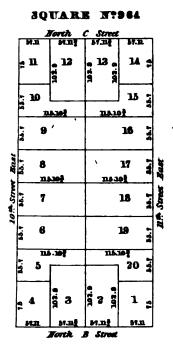


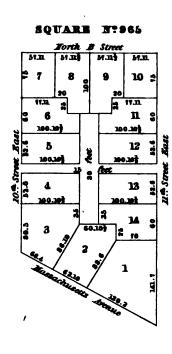
	•	
•		i
,		
•		i
	•	
	•	
	ı	
		1
,		
,		
,		
	•	
	•	
•		!
•	•	
•		
		ı
		- 1

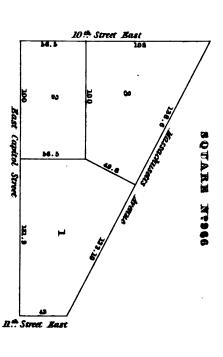


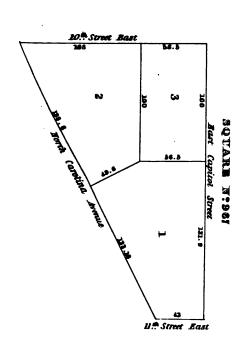


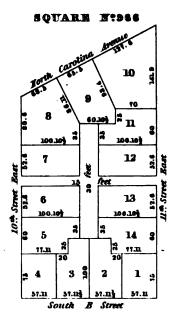


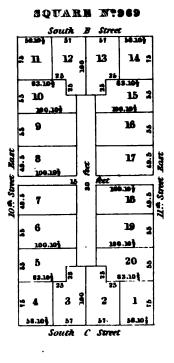




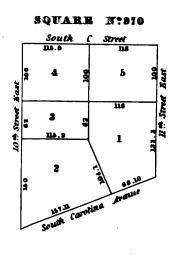


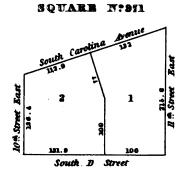


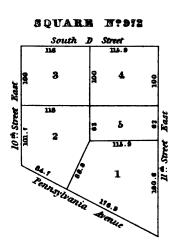


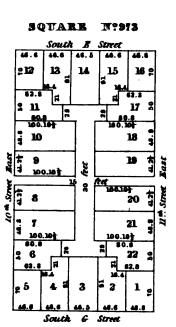


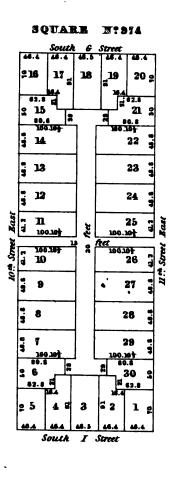
· · • . . . •

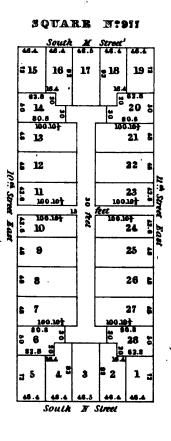


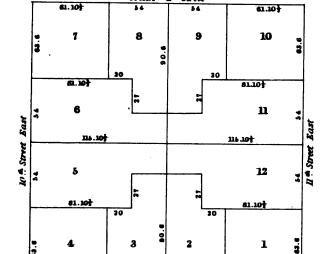










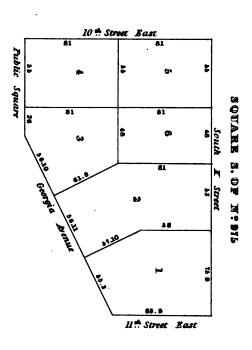


South K Street

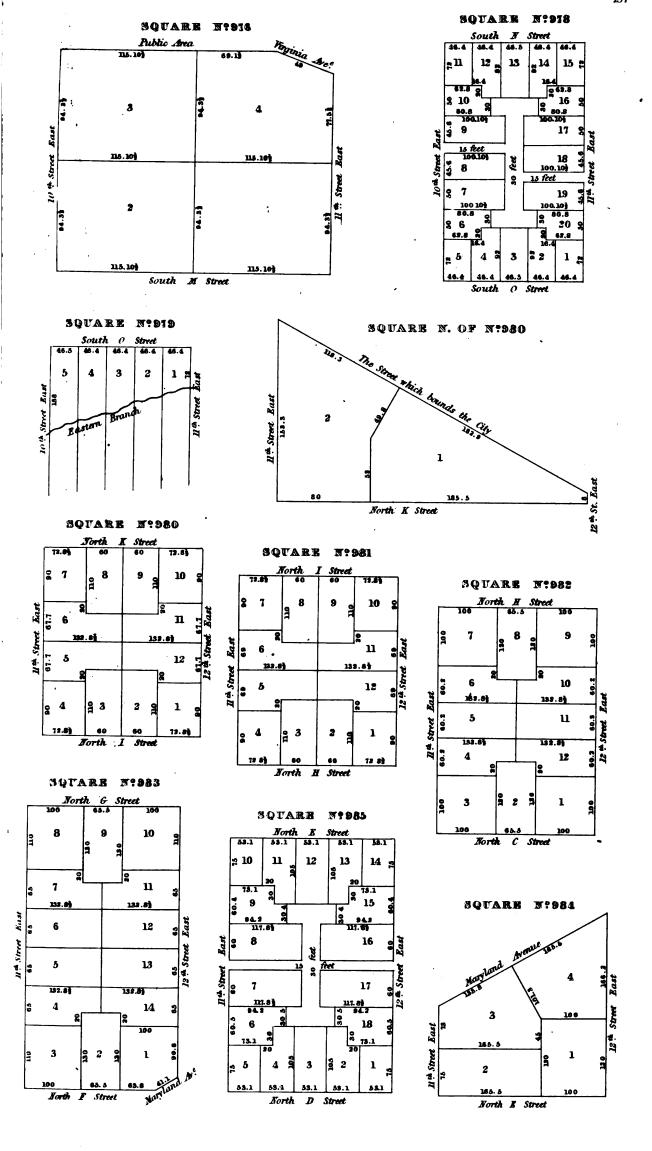
61.10

SQUARE Nº975

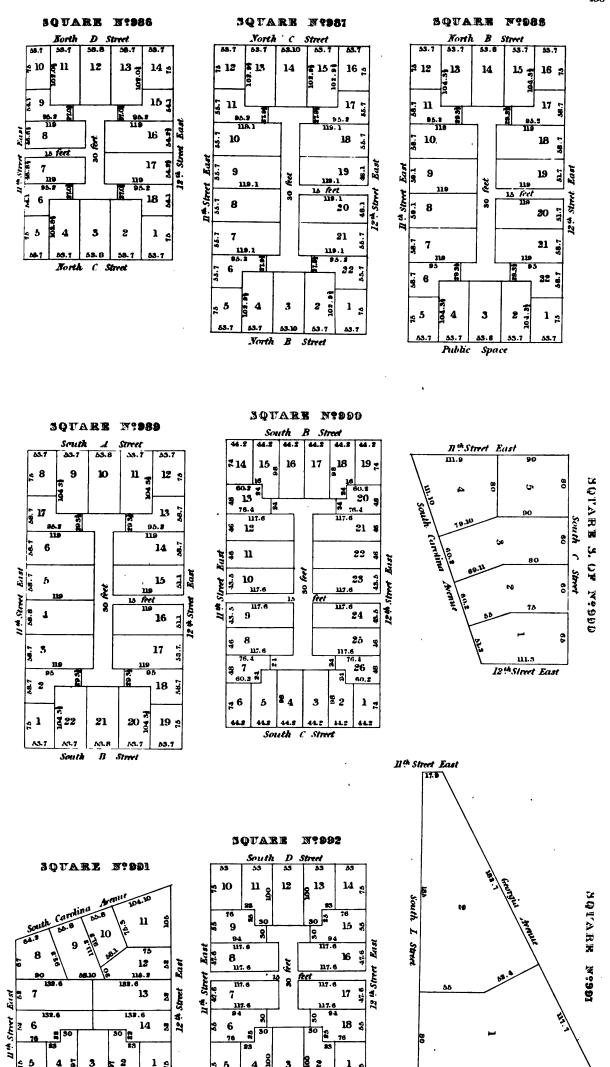
South



, ` , • • • . .







1 8

12 th Street East

2 g

25

South

E Street

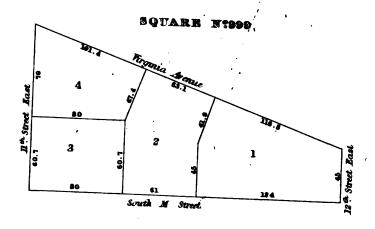
£ 5

3

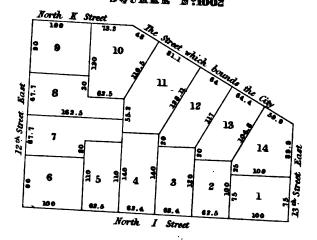
South D Street

2

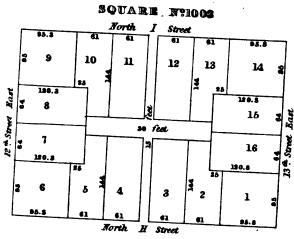
. .



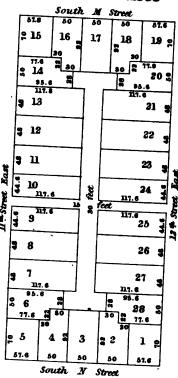




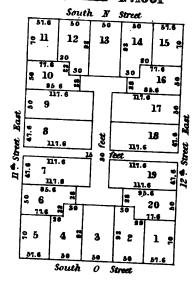
___ :

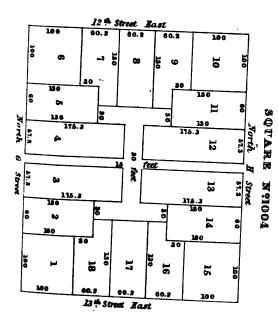


SQUARE N'1000

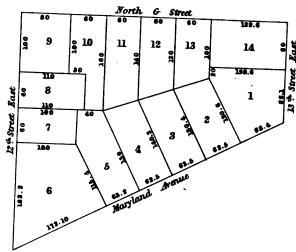


SQUARE Nº1001







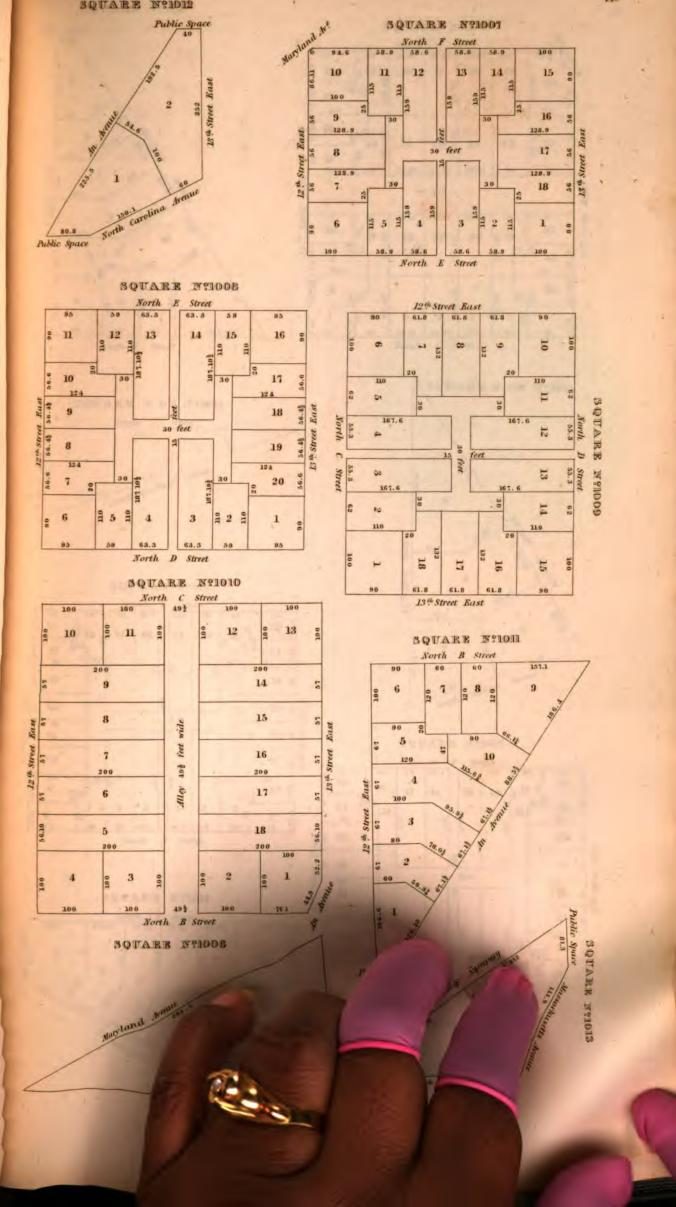





13th Street East

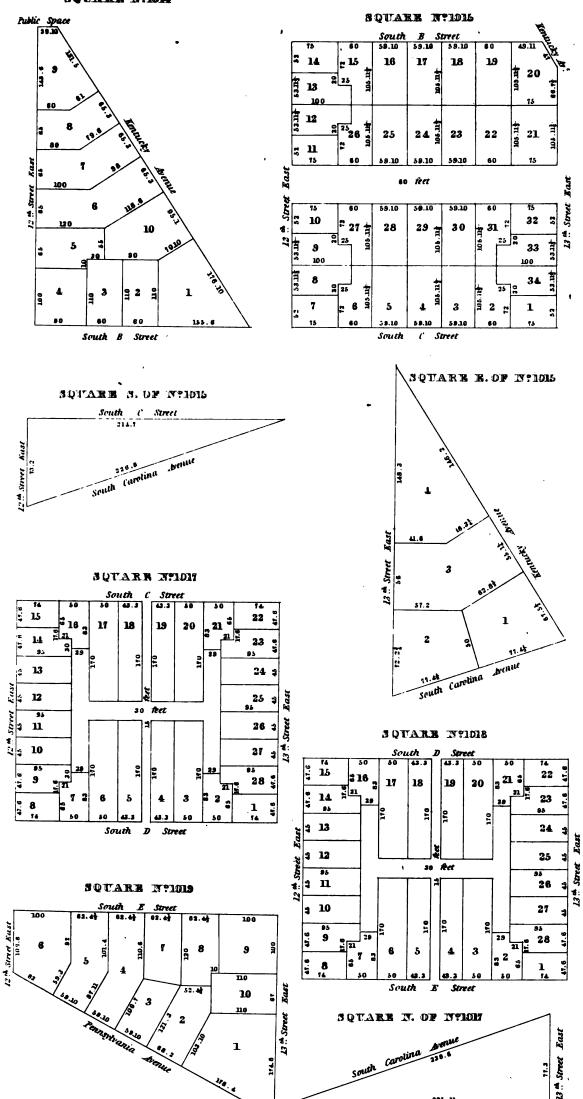
North F Street





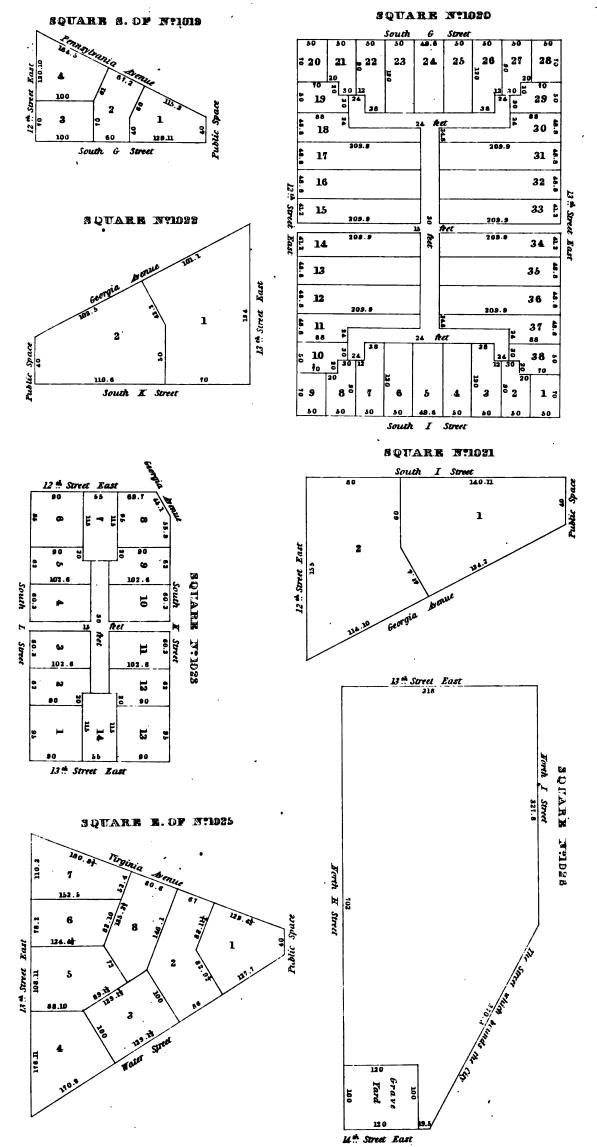


. • • • • .

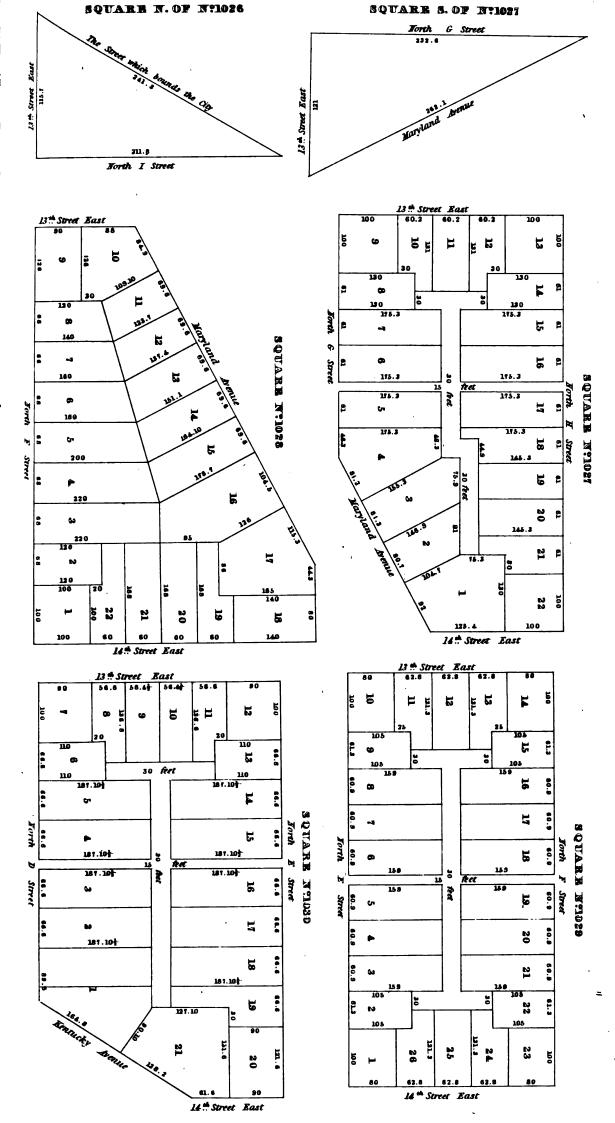


South C Street

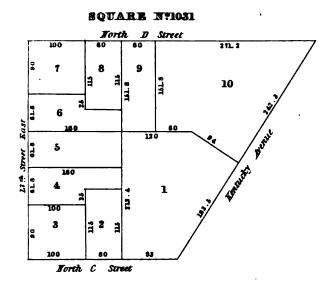


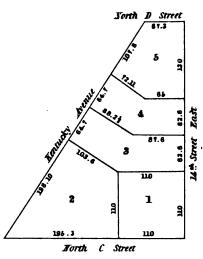


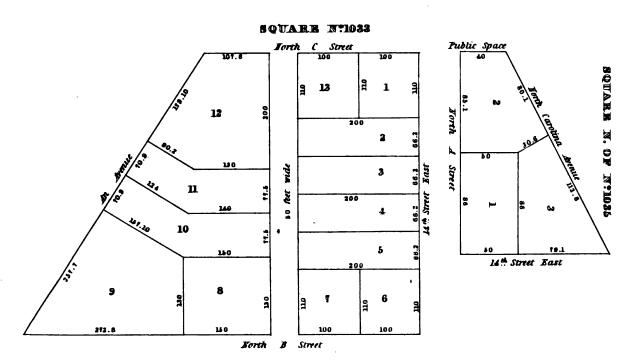


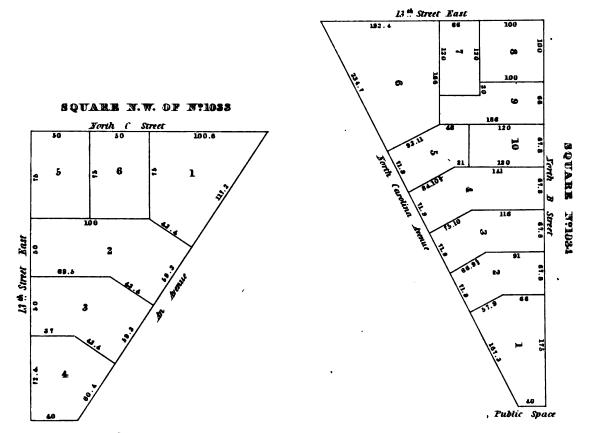




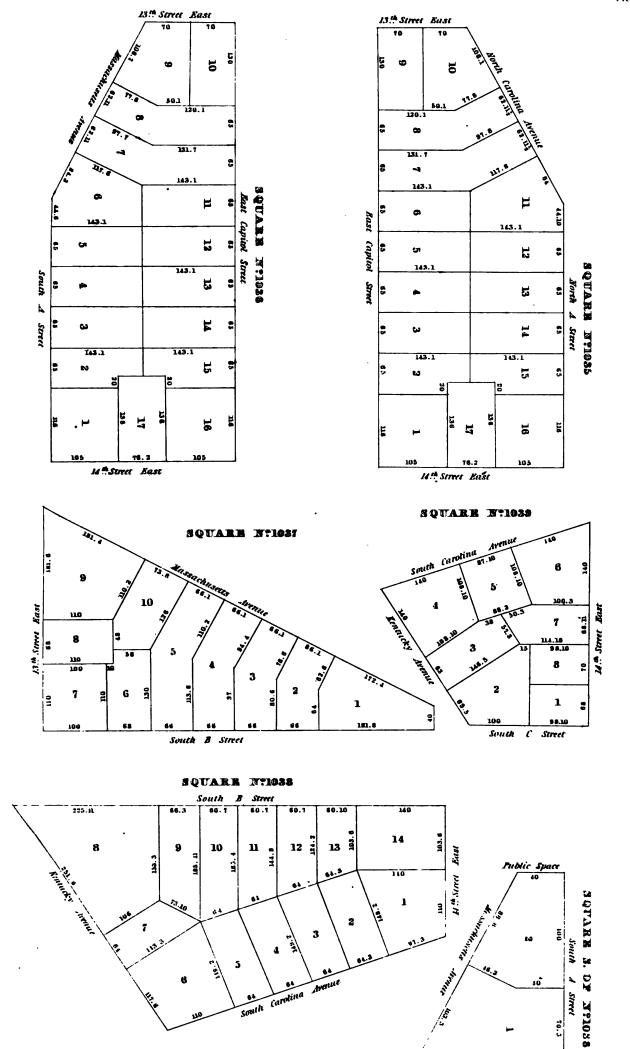






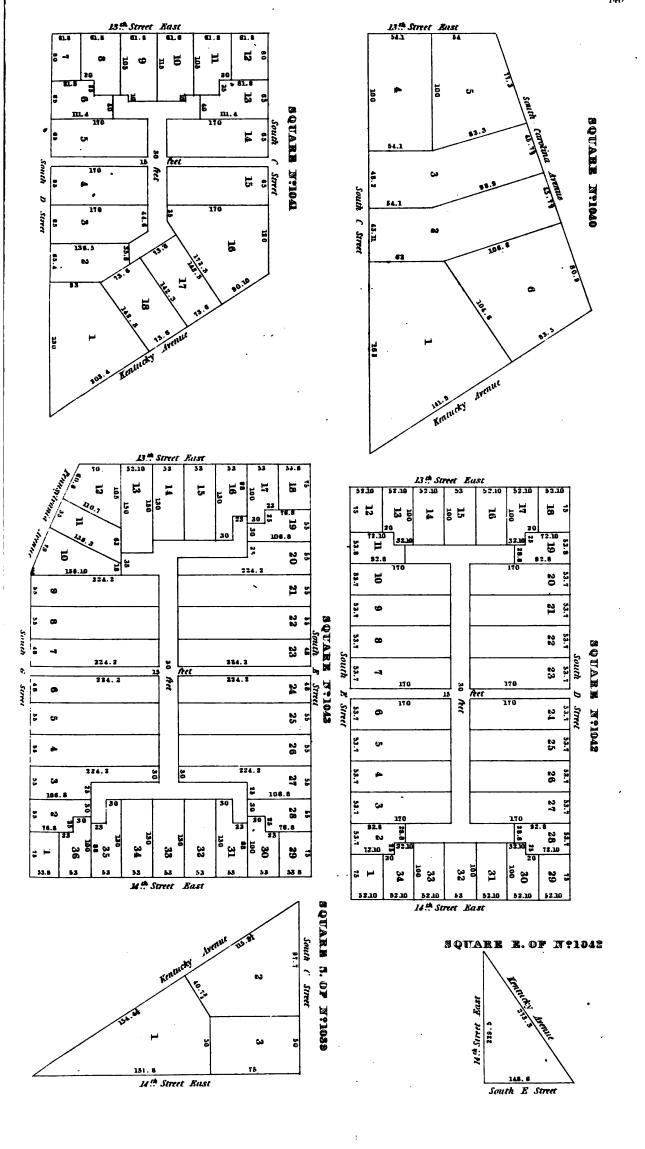


•				•			
	•						
	•						
	•						
			•				
					•		
				•			
•							
		. •					
				•			
				ē.			
						,	•
					•		
			,				
					,		
				•			
				•			
				•			
	,			•		· .	
	,			,			
				,			
				,			

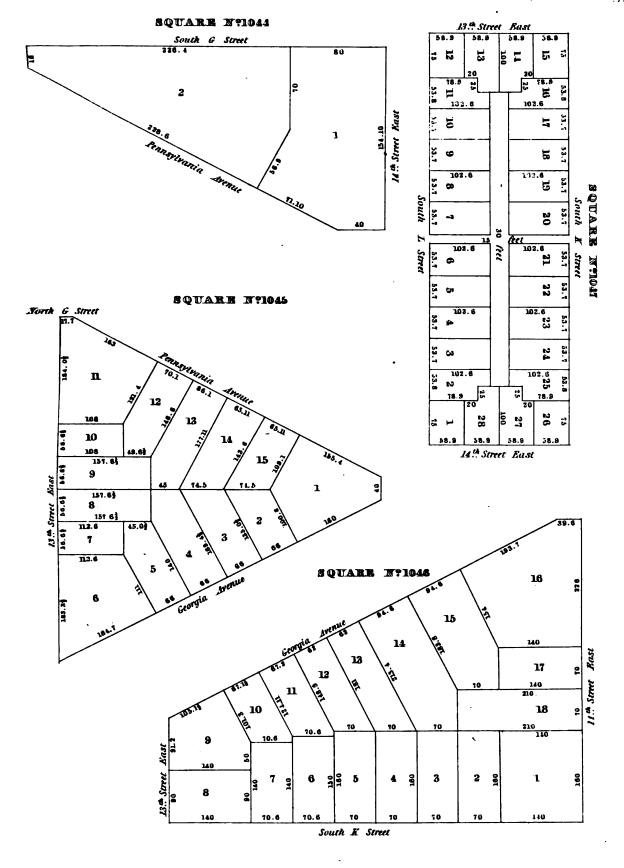


128.10
14.th Street East

							I
•			•				
:							
					•		
				•			
			•				
		,			٠		
						٠	
				•			
	•						1
							i I
			-				i
					-		
i	-	. ·					



	-			
		•		•
			-	
			•	
			•	
		,		
			-	
			. •	
•				



SQLARE Y?1048 South 28 g 28 3 129.11 128.11 30 🚡 11th Surer Fast *Ret* 26.7 1129.11 129.R 12 g 11 South Street

		•		
	•		•	
•				
		•		
				•
				٠
•				
•				
				•
•				
			-	
•				
			•	
			•	
				•

SQUARE Nº1049 North H Street 1 14 th Street SQUARE Nº1051 10 13 14 15 9 16 SQUARE N. OF N:1049 14. Street Bast 14 " Street Kust 17 3 86.3 18 30 Morth H Street 6 19 136.3 138 North F Street SQUARK Nº1068 Forth F SQUARE Nº1056 10 n 12 SQUARE Nº1054 13 14th Street Bast 63.3 14 10 12 13 9 5 North A Street 8 15 15. Savet Base 110 16 7 SQUARE Nº1053 Street 100 25 6 10 u North Street 12 East 120 SQUARE Nº1050 15th Street 13 152.5 East 120 14 M." Street East 120 1 100 1 ß 3 100 5

100


Worth D Street

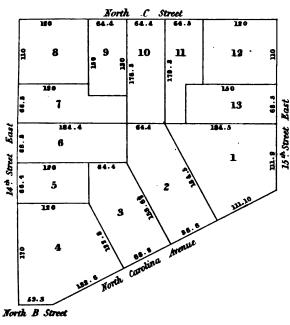
100

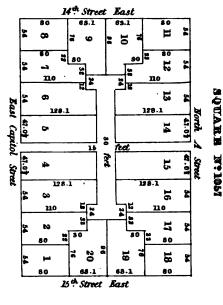
9

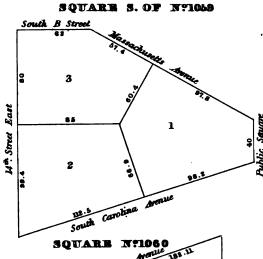
100

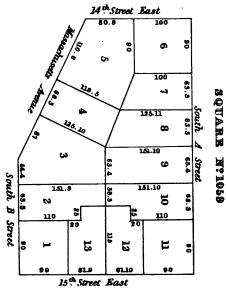
North

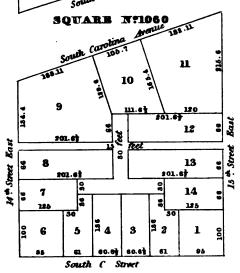


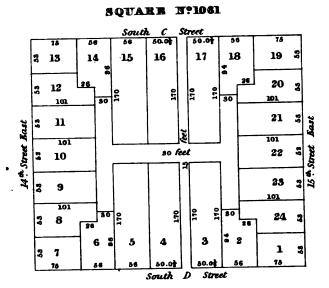


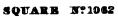


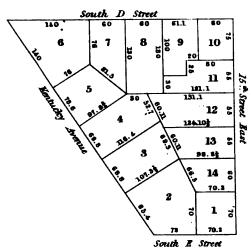


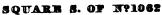


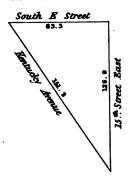




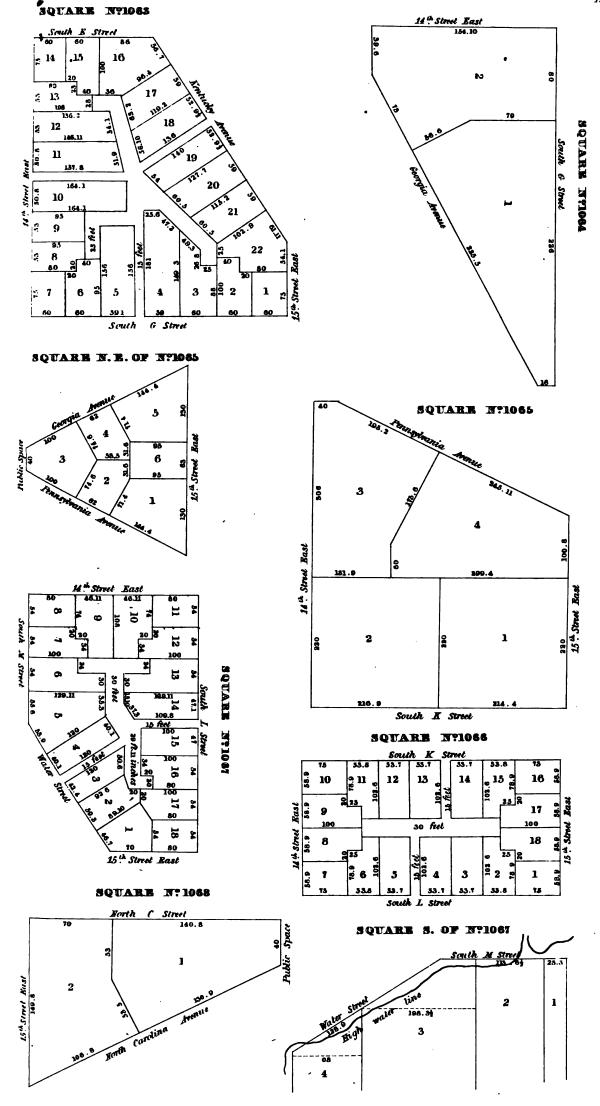




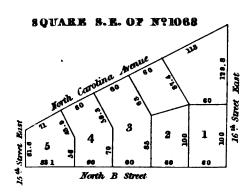




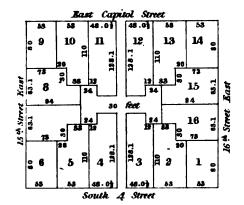
	•		
	-		
		- •	
•			
			•



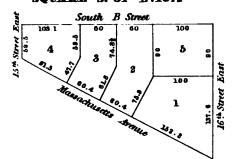
•	•
•	
	-
•	

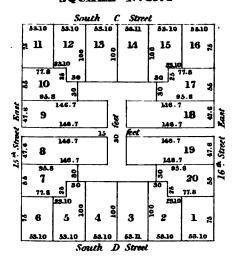


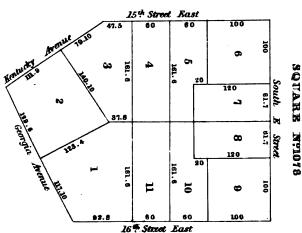
SQUARE NYIOTI



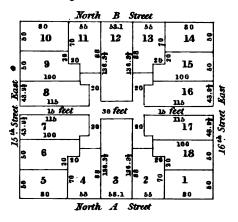
SQUARE S. OF Nº1072



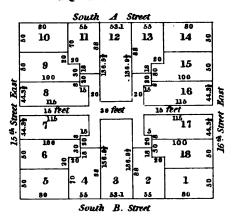


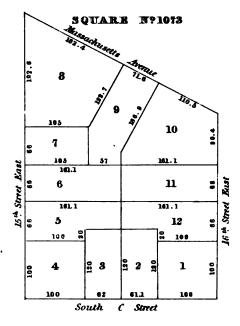


SQUARE Nº1069

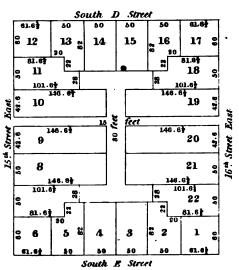



SQUARE Nº 1072

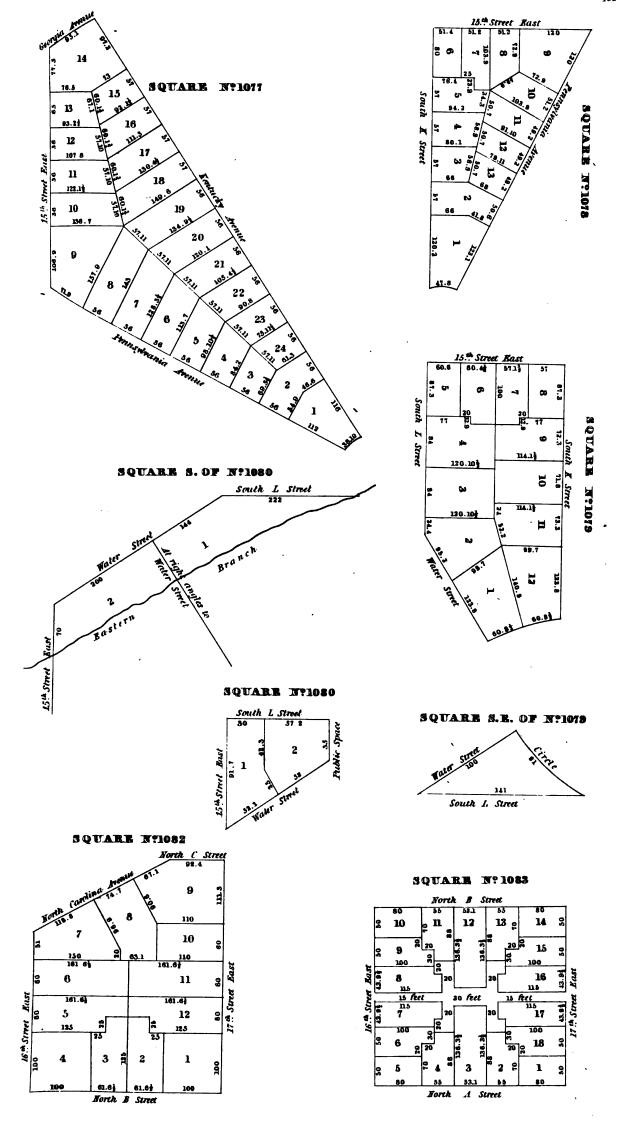




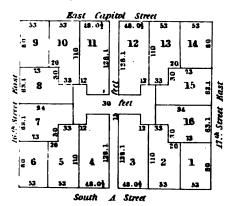
SQUARE Nº1075



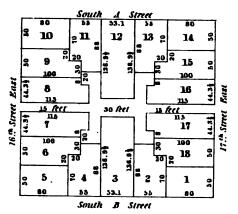




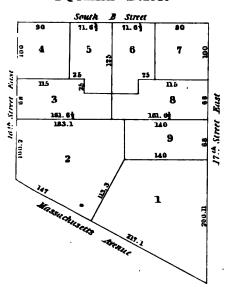


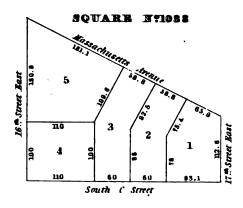


SQUARE Nº1086

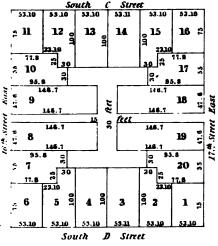


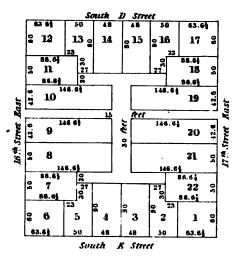
SQUARE Nº1087

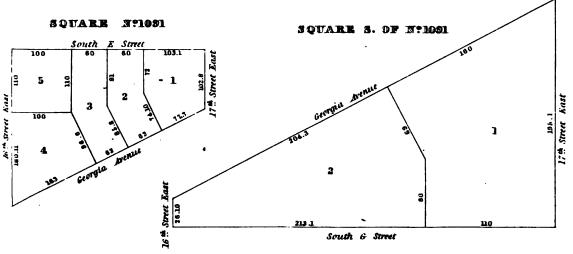




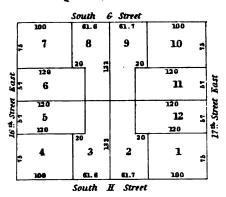
SQUARE Nº1089

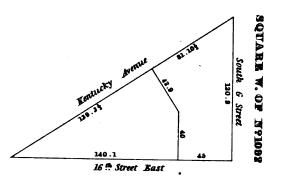




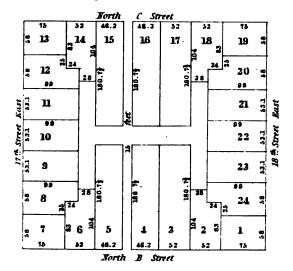


			·		·	-
		·				
•			•			
	-	nje				
				-		
·					-	
						•

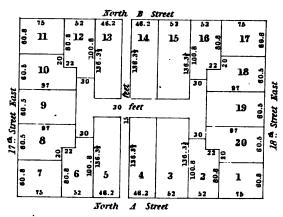




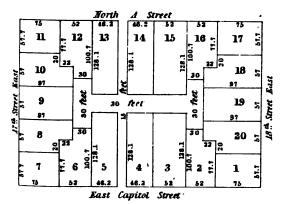
SQUARE Nº1093



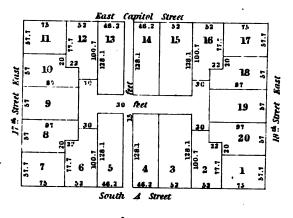
SQUARE Nº1094



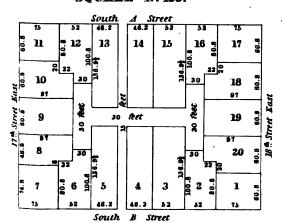
SQUARE Nº 1095

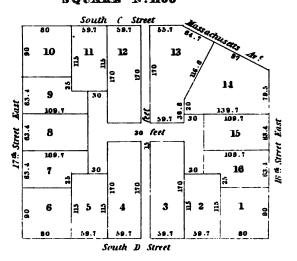


SQUARE Nº1096



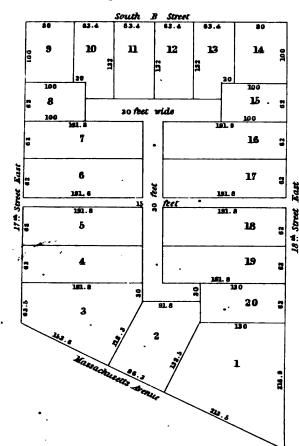
SQUARE Nº 1097



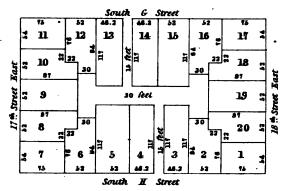


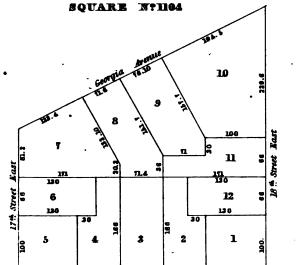
		•		
		•		
,				
		•		
	•			
		•		
		•		
	•			
			•	
•				
	•	. •		
	• •			
	•			
	•			
			•	
			·	

SQUARE MY1008

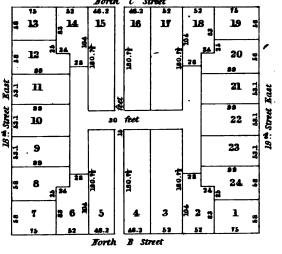


SQUARE Nº1105



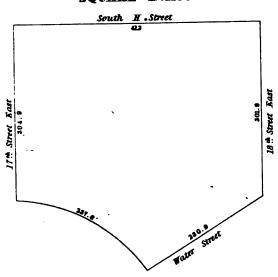


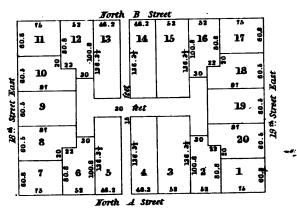
SQUARE M'nor





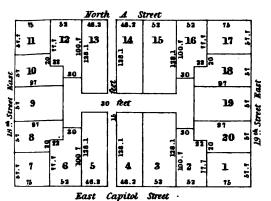
South & Street



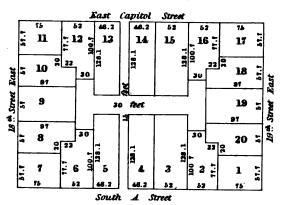




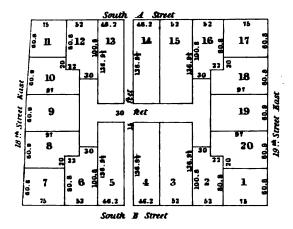
SQUARE M?1109

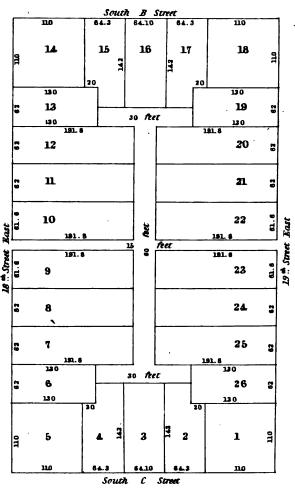


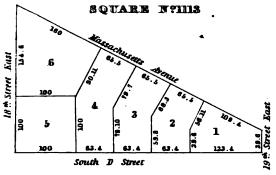
SQUARE Nº1110

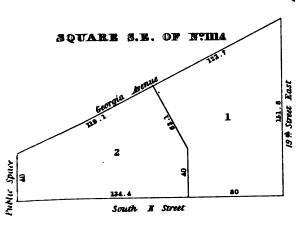


SQUARE NºIIII

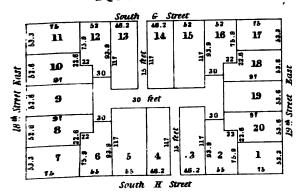




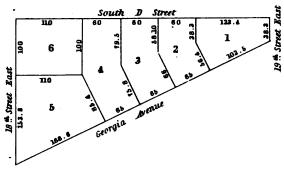




SQUARE Nº1116

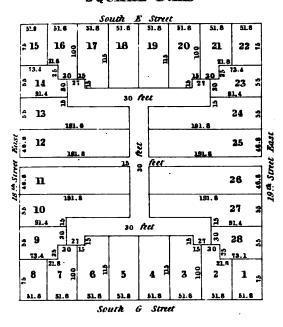


SQUARE N'IIIA

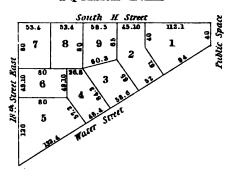


-					
			,		
				-	
· -	·				
				,	
					•
			•		
		•			

SQUARE NºIIIL



SQUARE NºIII



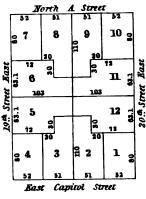
SQUARE Nº1118

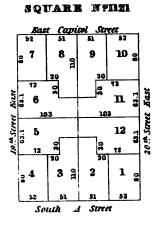
	N	orth l	Street			
- [52	51	51	57		
-	~ 9	10	_n	12	2. 2.	
	\$. 35 \$1		 		=	
		20	20 20	72	-	
	73 2 8	×		13		
	g 8				2	
		03	10	3	┦,	
19th Street Bast	_ _			14	30 60 60	Ì
~	2 7			14	8 8	4
2					- }	Š
S				٠.	3	ŝ
5 :	2 6			15	3 5	:
2	L		10		⊣,	•
	1	.03				
	2 5		<u></u>	16	3	
	72	20	20	73	_	
		20	20	4		
	4	3	£ 2	1	2	
	12	ì	ä	l	15.7	
	52	51	51	52		
		North .	B Streat	;		

SQUARE Nº1119

	North B Street								
	51.6	51. 6	51.6	b1. 6	П				
	<u>=</u> 8	9	10 2	n	5				
		20			_				
	71.6	<u>۾</u>		71.6 12	9070	ن			
3	2 7	_			2	3			
Š	10	3	30	3	-	4			
19th Street East	= 6			13	100 m	20.A Street Bast			
Ş	2				ă	8			
€:	o 18	3	и		0	8 :			
g			— <u> </u>	14 13.6	\$0.10	2			
	71.6	<u></u>	2 30	73.6	_				
		30	30						
	- 4	3	2 2	1	2				
		ĺ	1	1					
	51.6	51.6	51.6	51,	6_				
	North A Street								

SQUARE Nº1120

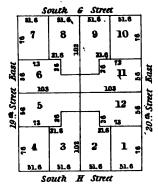




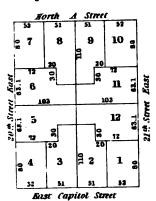
SQUARE N':1122

	So	ruth _	L Stree	t					
1	51.6	51,6	51.6	52.6	1				
	5.8	9	1 0	n s					
2	71.6 2 7 2 10:	30 21	20 20	2					
19. Street Base	F 6	•	103	13 5	20. Srret Base				
S = 67	10 5 72.6	02	103	14 2	20.05				
	۽ 4	3	2 2 2 2	1 :					
	51.8	52.6	51.6	51.6	J				
	South B Street								

SQUARE Y?1123

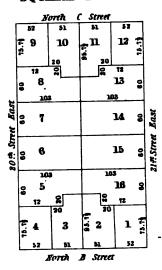


SQUARE Nº1127

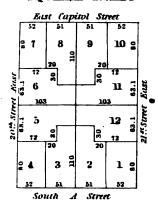


SQUARE NY1126

Sorth B Street										
	1	1.6	51.6	51.6	51.0					
	2	8	9 2	10	n	2				
	_		20 2	20 20		_				
ن	2	71.6	8	<u></u> 22	n.6 12	90.04				
3	3	7			14	2	132			
~	Ë	10	3	10	3	-	N			
ž	Ħ	6			13	\$0.n	2			
5	3	•			_	8	5			
8	50.10 50.11 50.10	10	3	10	3	_	21st Street Bast			
0	2	5		•	14	90.00	77			
• •	3	72.6	2	2	14	-	· •			
	\vdash	12.4	20	20	T					
	_	4	3 2	1	ľ	2	l			
	2	_	- 4	1		-				
		51.6	51.6	51.6	51.	6				
	North A Street									



•		•								
				•						
			•							
									•	
								•		
•										
						•				
					•					
		•								
		•								
		٠								
•							·			
					-					
			•							
	•									
				•						



SQUARE Nº1129

	Se	outh 1	1 Stree	t				
	51.6	51,6	52, 6	51.6]			
	28	9	2 10	n :				
		30	20		1			
	71.8	a	2	71.6	1			
ast	7 10:	3	103					
20. Street East	п. 6			13 5	21st Stree East			
g.	10:	3	703					
0	5	4		14				
-	71.6	20	20 20	71.6	1"			
	₂ 4	3	å 2	1 ,	4			
	51.6	51.6	51.6	51.6				
South B Street								

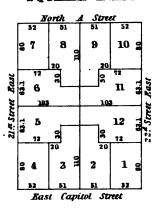
SQUARE Nº1132

	_		orth 51	(Str	ret 52	- t			
	15.1	9	10	z II	12	15.7			
	99	72 8 10	20 2	202	12 13 103	9			
21. Street East	3	7			80 80 224 Street Fact				
21.5° SITE	9	6			15	00			
		10	3	7	7				
	9	5 18	20	21	16 12	3			
	15.19	4	²⁰ 3	≠ 30 ± 2	1	16.13			
	L	57	ស	51	52				
	North B Street								

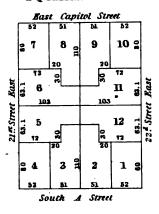
SQUARE MAII33

	X	orth 1	3 Stree	t					
	51.6	31.6	31.6	51.6					
	<u> </u>	9	2 10	n	18				
		20	20 2						
	g 11.6	20	2	11.6	9				
-	9 7			12	\$0.10	35			
ŝ	10:	<u> </u>	10	3	_	ga			
•	= 6			13	17.03	7			
21st Street Bust	30.n			10	3				
Š	102		103			22 Sine Basi			
3	3 3			14	60.10	2			
• 1	7L6	20	20	71.6	٠	~			
		20	20	1					
	4 ع	3	2 2	1	2	ĺ			
	15	1		i					
	51.6	51.6	51.6	51.	8_	l			
	Vorth A Street								


SQUARE Nº1134



SQUARE Nº1136







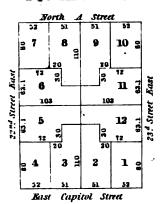
88 00	TYA	RR	Nº1137

	52 B	orth (Stree	£ 52	_
	15.18 60	10	11 ج	12	10.75
	13 g 8 103	20	20 08 -	73 13	90
et Ras	3 7			14	60 Kası
22.ª Street Rast	2 6			15	33. Street Kust
På ,	30 g 5	3	10 20	3 16 12	99 .
	<u>.</u> 4	3	£ 2	1	15.75
	52 2V	orch 1	B Street	t 52	

SQUARE Nº1138

	W	orth 1	Stree	t					
1	B1.6	51.6	51.6	51.6	1				
	<u>≈</u> 8.	9	ຼ 10	n :					
	71.6	20	20	71.6	4				
.	01.0	L		12 5	3				
ust	10:	8	20	3 "	35				
22.4 Street Rast	8 g			13 5	23. Stree East				
25 25	0.08 10 20.08		103	14 5	23.4. St				
٠,	11.6	20	20	71.6	7~				
	24	3	å 2	1:	2				
	51.6	51.6	51.6	n.6	_				
	North A Street								

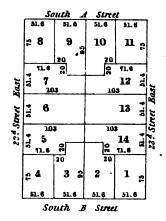
SQUARE Nº1139




SQUARE NILLO

	52	51	itol Sta	52	
90	7	8 8	9	10 2	
63.1	12 6	20	20	11 3	East
63.1 63.1	102 5	8	10:	12 5	23ª Sirect
	4	3 5	20 2	1 2	"
	52	51	51	52	

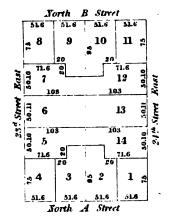
SQUARE S. OF N'IMO

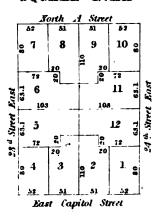


		•			
	•	•	,		
•					
•		•			
		• .			
	•				
			•		
	•				
			•		
			•		
			•		•
•					
•					
					•
				-	
		ø.			
	•				
•					
				•	
•				•	
•					
		•			
•					
_		:			
•					
·					
·					
					•
			•		



SQUARE Nº1142





2004-5

.

.

•

. elika salah salah salah salah salah salah salah salah salah salah salah salah salah salah salah salah salah sa

DATE DUE NOT TO BE TAKEN FROM L BRARY DEMCO 38-297 TOT TO BE TAKEN FROM LIBRARY U.S. Congress. House. Maps of the District of Columbia and plats of the squares and lots of the City of Washington DATE ISSUED TO 8140 3 pieces in pocket 7 1981 repair 8140 U.S. 3 pieces in pocket -> NOT TO BE TAKEN FROM LIBRARY



